Table of Contents

Agenda	4
General Managers Report	
SR 6 A General Manager Rpt.	7
SR 6 A GM Rpt Fin Mgr 1 Report May 22, 2014	9
SR 6 A GM Rpt Fin Mgr 2 Cash & Investments May 22, 2014.	12
SR 6 A GM Rpt Fin Mgr 3 Debt Schedule May 22, 2014	13
SR 6 A GM Rpt Administrative Services Officer May	14
SR 6 A GM Rpt Facilities and Resources with David Foote Reference	15
SR 6 A Attachment for Facilities and Resources Rpt Fiscalini Park	17
SR 6 A GM Rpt Fire Department Report	34
SR 6 A GM Rpt Fire Stats May 2014 Rpt	35
SR 6 A GM Rpt UM Water and Wastewater	36
Consideration to Approve Expenditures for Month of March 2014	
SR 7 A Expenditure Report for the Month of April 2014.xls	37
SR 7 A Expenditure Rpt Dept Codes	53
Consideration to Approve Minutes of Board of Directors Special Meetings, April 17, 2014, April 29, 2014, and Regular Meeting April 24, 2014	
SR 7 B Draft Minutes April 17, 2014 Spec Mtg Presentation by CDM Smith Consulting	54
SR 7 B Draft Minutes for April 29 2014 Spec Mtg IRWM	57
SR 7 B Minutes for April 24 2014 Reg Mtg	58
Consider Resolution 12-2014 Establishing CCSD Records Retention Schedules	
SR 7 C Consider Resolution Record Retention Schedules	64
SR 7 C 07 2011 Establishing CCSD Records Retetion Policy 2	66
SR 7 C Exhibit A	67
SR 7 C Attachment Record Retention Schedule FINAL	72
SR 7 C Resolution 12 2014 Record Retention Schedule	75
Discussion and Consideration of Resolution 15-2014 Requesting the CCSD 2014 Biennial Election be Consolidated with San Luis Obispo County for the November 4, 2014 Consolidated General Election	
SR 7 D Staff Report for Election Consolidation.	77
SR 7 D Reso 15 2014 for Election Consolidation	78
SR 7 D Attachment of Consolidated Election Documents From SLO Clerk Recorders Office	79

Consider Adoption of Resolution 18-2014 Authorizing the Filing of a Proposition 84 Grant Application to the State Department of Water Resources for an Emergency Water Supply Project	
SR 7 E Consider Approval of Reso 18- 2014 for Prop 84 Grant App and Representation	3
SR 7 E Resolution for Prop 84 Grant Application	
Authorize General Manager to Enter into an Agreement with Carollo Engineers to Complete a 10-Percent Design Report on Improvements to the Wastewater Treatment Plant	
SR 7 F CCSD Carollo ECA Project	2
SR 7 F ECA Summary for 7F	3
SR 7 F Attachment Agreement for Consultants Carollo 96	3
Discussion and Consideration of an Appropriation of an Additional \$500,000 from General Fund Reserves for Purchase by CDM Smith of Emergency Water Supply Equipment and Authorization to Execute a Design Build Agreement with CDM Constructors Inc	
SR 7 G Additioinal \$500000 for Pre Purchase of Emergency Water Supply Equipment	12
Continued Public Hearing Regarding Enhanced Water Conservation Measures, Restrictions on Use of Potable Water, and Maximum Water Use Allotments	
SR 8 A Continued Public Hearing Water Allotments	4
Discussion and Consideration to Confirm Itemized Report of Water and Wastewater Standby or Availability Charges as Provided in Government Code §61124(b) and Consideration to Adopt Resolution 17-2014 Confirming Water and Wastewater Standby or Availability Charges for Fiscal Year 2014/2015	
SR 8 B Discussion Consideration to Adopt Reso 17- 2014 Confirming W WW Standby Avail	6
SR 8 B Resolution 17-2014 Confirm W WW Standby Chrgs	20
Exhibit A to Reso 17-2014	22
Consideration and Preliminary Review of 2014 Water and Sewer Rate Increases, Review of Draft 2014 Water and Sewer Rate Increase Notice in Compliance with Proposition 218, and Review of 2009 Guidelines for Protests for Proposition 218 Hearing	
SR 9 A Prop 218 Increase Process) 2
SR 9 A Reso 14.2009 Guidelines for Submission & Tabulation of Protests re Water & Wastewater Rate	
Hearings	74
Nuisance For the Annual Fire Hazard Fuel Reduction Program	
SR 9 B Consider Adoption of Resolution 13 2014 Declare Public Nuisance FHFR)1
SR 9 B Resolution 13 2014 FHFR	
SR 9 B Exhibit A to Resolution 13-2014	
SR 9 B 2014 FHFR Program Schedule	
SR 9 B Public Notice to Customers	
	-

Continued Discussion and Consideration of Time Extension for Higuera Commons, LLC Intent to Serve Letter (formerly owned by Pacific Western Bank) (APNs: 024-191-013, 024-191-062, and 024-191-063)	
SR 9 C Intent to Serve Letter for Higuera Commons	7
SR 9 C Attachments from Randy Alonzo and Related Documents	9
Discussion and Direction Regarding Possible Suspension of All Outstanding Intent to Serve Letters	
SR 9 D Review of Outstanding Intent to Serve letters	З



CAMBRIA COMMUNITY SERVICES DISTRICT

REGULAR MEETING **Thursday, May 22, 2014 – 12:30 PM** VETERANS MEMORIAL BUILDING, 1000 MAIN ST., CAMBRIA, CA

AGENDA

This agenda is prepared and posted pursuant to Government Code Section 54954.2. By listing a topic on this agenda, the District's Board of Directors has expressed its intent to discuss and act on each item. In addition to any action identified in the summary description of each item, the action that may be taken by the Board of Directors shall include: a referral to staff with specific requests for information; continuance; specific direction to staff concerning the policy or mission of the item; discontinuance of consideration; authorization to enter into negotiations and execute agreements pertaining to the item; adoption or approval; and disapproval.

Copies of the staff reports or other documentation relating to each item of business referred to on the agenda are on file in the Office of the District Clerk, available for public inspection during District business hours. If requested, the agenda and supporting documents shall be made available in alternative formats to persons with a disability. The District Clerk will answer any questions regarding the agenda.

1. OPENING

- A. Call to Order
- B. Pledge of Allegiance
- **C.** Establishment of Quorum

2. SPECIAL REPORTS

A. Sheriff's Department Report

3. ACKNOWLEDGMENTS/PRESENTATIONS

4. AGENDA REVIEW: ADDITIONS/DELETIONS AND PULLED CONSENT ITEMS

5. PUBLIC COMMENT (LIMITED TO 30 MINUTES)

Members of the public may now address the Board on any item of interest within the jurisdiction of the Board but not on its agenda today. In compliance with the Brown Act, the Board cannot discuss or act on items not on the agenda. Each speaker has up to three minutes. Speaker slips (available at the entry) should be submitted to the District Clerk.

6. MANAGER'S AND BOARD REPORTS

- A. General Managers Report
- **B.** Ad Hoc Committee Reports

7. CONSENT AGENDA

All matters on the consent calendar are to be approved by one motion. If Directors wish to discuss a consent item other than simple clarifying questions, a request for removal may be made. Such items are pulled for separate discussion and action after the consent calendar as a whole is acted upon.

- A. Consideration to Approve Expenditures for Month of March 2014
- B. Consideration to Approve Minutes of Board of Directors Special Meetings,

April 17, 2014, April 29, 2014, and Regular Meeting April 24, 2014

- C. Consider Resolution 12-2014 Establishing CCSD Records Retention Schedules
- D. Discussion and Consideration of Resolution 15-2014 Requesting the CCSD 2014 Biennial Election be Consolidated with San Luis Obispo County for the November 4, 2014 Consolidated General Election
- E. Consider Adoption of Resolution 18-2014 Authorizing the Filing of a Proposition 84 Grant Application to the State Department of Water Resources for an Emergency Water Supply Project
- F. Authorize General Manager to Enter into an Agreement with Carollo Engineers to Complete a 10-Percent Design Report on Improvements to the Wastewater Treatment Plant
- **G.** Discussion and Consideration of an Appropriation of an Additional \$500,000 from General Fund Reserves for Purchase by CDM Smith of Emergency Water Supply Equipment and Authorization to Execute a Design Build Agreement with CDM Constructors Inc

8. HEARINGS AND APPEALS

- A. Continued Public Hearing Regarding Enhanced Water Conservation Measures, Restrictions on Use of Potable Water, and Maximum Water Use Allotments
- B. Discussion and Consideration to Confirm Itemized Report of Water and Wastewater Standby or Availability Charges as Provided in Government Code §61124(b) and Consideration to Adopt Resolution 17-2014 Confirming Water and Wastewater Standby or Availability Charges for Fiscal Year 2014/2015

9. **REGULAR BUSINESS**

- A. Consideration and Preliminary Review of 2014 Water and Sewer Rate Increases, Review of Draft 2014 Water and Sewer Rate Increase Notice in Compliance with Proposition 218, and Review of 2009 Guidelines for Protests for Proposition 218 Hearing
- **B.** Consider Adoption of Resolution 13-2014 Declaring a Public Nuisance For the Annual Fire Hazard Fuel Reduction Program
- **C.** Continued Discussion and Consideration of Time Extension for Higuera Commons, LLC Intent to Serve Letter (formerly owned by Pacific Western Bank) (APNs: 024-191-013, 024-191-062, and 024-191-063)
- **D.** Discussion and Direction Regarding Possible Suspension of All Outstanding Intent to Serve Letters

10. PUBLIC COMMENT (CONTINUED)

Members of the public who have not had the opportunity to speak on item 5 due to the limitation of time may now address the Board on any item of interest within the jurisdiction of the Board but not on its agenda today. In compliance with the Brown Act, the Board cannot discuss or act on items not on the agenda. Each speaker has up to three minutes. Speaker slips (available at the entry) should be submitted to the District Clerk.

11. FUTURE AGENDA ITEM(S)

CCSD Agenda Thursday, May 22, 2014 Page 3

Requests from Board members to receive feedback, direct staff to prepare information, and/or request a formal agenda report be prepared and the item placed on a future agenda. No formal action can be taken except to direct staff to place a matter of business on a future agenda by majority vote.

12. ADJOURN

CAMBRIA COMMUNITY SERVICES DISTRICT

TO:	Board of Directors		AGENDA NO. 6. A.
FROM:	Jerry Gruber, General Manager		
Meeting Dat	e: May 22, 2014	Subject:	MANAGER'S REPORT

Administration

Listed below is my General Manager's Report for May 22, 2014.

- Staff continues to work very closely with CDM Smith on Task Order 3 and preparation of Task Order 4, which is the Design and Build of the Emergency Water Supply Project.
- The SR1 well 1 is up and running. As of April 16, 2014 two non –potable water tanks in addition to associated piping are in place and ready for Cambrians to get free non-potable water as of. The revised and improved non-potable station will allow for Cambrians to fill their tanks much easier and faster compared to the current tank in place at the skate park. We anticipate the SR 3 well to be operational within the next few weeks. Staff is working closely on making electrical feed improvements to the site prior to powering up the well.
- Staff continues to make progress on the Iron and Manganese removal System, also known as the Filtronics Plant. One of the reservoir tanks will need additional repair and possible replacement due to the age of the unit. We still anticipate a startup date towards the end of June
- Staff continues to spend a great deal of time in preparation of the draft budget for fiscal year 2014-2015. Historically the draft budget has been brought to The CCSD Board of Directors for review and comment as part of the May Board Meeting. Due to the extra staff time required for the Emergency Water Supply Project and the Proposition 218 process and the transition with the District's new Finance Manager, staff is asking that the Board consider holding a special workshop to review, discuss and provide direction on the draft budget on June 12, 2014. Next year's fiscal year budget will include reductions in most line items for each Department and will also recommend the elimination of the Utility Manager position, combining the Administrative Services Officer Position with the District Clerk position, and eliminating the full time Conservation Officer. As a point of clarification, it is also proposed that an Administrative Technician 1 be hired to support the combined Administrative Services Officer /District Clerk position. With regards to the elimination of the full time Conservation Officer, the billing Clerk will spend one entire day each week on conservation related matters, and the Water Department has taken over field inspections. The Administrative staff has and will continue to play an active role in the community's conversation efforts. The elimination of the Utility Manager Postion will be addressed by changes within the Water and Wastewater Department. The Current Chief Plant Operators for both the Water and Wastewater Departments will be reclassified as Water and Wastewater Supervisors with expanded roles, duties and responsibilities that will address any shortfalls with the elimination of the Utilities Manager postion such as Capital Improvement projects. The General Manager, along with the Administrative staff will continue to work closely with and support both Water and Wastewater Departments. The primary goal for fiscal year 2014/2015 budget is fiscal sustainability, reducing cost and organizational efficiency and effectiveness.
- I anticipate bringing to the Board a Reserve Fund Balance Policy in August for your consideration. The District is extremely fortunate to have Tracy Fuller on Board as our Interim Finance Manager. Tracy brings a great deal of municipal experience to the District and will be instrumental in assisting the District with the budget process, proposition 218 process and the reserve fund policy.
- Staff continues to work closely with Alex Handlers of Bartle Wells of the Water and Wastewater Rate Study and the Proposition 218 process. The study and associated accelerated time lines are a direct result of the immediate need to fund the Emergency Water Supply Project.

- I have forwarded the Board of Directors a copy of the Fiscalini Ranch Preserve Monterey Pine Forest Analysis Maintenance and Monitoring Program. I think it would be a great idea to conduct a combined workshop the CCSD Board of Directors, Park Recreation and Open Space Commissioners and the Friends of the Fiscalini Ranch Preserve Board of Directors to discuss the Maintenance and Monitoring Plan and how we can all work collectively together.
- During the May 6, 2014 Parks, Recreation and Open Space Commissioners Meeting David Foote from Firma presented the Fiscalini Ranch Community Park Phase 1 Design Development Document. I have sent a copy of the document to each Board Member for your review. The cost to complete the Phase 1 plan was \$ 182,768.10 plus a 10% contingency. A discussion ensued regarding the current fiscal constraints of the District and it was determined By PROS that the matter be tabled unto the July Meeting. This would give the CCSD Board of Directors the opportunity to review the document and pass the fiscal year 2014-2015 budget. One of the three goals that the CCSD Board of Directors adopted for Calendar year 2014 was to move forward and implementation of the plan. This goal was adopted prior to allocation of funds to the Emergency Water Supply Project. As mentioned and recommended earlier, this item could also be discussed as part of the combined workshop between the CCSD Board of Directors, PROS and FFRP Board of Directors.

BOARD OF DIRECTORS' MEETING - MAY 22, 2014 ADDENDUM TO GENERAL MANAGER'S REPORT FINANCE MANAGER'S REPORT

BUDGET

- The Fiscal Year 2013/2014 Budget has been posted to the CCSD website.
- The Fiscal Year 2013/2014 Mid-Year Budget has been posted to the CCSD website.
- The Second Quarter Revenue and Expenditure report for the six months ended December 31, 2013 has been posted to the CCSD website.
- Development of the Proposed Fiscal Year 2014/2015 Budget continues.

WATER AND WASTEWATER REVENUE

Revenue from Water Sales (not including Surcharges) for the period March-April 2014 was \$201,521; the projection was \$242,071. Revenue from Water Sales Surcharges for the period March-April 2014 was \$70,707; the projection was \$34,791. Total Water Revenues are \$272,228 and \$276,862 was budgeted.

The revenue from Wastewater Sales (not including surcharges) for the period of March-April, 2014 was \$290,158. The amount budgeted was \$307,936. Wastewater does not receive Surcharge Revenue.

Total Waste Water Revenues	\$ 307,936	\$ 290,158	\$	17,778	-6%
Waste Water Sales	\$ 307,936	\$ 290,158	\$	17,778	-6%
Total Water Revenues	\$ 276,862	\$ 272,228	\$	4,634	-2%
Water Sales Surcharges*	\$ 34,791	\$ 70,707	\$	(35,916)	103%
Water Sales	\$ 242,071	\$ 201,521	\$	40,550	-17%
	BUDGET ROJECTION	ACTUAL RECEIPTS	DIF	FERENCE	PERCENTAGE VARIANCE

Revenue for the Two-Month Period Comprised of March & April 2014

Revenue for the Ten-Month Period Comprised of July 2013 through April 2014

Total Waste Water Revenues	\$ 1,620,128	\$ 1,603,200	\$	16,928	-1%
Waste Water Sales	\$ 1,620,128	\$ 1,603,200	\$	16,928	-1%
Total Water Revenues	\$ 1,447,387	\$ 1,437,005	\$	10,382	-1%
Water Sales Surcharges*	\$ 34,791	\$ 70,707	\$	(35,916)	103%
Water Sales	\$ 1,412,596	\$ 1,366,298	\$	46,298	-3%
	PROJECTION	RECEIPTS	DI	FFERENCE	VARIANCE
	BUDGET	ACTUAL			PERCENTAGE

* Water Sales Surcharges are being imposed in response to a declared Level 3 Water Shortage Emergency

EXPENDITURES OVER \$100,000 DURING APRIL 2014

There was one disbursement in excess of \$100,000 during April 2014:

• \$275,984 to Citizens Business Bank for a scheduled loan payment

This is the last large payment being made on this loan, which was originally taken out to refinance the District's 1995 Bonds; the Schedule of Loan Repayments on this debt calls for the District to make an interest-only payment of \$1,442.25 on November 1, 2014, and the final principal & interest payment of \$65,542.25 on May 1, 2015. Please see the attached Schedule of Long-Term Infrastructure-Related Debt for a more complete overview of the District's existing loans.

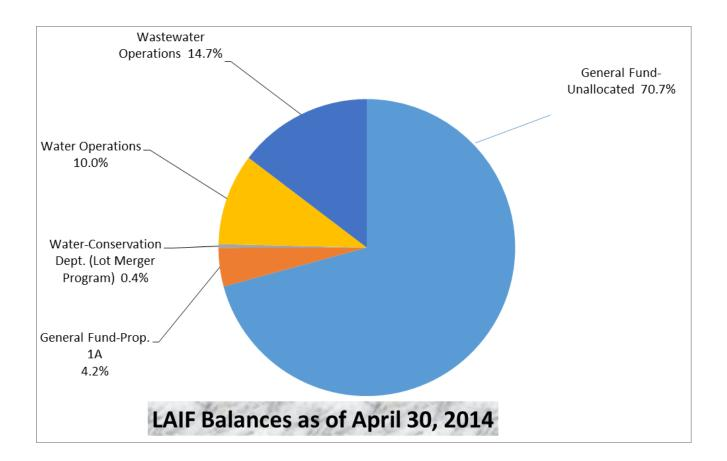
LAIF BALANCE

The balance in the Local Agency Investment Fund (LAIF) as of April 30, 2014 was \$3,801,318. The attached Schedule of Cash and Investments Balances indicates how the balance compares to the prior month's balance as well as for the same month in each of the prior 4 years. Too much emphasis should not be placed on one month's activity; rather the information should be looked at on a trend basis.

The LAIF Balance is made up as follows (restrictions, if applicable, are noted):

FUND	AN	MOUNT
General	\$2	2,690,535
General (Proposition 1A)	\$	159,286
Water (Conservation DeptLot Merger Program)	\$	15,417
Water (Operations)	\$	378,738
Wastewater (Operations)	\$	557,342

With the exception of the restricted funds to offset a potential future Proposition 1A take-away, final reserve amounts are determined after all other fiscal year activity is recorded, reconciled and audited, although the balances are monitored during the fiscal year to ensure that funds set-aside for specific programs, such as the Lot Merger Program, are not overspent. The above amounts have been updated based on the audit for the fiscal year ended June 30, 2013 with the exception of the Resource Conservation Department's balance (for the Lot Merger Program), which has been updated as of March 31, 2014. The amounts have also been updated for the interest revenue received through April 30, 2014.



INTERNAL LOANS

As of April 30, 2014, the CCSD Board of Directors has approved several internal loans from the General Fund to the Water Fund and to the Wastewater Fund.

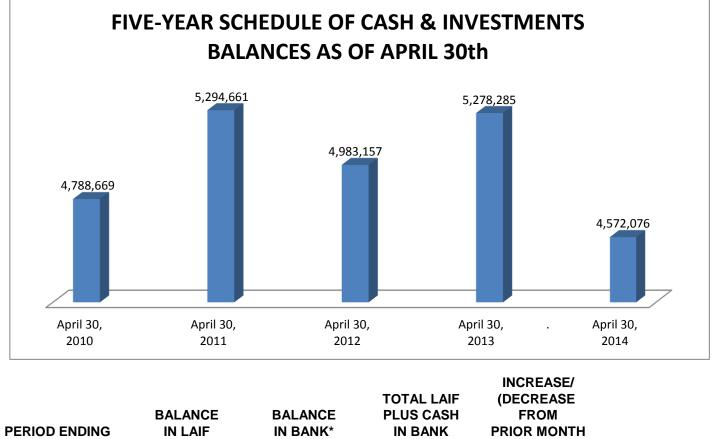
BORROWING FUND	LOAN AMOUNT <u>AUTHORIZED</u>	COSTS <u>TO DATE</u>	AMOUNT OF LOAN OUTSTANDING <u>TO DATE</u>	FURPOSE
Water	\$ 166,000	\$ 166,000	\$ 157,726	ACE Matching
Water	\$ 500,000	\$ XXXXX	\$ -0-	Emergency Water Supply
Water	\$ 919,685	\$ XXXXX	\$ -0-	Emergency Water Supply

EXTERNAL LOANS

As of April 30, 2014, the CCSD external debt is as shown per the following attachment, including interest rates and prepayment penalty provisions. It should be noted that while the \$275,984 loan payment made to Citizens Business Bank as noted above did not fully pay off the balance of the debt, the final remaining payments are only 24% of prior fiscal year payments.

BOARD OF DIRECTORS' MEETING - MAY 22, 2014 ADDENDUM TO GENERAL MANAGER'S REPORT FINANCE MANAGER'S REPORT ATTACHMENT SCHEDULE OF CASH & INVESTMENTS BALANCE

PERIOD ENDING April 30, 2010	BALANCE IN LAIF 4,631,918	BALANCE IN BANK* 156,751	TOTAL LAIF PLUS CASH IN BANK 4,788,669	INCREASE/ (DECREASE) FROM PRIOR YEAR N/A	INCREASE/ (DECREASE) FROM BASE PERIOD OF MARCH 31, 2010 N/A
April 30, 2011	4,834,191	460,470	5,294,661	505,992	505,992
April 30, 2012	4,426,519	556,638	4,983,157	(311,504)	194,488
April 30, 2013	4,640,883	637,402	5,278,285	295,128	489,616
April 30, 2014	3,801,318	770,758	4,572,076	(706,209)	(216,593)



PERIOD ENDING	IN LAIF	IN BANK*	IN BANK	PRIOR MONTH
March 31, 2014	3,798,983	662,531	4,461,514	N/A
April 30, 2014	3,801,318	770,758	4,572,076	110,562

*BALANCE includes amount on deposit in Main Checking Account net of deposits in transit and outstanding checks plus Cash in Overflow/Money Market Account.

NOTE: All amounts are based on CCSD records.

BOARD OF DIRECTORS' MEETING - MAY 22, 2014 ADDENDUM TO GENERAL MANAGER'S REPORT FINANCE MANAGER'S REPORT ATTACHMENT SCHEDULE OF LONG-TERM INFRASTRUCTURE-RELATED DEBT

DESCRIPTION>	Bank Note (Funds 2006 Refund of 1995 Bonds)-65% Water	Bank Note (Funds 2006 Refund of 1995 Bonds)-35% Sewer	Bank Note (Funds 2006 Refund of 1999 Bonds)	State Revolving Fund Loan
DEBT HOLDER>	Citizens Bank	Citizens Bank	City National Bank	SWRCB
ORIGINAL PRINCIPAL>	1,233,375.00	664,125.00	2,245,000.00	2,592,324.38
INTEREST RATE>	4.50%	4.50%	4.55%	3.00%
FUND>	Water	Wastewater	Wastewater	Wastewater
DEPARTMENT>	Water	Wastewater	Wastewater	Wastewater
FINAL PAYMENT DATE>	5/1/2015	5/1/2015	9/23/2023	5/28/2016
PRINCIPAL BALANCE @ 5/1/14>	41,665	22,435	1,303,000	492,210
PROJECTED PRINCIPAL PAYMENT(S) FFY 2013/2014>	174,525	93,975	100,000	159,290
PROJECTED INTEREST PAYMENT(S) FFY 2013/2014>	9,729	5,238	61,561	14,766
PROJECTED BALANCE @ 6/30/14**>	41,665	22,435	1,303,000	332,920
PROJECTED PRINCIPAL PAYMENT(S) FFY 2014/2015>	41,665	22,435	109,000	164,069
PROJECTED INTEREST PAYMENT(S) FFY 2014/2015>	1,875	1,010	56,807	9,987
PROJECTED BALANCE @ 6/30/15**>	0	0	1,194,000	168,851
PROJECTED PRINCIPAL PAYMENT(S) FFY 2015/2016>	0	0	109,000	168,851
PROJECTED INTEREST PAYMENT(S) FFY 2015/2016>	0	0	51,847	5,066
PROJECTED BALANCE @ 6/30/16**>	0	0	1,085,000	0
PROJECTED PRINCIPAL PAYMENT(S) FFY 2016/2017>	0	0	114,000	0
PROJECTED INTEREST PAYMENT(S) FFY 2016/2017>	0	0	46,773	0
PROJECTED BALANCE @ 6/30/17**>	0	0	971,000	0
PROJECTED INTEREST PAYMENTS FFY 13/14-16/17>	11,603	6,248	216,988	29,819
AVERAGE ANNUAL TOTAL (P+I) PAYMENT(S)*>	184,254	99,213	162,247	174,010
PREPAYMENT PENALTY>	Yes-1%	Yes-1%	Yes-Not allowed until 10/1/13, 3% from 10/1/13-4/1/16, 2% from 10/1/16-4/1/20, none after 10/1/20	No

*Average is based on years with a balance outstanding for the entire year. Payoff years are excluded if final amount is less than normal.

**Presumes all scheduled payments are timely made.

BOARD OF DIRECTORS' MEETING MAY 22, 2014 ADDENDUM TO GENERAL MANAGER'S REPORT ADMINISTRATIVE SERVICES OFFICER REPORT

- Staff has sent the Notice to the Commercial Customers in relation to Exhibit A to Resolution 10-2014.
- We are continuing to process Permanent Resident forms as we receive them.
- The following number of accounts received surcharge penalties:
 - § Residential Accounts 388
 - Ø 80 are vacation rental accounts
 - § Commercial Accounts 42
- At the time of the writing of this report the following numbers represent the total number of requests for an increase in water allotments:
 - § 2293 permanent resident forms were received and processed
 - § 85 medical waivers
 - § 21 exception approvals
 - § 20 exception denials
- Staff is currently working on the address update in preparation for the Proposition 218 process. The timing for this is good because we have just received the most up-to-date Data from the County which includes owners and addresses. This information is received annually for the assessment processes.
- We have implemented the Novus (agenda software) pilot program. Staff is working on training to learn the system as well as creating a schedule to get the remaining staff and directors trained on this software system. Due to the number of board meetings we anticipate that the schedule for training may be a little delayed. We hope to have a full schedule by the end of May.
- I attended a presentation by National Meter on Tuesday, May 13. They have developed a new system for meters and meter reading. This system is an interactive system which provides customers with access to their utility accounts. It involves replacing the meter dials and the transmitters. Our transmitters have a life expectancy of 10 years and were installed in 2005. We are working on developing a replacement plan to hopefully move to this new technology. The cost is not clearly identified at this time. There are some true advantages to this new technology. One of the most important tools this system offers is a conservation component. The technology provides daily reads, leak notification and consumption. These reports are tools we can utilize to minimize water loss with minimal staff time.

Submitted by: Monique Madrid Administrative Services Officer

BOARD OF DIRECTORS' MEETING – May 22, 2014 ADDENDUM TO GENERAL MANAGER'S REPORT FACILITIES AND RESOURCES MANAGER'S REPORT

- Fiscalini Ranch:
 - § Pamphlets:
 - Staff continues to restock Trail Map pamphlets on a weekly basis
 Invasive Plants:
 - **§** Invasive Plants:
 - Staff has been working closely with Friends of the Fiscalini Ranch Volunteers on invasive plant control.
 - § Benches:
 - Staff has been assisting FFRP volunteers in their repairs to benches on the Ranch.
 - § Forest Assessment:
 - James P. Allen (Registered Consulting Arborist) has finished his draft assessment of the Fiscalini Ranch Preserve's Forest.
 - § Eucalyptus Project:
 - Staff cleaned and cleared the ¼ mile Eucalyptus project located along the Santa Rosa Trail (West part of Ranch). All invasive plants were weed wacked and eucalyptus sprouts were pulled out.
 - § Mowing on east part of Ranch:
 - Staff mowed the entire east part of Ranch/ Rodeo Grounds
- Amgen Tour of California:
 - **§** Staff has been working with County Staff, Amgen representatives and local volunteers
 - Staff has met on multiple times at Vet's Hall, as this is where all the festivities will be happening.
 - Staff has also been working with local Fire Department and Sheriff's Department on staging of an emergency helicopter on CCSD property.
 - Permission has been granted for parking to occur at Rodeo Grounds road. Parking will be for one day only (day of race), parking will be for volunteers and workers and not used for public parking. The parking will happen on areas that have historically been used for parking (Pinedorado Parking).
- Community Park:
 - S David Foote presented his final report on the cost of implementing phase 1 of the Community Park at the PROS meeting. A copy of the Phase 1 Design Development Documents are attached for the Board of Director's reference.
- Rodeo Grounds Rd:
 - **§** Staff cut back all branches encroaching on the road and filled in holes and smoothed out the road
- o Parks:
 - **§** Dog Park: The grounds to the park were mowed

- **§** Steelhead Park: Entire park was mowed and cleared of fallen trees
- § Pocket Park on Center St: Park was cleaned and weed wacked
- § Pocket Park on Moonstone Beach: Park was cleaned and weed wacked
- § Skate Park:
 - Entire park was weed wacked and cleaned up
 - After the no potable water tank was removed, staff dropped a truck load of decomposed granite and filled in all the washed out areas in the parking lot

o Trails:

- § Santa Rosa Trail: Staff cleared back and mowed trail
- **§** Windsor Trail/Shamel Park: Staff cleared back and mowed trail
- § Forest Loop trail was cleared of two fallen trees
- § Staff has been smoothing out the Huntington Trail
- Vet's Hall:
 - § 42 events were held at Veterans Memorial Building since last Board Meeting. Among those events were: Chamber of Commerce Car Show, San Luis Obispo Sheriff Tip a Cop and the Amgen Tour of California.
 - **§** Painting:
 - Don Brennan Painting was hired to paint all of the Fascia and rain gutters along both sides and behind Vet's hall. Work was completed in one day.
 - § Lights:
 - Parking lot lights were repaired
 - § Trash Base:
 - Dechance Construction was hired to frame and pour a concrete pad for trash and recycle containers. Work was completed in two days.
 - § Grounds:
 - Staff has been working on cleaning and mowing the grounds
 - **§** Sewer Maintenance:
 - A sewer line located in the parking lot backed up. Staff assisted a local plumber in cleaning out the line and then flushing it out.
- Equipment:
 - § In preparation for weed abatement staff has been working on servicing all outdoor equipment. Chainsaws, weed eaters, mowers and tractors were serviced.
- o Budget:
 - § Staff has been working on next year's budget

Submitted by: Carlos Mendoza Facilities and Resources Supervisor/ Fiscalini Ranch Preserve Manager



April 7, 2014

Carlos Mendoza Fiscalini Ranch Preserve Manager Cambria Community Services District **Sent via email**

RE: Fiscalini Ranch Community Park Phase 1 Design Development Documents

Dear Carlos,

Please find attached in digital format the Phase 1 documents including the County's Determination of Substantial Conformity for the change in dog park location. The scope services for the Design Development work was to identify the appropriate level of grading and drainage infrastructure needed for phased park implementation, and to relocate the dog park closer to the parking area. The documents include:

- Phase 1 Design Development Site Plan
- Grading and Drainage Plan with import to achieve minimum 1% slopes
- Grading and Drainage Plan with balanced earthwork on-site (no import)
- Phase 1 cost estimate (includes all park earthwork)
- Preliminary Drainage Calculation Report

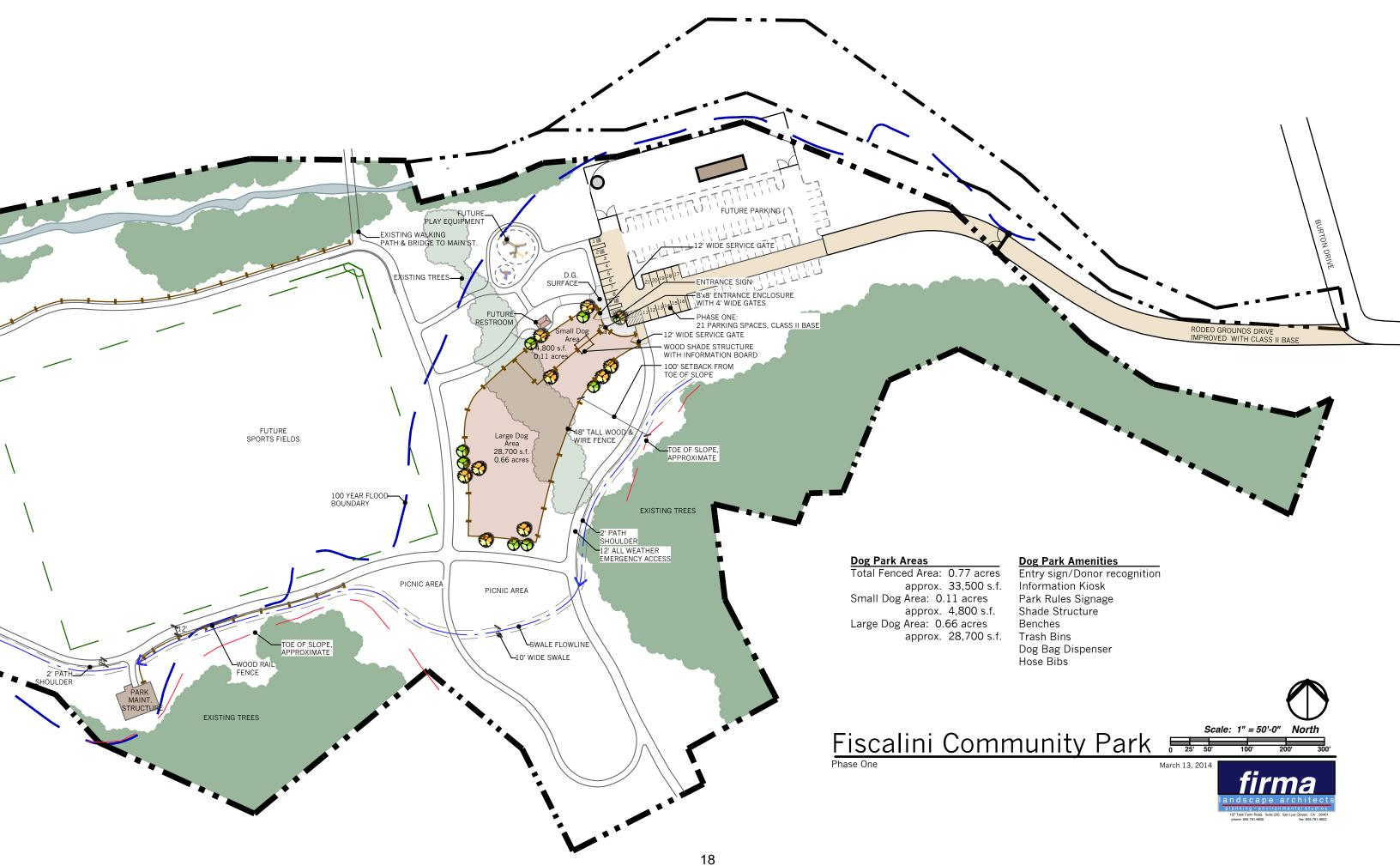
As indicated above the cost estimate includes all park grading and drainage infrastructure. We have had ongoing discussion within our design team as well as with PROS on the comparative merits of the import fill solution vs. the balance on site solution. We think given the magnitude of cost for the import solution that the next stage of design (construction documents for grading and building permits) should take a closer look at the options. A key part of the next stage is to obtain a topographic survey of the park. With this information the grading can be refined more accurately.

As always it has been a pleasure to work with the Cambria Community Services District on this great Ranch Preserve and Park!

Sincerely,

David Foote ASLA

Firma Consultants Incorporated David W. Foote ASLA 187 Tank Farm Road Suite 230 San Luis Obispo, CA 93401 (805)781-9800 • fax (805)781-9803



landscape architecture environmental studies planning ecological restoration

Opinion of Probable Cost DESIGN DEVELOPMENT PHASE

Phase 1

PROJECT: Fiscalini Ranch Community Park

DATE: February 20, 2013

site work:	QUANTITY	UNIT		UNIT COST		TOTAL COST
SITE PREPARATION:						
Tree removal	14	EA	х	\$850.00	=	\$11,900.00
Bulk excavation*	9,550	CY	х	\$3.22	=	\$30,751.00
Import labor**	2,900	CY	х	\$13.75	=	\$39,875.00
Mobilization/ OH/ Erosion control	1	LS	х	\$10,000.00	=	\$10,000.00
STORM DRAIN:						
Storm Drain Inlet Minor	1	EA	х	\$1,700.00	=	\$1,700.00
Storm Drain - 12" or less	150	LF	х	\$25.00	=	\$3,750.00
PAVING/SURFACING:						
Access Road	20,000	SF	х	\$0.77	=	\$15,400.00
Parking DG / CL 2 base	370	CY	х	\$27.33	=	\$10,112.10
Decomposed Granite paths	1,200	SF	х	\$1.50	=	\$1,800.00
DOG PARK Improvments						
Fence, structures, surface etc per PROS / Roche estimate	1	LS	х	\$32,480.00	=	\$32,480.00
TOTAL SITE WORK:						\$157,768.10
TOTAL SITE WORK:						\$157,768.10
AE Topo, Design and permits	1		х	25,000		\$25,000.00

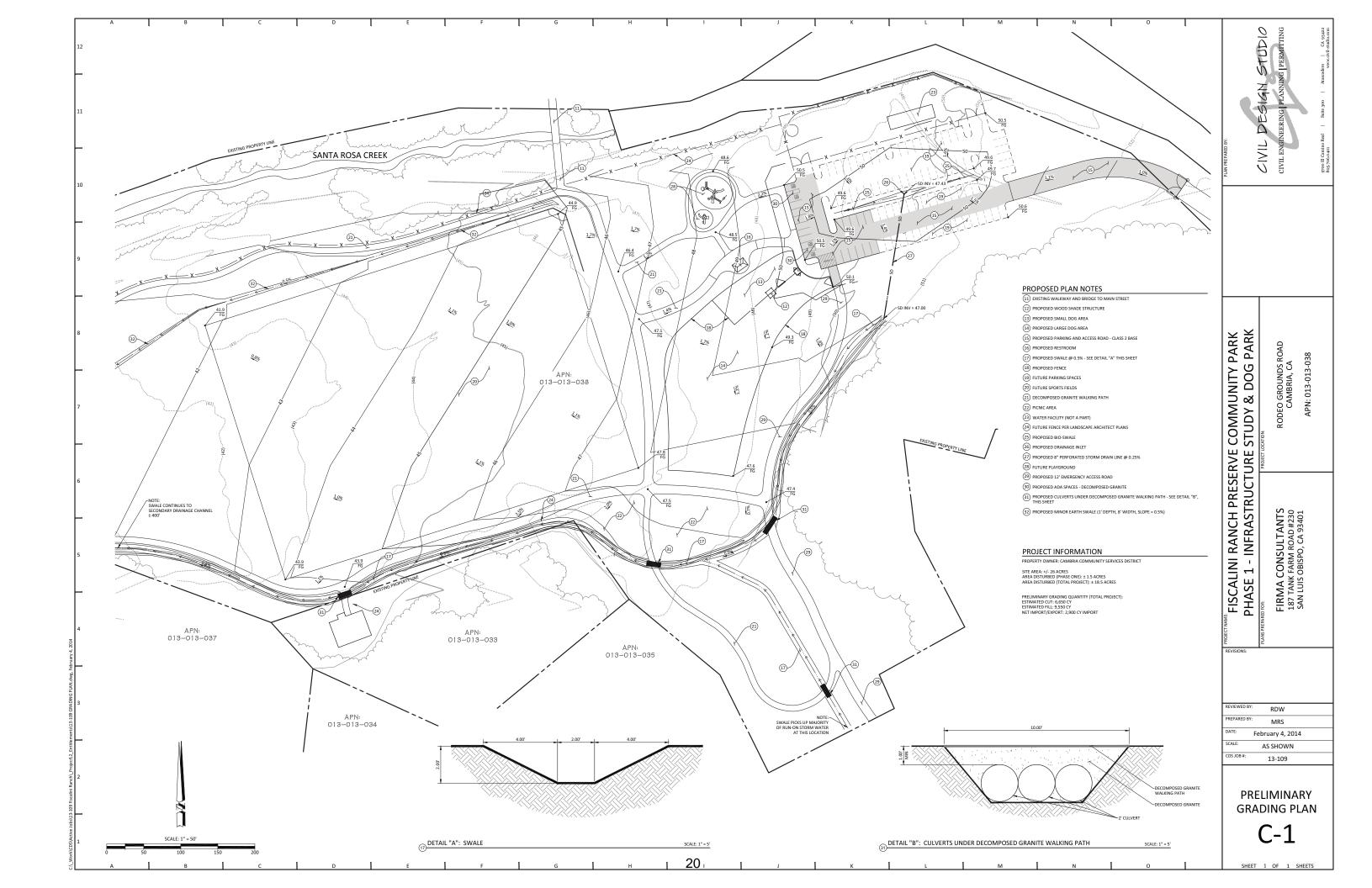
TOTAL***

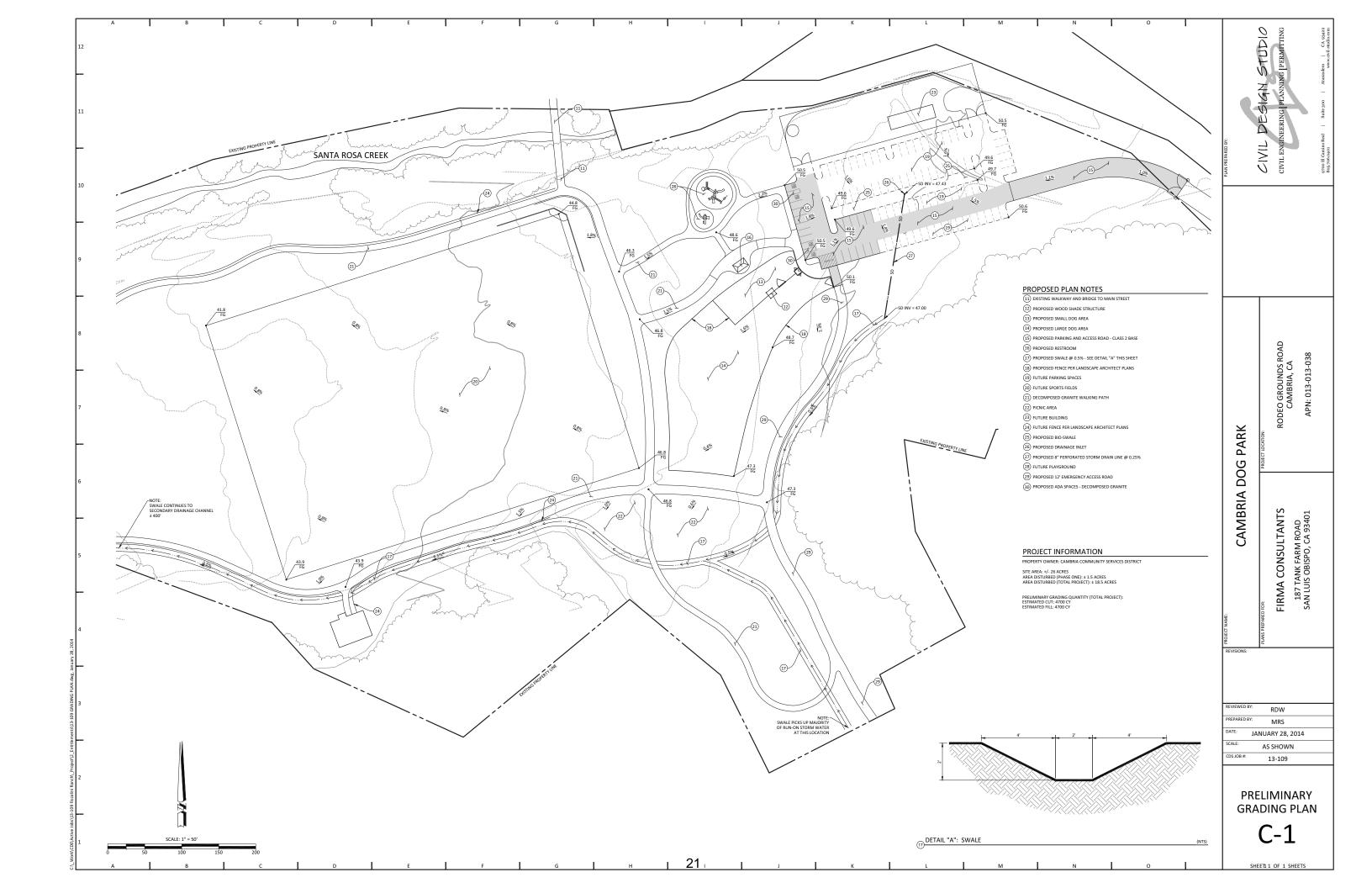
\$182,768.10

* Assumes all earthwork for ballfield/swale. Other phase 1 options merit exploration.

** If CCSD elects to not import to get 1% gradients, deduct this amount. Assumes no cost for material.

*** No contingency shown, normal practice is add a 10% contingency





Preliminary Drainage Calculation Report

Prepared By:

Monte Soto, PE 9700 El Camino Real, Suite 300 Atascadero, CA 93422 805.706.0401

FISCALINI RANCH

APN: 013-131-038 Cambria, CA

Attn: David Foote

FIRMA 187 Tank Farm Road #230 San Luis Obispo, CA 93401

Subject: Fiscalini Ranch Park Project

Re: Drainage Calculation Report

Dear David:

Please find enclosed the Drainage Calculation Report for the above referenced project.

The study calculations were prepared using the most conservative approach: the USGS stream stats website.

Please contact me for any clarifications or supporting information you need with reference to this report.

Regards,



Monte Soto, PE

Contents

troduction3
Site Location
Existing Conditions4
Proposed Project4
ımmary6
Peak Flow Analysis
Earthen Swale Analysis
Report Conclusion7
pporting Documentation8
Tributary Area
USGS StreamStats Site Report

Introduction

Site Location

The proposed project site is located in the community of Cambria, County of San Luis Obispo. The site is South of Main Street in Cambria. Historically, the site was used for the old Cambria Rodeo Grounds.

The subject parcel is owned by the Cambria Community Services District (CCSD). The parcel is +/-26 acres.



Figure 1: Site Location - SLO County Permit View

Drainage Calculation Report

Existing Conditions

The majority of the existing site is open space. The only improvements are a relatively small parking lot (Class 2 Base) and an old abandoned cattle corral. The majority of the site is composed of rangeland (native grasses) with the remainder composed of pine forest. The rangeland portion of the site is relatively flat (approximately 1%).

The site contains two outlets for storm water. The first is Santa Rosa Creek, which generally follows the North border of the property and flows towards the West. The second storm water outlet is an existing secondary drainage channel, which runs parallel to Santa Rosa Creek, and spills into Santa Rosa Creek where Santa Rosa Creek crosses Highway 1.

Approximately 1/3 of existing site storm water sheet flows from the project site into Santa Rosa Creek and approximately 2/3 of existing site storm water is collected by the secondary drainage channel. In addition to site runoff, the site receives water from a residential area to the South.



Figure 2: Aerial View - SLO County Permit View

Proposed Project

The proposed project consists of the following features broken into at least two phases. Phase 1 construction will include:

- Parking area Covered in class 2 base
- Picnic area
- Dog park
- Restroom

Drainage Calculation Report

The future portion of this project may be one or more phases. For simplicity, we will call it Phase 2. This phase includes the following features:

- Additional Parking area Covered in class 2 base
- Sports fields
- Playground

Post-construction impervious area will remain effectively the same as pre-construction impervious area. The only new fully impervious area to be added is the restroom. This project will utilize a main swale to direct sheet flow from the offsite tributary area (residential and pine forest) towards the existing secondary drainage channel. In addition, the parking lot will contain a bio-swale, which will collect drainage from the parking area, provide an opportunity for infiltration, and then convey excess drainage into the main swale via an 8" perforated pipe. The outlet for the bio-swale will be set approximately 4" above grade, which will allow some ponding in the bio-swale and enhance infiltration for small storms.

Summary

Peak Flow Analysis

The USGS California StreamStats Website was utilized to estimate the peak flow for the tributary area. This method is extremely conservative. It includes an area south of highway 1 that does not actually drain to the site because Highway 1 intercepts this drainage, however, the USGS website does not account for this fact. **Figure 3** shows the area tributary to the project site.

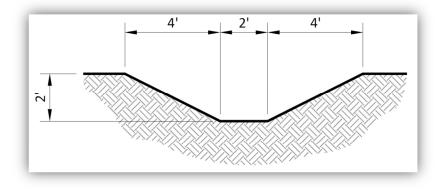


Figure 3: Tributary Area - USGS StreamStats

The full summary of peak flow from the USGS website can be found at the end of this report. However, the 50yr storm is estimated at 50.4 CFS.

Earthen Swale Analysis

The earthen swale dimensions for this project have been chosen to create a drainage feature that will convey the projected flows. A diagram of the earthen swale is shown below:



To analyze the flow capacity of this earthen swale, Mannings equation will be utilized with the values from the table below:

Mannings Equation Input	Value					
	0.025 (Chow, V. T. (1959), Open Channel					
Manning's n	Hydraulics, McGraw-Hill) clean, straight					
	channel, no rifts or deep pools					
Cross sectional Area, (sq. ft.)	12					
Wetted Perimeter (ft.)	10.9					
Hydraulic Radius (area/perimeter)	1.1					
(ft.)	±.1					
Slope (ft/ft)	0.005					

When the values from the table above are input into Mannings Equation, the corresponding velocity is 4.5 ft/sec.

Therfore, the capacity of the earth swale is (velocity x area) = **53.8 cfs**

Report Conclusion

The swale, as designed, is capable of conveying the 50 year storm as predicted by USGS (conservative).

Supporting Documentation

Tributary Area

The tributary area for has been determined from the USGS StreamStats Website. The resulting tributary area has been estimated at 0.1 square miles. In addition, a Google Earth image and surface has been imported into Autodesk Civil 3d for drainage analysis.

USGS StreamStats Site Report

Date: Tue Dec 31 2013 10:41:53 Mountain Standard Time Site Location: California NAD27 Latitude: 35.5608 (35 33 39) NAD27 Longitude: -121.0844 (-121 05 04) NAD83 Latitude: 35.5608 (35 33 39) NAD83 Longitude: -121.0854 (-121 05 08) Drainage Area: 0.1 mi2 Percent Urban: 79.0 % Percent Impervious: 20.1 %

Peak-Flow Basin Characteristics								
100% Central Coast Region (0.1 mi2)								
Parameter	Value	Regression Equation Valid Range						
Parameter		Min	Max					
Drainage Area (square miles)	0.1 (below min value 0.17)	0.17	4156					
Mean Annual Precipitation (inches)	22	8	52					
Altitude Index (thousand feet)	0.19	0.1	2.4					

Warning: Some parameters are outside the suggested range. Estimates will be extrapolations with unknown errors.

Peak-Flow Streamflow Statistics										
Statistic Flow (1		Standard Error (percent)	Equivalent years of record	90-Percent Prediction Interval						
	Flow (ft ³ /s)			Minimum	Maximum					
PK2	11.7									
PK5	22.4									
PK10	30.8									
PK25	42.3									
PK50	50.4									
PK100	60.3									
PK500	82.6									



SAN LUIS OBISPO COUNTY DEPARTMENT OF PLANNING AND BUILDING

April 4, 2014

David Foote Firma 187 Tank Farm Road Suite 230 San Luis Obispo, CA 93401

SUBJECT: Substantial Conformity for DRC2010-00026 (CCSD - Fiscalini Ranch)

The land use permit and the environmental determination approved for the above-referenced project have been reviewed and the county has determined that the proposed changes are in substantial conformity:

- × Satisfies all conditions of approval
- Conforms to environmental determination

Other:

Description of proposed changes:

Relocation and expansion of the dog park (closer to the parking area) – see attached site plan

Drainage system adjustment - from a piped drain system to an overland swale system

Approved changes attached.

Mney

Nancy Orton, Division Manager Department of Planning & Building

976 OSOS STREET, ROOM 300

SAN LUIS OBISPO

SPO • CALIFORNIA 93408

• (805) 781-5600



February 20, 2014

Kerry Brown Department of Planning and Building County of San Luis Obispo Sent via email

RE: Request for Determination of Substantial Conformity for the Fiscalini Community Park Phase 1 Improvements

Dear Kerry,

As discussed at our meeting today, this letter is to request a determination of substantial conformity for the Phase 1 improvements to Fiscalini Ranch Preserve Community Park. The Phase 1 plan is attached along with the approved Master Plan blow up of the affected area, for reference.

There are two proposed changes to the Master Plan shown on the Phase 1 Plan:

• The dog park is shifted closer to the parking area. The required 100 foot buffer setback from the toe of the wooded slope has been accommodated. The informal open picnic areas would be on either side of the dog park. The path system is essentially the same.

• The Master Plan piped storm drain system has been changed to an overland swale system. The off-site watershed is captured by a grassy swale at the toe of the wooded slope and flows to meet the existing secondary channel that enters Santa Rosa creek at Highway 1. The swale along the north side of the ballfields will capture the park runoff and convey water similarly to the creek. The approved concept of these long bioswales to filter runoff water is accommodated well.

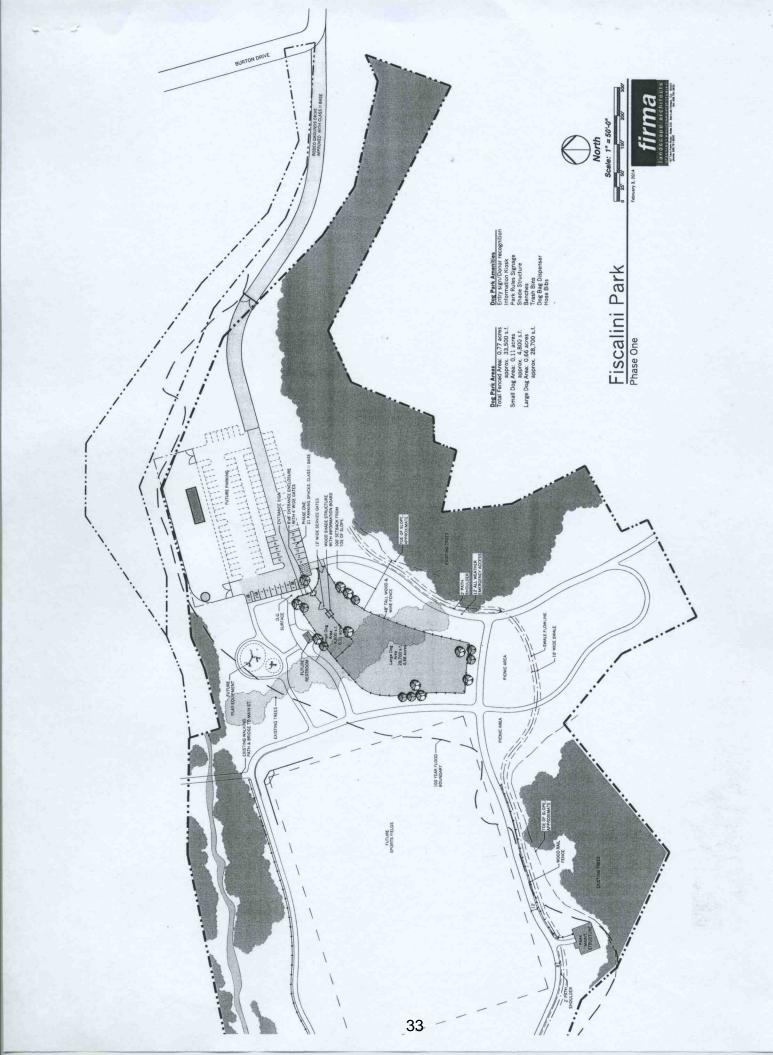
Please call me if I can answer any questions about the phase 1 Plan.

Sincerely,

David Foote ASLA

C: Carlos Mendoza, FRP Ranch Manager Jerry Gruber, CCSD District Manger

> Firma Consultants Incorporated David W. Foote ASLA 187 Tank Farm Road Suite 230 San Luis Obispo, CA 93401 (805)781-9800 • fax (805)781-9803



BOARD OF DIRECTORS' MEETING MAY 22, 2014 ADDENDUM TO GENERAL MANAGER'S REPORT FIRE CHIEF'S REPORT

Response information is attached and represents activities for the month of April 2014. Progress updates and highlights regarding the different programs and services our Department provides are identified below:

Prevention and Education (April 2014)

- **09** residential new and remodel fire plan reviews were completed.
- 06 residential and commercial technical fire inspections were conducted
- **12** engine company commercial fire and life safety inspections were conducted.
- 02 public education event
- **02** residential smoke detectors were installed and or the batteries changed.

Meetings and Affiliations (April 2014)

- Meeting Fiscalini Arborist
- SLO County Chiefs Meeting
- Amgen Tour
- Centrally Grown Meeting
- CCSD Budget Preparation
- CERT Manager Interviews
- Amgen Tour Public Meeting
- Paramedic Program Meeting
- Hazardous Materials JPA
- CERT Quarterly Meeting
- CCHD Board Meeting

April 01 1000-1200, Cambria April 02 0900-1200, Paso Robles April 02 1200-1400. Cambria April 02 1500-1630, Cambria April 07 1000-1200, Cambria 1000-1200, Cambria April 08 April 09 1800-1930, Cambria April 10 1400-1700, Questa College April 14 1400-1700, SLO April 21 1830-2100, Cambria April 22 1830-2030, Cambria

Operations

The Fire Department was busy during the last few months preparing an operational Incident Action Plan (IAP) to handle emergency response and challenges associated with the upcoming Amgen Tour of California. Preparation involved coordination of emergency and routine response between Law Enforcement, Emergency Medical Services, Fire Department, CERT and the many other agencies involved with this international event.

The fire hydrant maintenance program will continue with all hydrants being serviced. It is anticipated that the program will be completed sometime around mid-August.

Prevention

The San Luis Obispo County Fire Chiefs Association kicked off the fire season with an awareness campaign at the Paso Robles Air Attack base on Wednesday May 8th. Various pieces of firefighting equipment were on display including dozers, air tankers and air attack aircraft. Current drought conditions have produced historical circumstances where one fire season has run directly into the next without a rainy season in between. This is a first for most of the fire personnel currently on the job and could spell an extremely volatile season. Fire Departments are asking all home owners to take personal responsibility to maintain defensible space and harden their homes against wildfire. If you have any questions please contact the Cambria Fire Department at (805) 927-6240 if you need assistance or help with this process.

CMB Fire Monthly Stats: Incidents

Categories	14-Jan	14-Feb	14-Mar	14-Apr	14-May	14-Jun	14-Jul	14-Aug	14-Sep	14-Oct	14-Nov	Dec-14	Totals
Fire	2	1	2	1									6
Hazardous Mat.	0	0	0	0									0
Medical*	55	40	52	32									179
Vehicle TC	2	0	1	1									4
Hazardous Situations	1	10	5	5									21
Public Service Assist	18	14	14	7									53
False Alarms	11	12	4	18									45
Agency Assist	0	0	0	0									0
Mutual Aid	0	0	0	0									0
Auto Aid	0	3	3	2									8
Rescue	1	0	0	0									1
Fire Investigations	0	0	0	0									0
Monthly Response Totals	90	80	81	66									
Cumulative Totals	90	170	251	317									317

BOARD OF DIRECTORS MEETING MAY 22, 2014 ADDENDUM TO GENERAL MANAGER'S REPORT UTILITIES MANAGER REPORT

Water Department:

- Completed Hazardous Management business plan for San Simeon well field and SR4 well.
- v Staff contines to work on Filtronics plant located at the Rodeo grounds.
- ✓ Staff made repairs to well SR3.
- ✓ Staff almost finished with repairs to well SR3 pending new eletrical box installation.
- ✔ Alpha Electric continues to work on Filtronics plant eletrical repairs.

Wastewater Department:

- **v** Staff working on aeration basin #1 annual cleaning and inspection.
- ✓ Staff drained secondary claifier #1 for annual cleaning and inspection.
- ✓ Staff is currently working on annual proficiency testing for ELAP laboratory certification.
- **v** Staff continues to work on preventive maintenance.
- ✓ Completed annual SLO County air pollution board inspection.
- ✓ Staff installed new 10 inch, 3-way plug valve at Lift Station B.

Mike Finnigan Utilities Manager

VENDOR NAME	CHECK NUMBER	CHECK DATE	LINE NO.	LINE AMOUNT	LINE DESCRIPTION
A-Z PARTS SALES	58340	4/30/2014	1	9,079.09	FD/TELMA BRAKE SYSTEM FOR WT 57
ACCURATE MAILING SERVICE	58097	4/1/2014	1	45.00	WD/POSTAGE DEPOSIT FOR REMINDER NOTICES APR 2014
ACCURATE MAILING SERVICE	58097	4/1/2014	2	45.00	WW/POSTAGE DEPOSIT FOR REMINDER NOTICES APR 2014
			· <u> </u>	90.00	-
	E0244	4/20/2014	1	400.00	
ACOSTA'S PAINTING	58341	4/30/2014	I	400.00	ADM/PREP AND PAINT ONE ADMIN OFFICE
AGP VIDEO	58179	4/16/2014	1	1,357.50	ADM/VIDEO PROD'N & STREAM BRD MTGS 3/13 & 3/27/14
AL'S SEPTIC PUMPING, INC	58129	4/10/2014	1	887.50	WD/PUMP DOWN RAIN FOR RENT TANK @SR4/WASH TRUCK
AL'S SEPTIC PUMPING, INC	58344	4/30/2014	1	520.00	WD/PUMP DOWN RAIN FOR RENT TANK AT SR4 4/02/14
AL'S SEPTIC PUMPING, INC	58344	4/30/2014	1	525.00	WD/PUMP DOWN RAIN FOR RENT TANK 4/09/14
AL'S SEPTIC PUMPING, INC	58344	4/30/2014	1		WD/PUMP TANK AT SR4 4/14/14
			_	2,562.50	
ALBANESE, CLAUDE	58220	4/21/2014	1	50.00	RC/REBATE REPLACE 1.6 GL TOILET WITH 1.28 GL TLT
ALL SIGNS	58342	4/30/2014	1	47.00	RC/NON POTABLE WATER SIGN
ALL WAYS CLEAN	58180	4/16/2014	1		WD/MONTHLY CLEANING WW/WD - REFRIG CLEAN 3/8
ALL WAYS CLEAN	58180	4/16/2014	2_		_WW/MONTHLY CLEANING WW/WD
				295.00	
ALLEN, PHILLIP	58221	4/21/2014	1	200.00	RC/REBATE LOW FLOW WASHING MACHING
ALPHA ELECTRICAL SERVICE	58098	4/1/2014	1	9,164.43	WD/SERVICE CALL - RADIO NETWORK INFRASTRUCTURE
ALPHA ELECTRICAL SERVICE	58098	4/1/2014	1	420.10	WW/REMOVED OLD FLOAT/INSTLLD NEW HI LEVEL FLOAT
ALPHA ELECTRICAL SERVICE	58128	4/10/2014	1	682.50	WW/TROUBLESHOOT BLOWER #4
ALPHA ELECTRICAL SERVICE	58128	4/10/2014	1	3,684.12	WD/NEW PANEL AND WIRING FOR FILTRONIS BOOST PUMP
ALPHA ELECTRICAL SERVICE	58128	4/10/2014	1	14,529.33	WW/PROGRESS PYMT FOR LIFT STATION 8 PUMP CTRL PNL
ALPHA ELECTRICAL SERVICE	58343	4/30/2014	1	1,704.05	WW/INFLUENT WET WELL HI LEVEL FLOAT INSTALLATION
ALPHA ELECTRICAL SERVICE	58343	4/30/2014	1	262.50	WW/BLOWER TIMER DATA LOGGER
ALPHA ELECTRICAL SERVICE	58381	4/30/2014	1	7,919.05	WD/SR4 VALVE FAIL SAFE WIRING & PART PMT PROGMNG
ALPHA ELECTRICAL SERVICE	58381	4/30/2014	1	7,667.24	WD/COMPLETION OF SR4 VALVE SAFE INSTALLATION
ALPHA ELECTRICAL SERVICE	58381	4/30/2014	1	3,226.76	WD/COMPUTER FOR VIEWING TNK TELEMETRY @ WTR YARD
ALPHA ELECTRICAL SERVICE	58381	4/30/2014	1	4,416.88	WD/RODEO GROUND CONTROL SYSTEM UPGRADE
ALPHA ELECTRICAL SERVICE	58381	4/30/2014	1	6,596.78	WD/TELEMETRY NETWORK TROUBLE SHOOTING
ALPHA ELECTRICAL SERVICE	58381	4/30/2014	1	5,466.80	WD/SVC CALL RADIO NETWORK INFRASTRUCTURE
ALPHA ELECTRICAL SERVICE	58381	4/30/2014	1	5,046.75	WD/RADIO NTWK INFRSTRCTR, CNFGR/REFINE CONNECTIONS
			_	70,787.29	_
ALPHA FIRE & SECURITY CORP	58099	4/1/2014	1	175.00	F&R/ANNUAL FIRE SPRINKLER INSPECTION VET'S HALL
ALPHA FIRE & SECURITY CORP	58181	4/16/2014	1	135.00	F&R/MONTHLY FIRE ALARM MONITORING VET'S HALL 4/1/14
			_	310.00	-
AM CONSERVATION GROUP	58222	4/21/2014	1	1.024.73	RC/SHOWER HEADS AND AERATORS
AM CONSERVATION GROUP	58222	4/21/2014	1		RC/SHOWERHEADS / SHUTOFF VALVES / AERATORS
			_	3,165.24	
ANDERSON, JOHN	58303	4/24/2014	1	50.00	RC/REBATE NON-POTABLE WATER TANK
	E0000	1/01/0014	4	200.00	
ARGONTI, JOHN	58223	4/21/2014	1	200.00	RC/REBATE LOW FLOW WASHING MACHINE
AT&T	58182	4/16/2014	1	284.83	WD/ALARM VAN GORDON WELL FIELD APRIL 2014
AT&T	58182	4/16/2014	1_		_WW/ALARM LIFT STATION #B4 APRIL 2014
				339.20	

VENDOR NAME	CHECK NUMBER	CHECK DATE	LINE NO.	LINE AMOUNT	LINE DESCRIPTION
AT&T/CALNET2	58380	4/30/2014	1	142.91	FD/PHONE SVC 927-6240 APR 2014
AT&T/CALNET2	58380	4/30/2014	1	31.44	F&R/VETERAN'S HALL ALARM 927-0493 APR 20143
AT&T/CALNET2	58380	4/30/2014	1	305.15	ADM/PHONE SVC 927-6223 APR 2014
AT&T/CALNET2	58380	4/30/2014	1	17.85	ADM/FAX LINE 927-5584 APR 2014
AT&T/CALNET2	58380	4/30/2014	1	58.30	WD/PHONE AND FAX LINES 927-6226 APR 2014
AT&T/CALNET2	58380	4/30/2014	1		WD/ BLDG PUMP STN LEIMERT TANK 927-1972 APR 2014
AT&T/CALNET2	58380	4/30/2014	1		WD/TELEMETRY SYSTEM 927-0398 APR 2014
AT&T/CALNET2	58380	4/30/2014	1		WW/PHONE SVC 927-6250 APR 2014
AT&T/CALNET2	58380	4/30/2014	1		WW/FAX LINE 927-0178 APR 2014
AT&T/CALNET2	58380	4/30/2014	1		WW/ALARM AT LIFT STN A 924-1538 APR 2014
AT&T/CALNET2	58380	4/30/2014	1		WW/ALARM AT LIFT STN A1 924-1708 APR 2014
AT&T/CALNET2	58380	4/30/2014	1		WW/ALARM AT LIFT STN B 924-1492 APR 2014
AT&T/CALNET2	58380	4/30/2014	1		WW/ALARM AT LIFT STN B1 924-1038 APR 2014
AT&T/CALNET2	58380	4/30/2014	1		WW/ALARM AT LIFT STN B2 924-1068 APR 2014
AT&T/CALNET2	58380	4/30/2014	1		WW/ALARM AT LIFT STN B3 924-1550 APR 2014
AT&T/CALNET2	58380	4/30/2014	1		WW/ALARM AT LIFT STN 4 927-1518 ARP 2013
AT&T/CALNET2 AT&T/CALNET2	58380	4/30/2014	1		WW/ALARM AT LIFT STN 4 927-1518 ARP 2013 WW/ALARM AT LIFT STN 8 924-1548 APR 2014
AT&T/CALNET2 AT&T/CALNET2		4/30/2014	1		
AT&T/CALNETZ	58380	4/30/2014	'_	871.97	_WW/ALARM AT LIFT STN 8 927-1591 APR 2014
ATWELL, JAMES	58224	4/21/2014	1	100.00	RC/REBATE REPLACE (2) 1.6 GL TOILETS W/ 1.28 GL TLTS
BAHRINGER, JAMES	58295	4/22/2014	1	13.61	ADM/MEETING EXPENSE 2/25/14
BAKER, MELINDA	58304	4/24/2014	1	50.00	RC/REBATE NON-POTABLE WATER TANK
BARTLE WELLS ASSOCIATES	58384	4/30/2014	1	4.168.70	WD/PROF SVCS RE RATE STUDIES
BARTLE WELLS ASSOCIATES	58384	4/30/2014	2_	4,168.70 8,337.40	WW/PROF SVCS RE RATE STUDIES
BC PUMP SALES & SERVICE, INC. BC PUMP SALES & SERVICE, INC.	58100 58345	4/1/2014 4/30/2014	1 1_		WW/TEAR DOWN/INSPECT HYDROMATIC PUMP ROT ASSEMBLY _WW/REBUILD INF PUMP ROTATING ASSEMBLY
BELL, JOHN	58305	4/24/2014	1	50.00	RC/REBATE NON-POTABLE WATER TANK
BEN MEADOWS	58101	4/1/2014	1	46.21	WW/RAIN GAUGE
BENDICKSON, GARY	58225	4/21/2014	1	50.00	RC/REBATE REPLACE 1.6 GL TOILET WITH 1.28 GL TLT
BENDICKSON, GARY	58225	4/21/2014	1_		RC/REBATE REPLACE 1.6 GL TOILET WITH 1.28 GL TLT
	59100	4/1/2014	1	027 50	
BIG TREE	58102	4/1/2014	1		WD/CLEAR YARD AROUND SR3 PUMP
BIG TREE	58296	4/22/2014	1_	2,000.00 2,937.50	_WD/LONE PALM CLEARING
BOB WRIGHT CONSTRUCTION	58148	4/10/2014	1	175.00	WW/REPAIR MANHOLE @ S.R. CRK & MOONSTONE BEACH
BOB WRIGHT CONSTRUCTION	58379	4/30/2014	1_		WW/MAN HOLE REPAIRS
BONNARD, MARK	58306	4/24/2014	1		RC/REBATE NON-POTABLE WATER TANK
BOROWICK, JERRY	58227	4/21/2014	1	100.00	RC/REBATE REPLACE (2) 1.6 GL TOILETS W/1.28 GL TLTS
BRENNAN, DON	58307	4/24/2014	1		RC/REBATE NON-POTABLE WATER TANK
BRENNAN, DON BRENNAN, DON	58382	4/30/2014	1_		F&R/PRESSURE WASH & PAINT W/S FACIA @ VET'S HALL

VENDOR NAME	CHECK NUMBER	CHECK DATE	LINE NO.	LINE AMOUNT	LINE DESCRIPTION
BRENNTAG PACIFIC, INC.	58103	4/1/2014	1	686.19	WW/CHEMICALS 3/10/14
BRENNTAG PACIFIC, INC.	58183	4/16/2014	1		WW/CHEMICALS 3/31/14
BRENNTAG PACIFIC, INC.	58183	4/16/2014	1		WD/CHEMICALS 3/31/14
BRENNTAG PACIFIC, INC.	58346	4/30/2014	1		WD/CHEMICALS 3/27/14
BREINNTAG PACIFIC, INC.	20340	4/30/2014	'-	1,955.32	
				1,955.52	
BRUCE, RICK	58193	4/16/2014	1	35.58	WD/CUSTOMER REFUND
BRUMFIELD, CAROL	58308	4/24/2014	1	50.00	RC/REBATE NON-POTABLE WATER TANK
BUCKINGHAM, DUKE	58194	4/16/2014	1	178.58	WD/CUSTOMER REFUND
BUHL, JASON	58124	4/1/2014	1	165.31	WD/REIMBURSE TRAVEL EXPENSES
BUONGIORNO, MARY	58228	4/21/2014	1	150.00	RC/REBATE REPLACE (2) 3.0 GL TLTS W/1.28 GL TLTS
BURTON'S FIRE, INC.	58130	4/10/2014	1	241.66	FD/ENGINE PARTS BALVALVE KIT
BURTON'S FIRE, INC.	58347	4/30/2014	1		FD/MAINT & REPAIR VEHICLES
BURTON'S FIRE, INC.	56547	4/30/2014	'-	379.14	
CAL-COAST MACHINERY INC.	58348	4/30/2014	1	246.00	F&R/MAINT & REPAIR NON-LIC VEHICLE
CALLBACK STAFFING SOLUTIONS	58131	4/10/2014	1	714.00	FD/ANNUAL FEE/STAFF SCHED & CALL BACK NOTIFICATION
CAMBRIA HARDWARE CENTER	58358	4/30/2014	1	53.98	WD/MAINT & REPAIR TREATMENT
CAMBRIA HARDWARE CENTER	58358	4/30/2014	2		WD/MAINT & REPAIR DISTRIBUTION
CAMBRIA HARDWARE CENTER	58358	4/30/2014	3		WD/MAINT & REPAIR STORAGE TANKS
CAMBRIA HARDWARE CENTER	58358	4/30/2014	1		WW/MAINT & REPAIR COLLECTION
CAMBRIA HARDWARE CENTER	58358	4/30/2014	2		WW/MAINT & REPAIR DISPOSAL
CAMBRIA HARDWARE CENTER	58358	4/30/2014	3		WW/MAINT & REPAIR TREATMENT
CAMBRIA HARDWARE CENTER	58358	4/30/2014	1		ADM/MAINT & REPAIR BUILDINGS
CAMBRIA HARDWARE CENTER	58358	4/30/2014	2		ADM/DEPARTMENT OPERATING EXPENSE
CAMBRIA HARDWARE CENTER	58358	4/30/2014	1		F&R/MAINT & REPAIR BUILDINGS
CAMBRIA HARDWARE CENTER	58358	4/30/2014	2		F&R/DEPARTMENT OPERATING EXPENSE
CAMBRIA HARDWARE CENTER	58358	4/30/2014	3		F&R/MAINT & REPAIR VEHICLES
CAMBRIA HARDWARE CENTER	58358	4/30/2014	4		F&R/MAINT & REPAIR FISCALINI RANCH
CAMBRIA HARDWARE CENTER	58358	4/30/2014	5		F&R/MAINT & REPAIR VET'S HALL
CAMBRIA HARDWARE CENTER	58358	4/30/2014	1	-	FD/MAINT & REPAIR BUILDING
CAMBRIA HARDWARE CENTER	58358	4/30/2014			FD/MAINT & REPAIR GROUNDS
CAMBRIA HARDWARE CENTER	58358	4/30/2014			FD/MAINT & REPAIR VEHICLES
	00000	1/00/2011	°-	1,897.34	
CAMBRIA PINES TREE SVC	58191	4/16/2014	1	475.00	F&R/REMOVE DEAD TREE CCSD APN#023.222.034
CAMBRIA PINES TREE SVC	58191	4/16/2014			F&R/REMOVE FALLEN TREE OFF VEHICLE 798 HUNTINGTON
			-	1,450.00	-
CAMBRIA ROCK	58144	4/10/2014	1	331.00	WD/1 CUBIC YARD READY MIX 3/24/14
CAMBRIA ROCK	58371	4/30/2014	1	434.00	WD/10 YDS BED ROCK & 10 YDS FILL SAND RODEO GRNDS
CAMBRIA ROCK	58371	4/30/2014	1	490.00	WD/20 YARDS FILL SAND TO SEWER PLANT 4/9/14
CAMBRIA ROCK	58371	4/30/2014	1	613.58	WD/1410#'S CEMENT TO RODEO GROUNDS
CAMBRIA ROCK	58371	4/30/2014	1	493.22	F&R/CEMENT FOR TRASH BASE FOR VET'S HALL
			-	2,361.80	-
CAMBRIA VILLAGE SQUARE	58123	4/1/2014	1	3,182.13	ADM/MONTHLY OFFICE LEASE PYMT 1316 TAMSEN APR 2014
CAMBRIA VILLAGE SQUARE	58278	4/21/2014	1_	463.40 3,645.53	_ADM/COMMON AREA MAINT & INSURANCE JAN & FEB 2014
CARIAGA, DANIEL	58195	4/16/2014	1	22.54	WD/CUSTOMER REFUND
CARMEL & NACCASHA LLP	58104	4/1/2014	1	8,000.00	ADM/MONTHLY RETAINER LEGAL SERVICES APRIL 2014

VENDOR NAME	CHECK NUMBER	CHECK DATE	LINE NO.	LINE AMOUNT	LINE DESCRIPTION
CARROLL, MARYJEAN	58309	4/24/2014	1		RC/REBATE NON-POTABLE WATER TANK
CANNOLL, MARTISLAN	36309	4/24/2014	1	50.00	ROMEDATE NON-I OTABLE WATER TANK
CARTER, BROCK	58310	4/24/2014	1	50.00	RC/REBATE NON-POTABLE WATER TANK
CASTLEBERRY, STEVEN	58311	4/24/2014	1	50.00	RC/REBATE NON-POTABLE WATER TANK
CENTRAL COAST COFFEE ROASTING	58210	4/17/2014	1	11.72	ADM/OFFICE SUPPLIES
CHAPARRAL BUSINESS MACHIN	58349	4/30/2014	1	980.00	ADM/ANNUAL MAINT AGRMT 3/15/3-3/14/4
CHARTER COMMUNICATIONS	58385	4/30/2014	1	90.25	F&R/MONTHLY INTERNET SERVICE APRIL 2014 VET'S HALL
CHARTER COMMUNICATIONS	58385	4/30/2014	2		F&R/MONTHLY INTERNET SERVICE APRIL 2014
CHARTER COMMUNICATIONS	58385	4/30/2014	3		ADM/MONTHLY INTERNET SERVICE APRIL 2014
CHARTER COMMUNICATIONS	58385	4/30/2014	4		WD/MONTHLY INTERNET SERVICE APRIL 2014
CHARTER COMMUNICATIONS	58385	4/30/2014	4 5		WW/MONTHLY INTERNET SERVICE APRIL 2014
			-		
CHARTER COMMUNICATIONS	58385	4/30/2014	6_	919.53	FD/MONTHLY INTERNET SERVICE APRIL 2014
CHEMDRY	58297	4/22/2014	1	575.00	ADM/CLEAN CARPETS DISTRICT OFFICE 3/28/14
CHEMSEARCH	58350	4/30/2014	1	351.51	WD/MEND CON RTU W/DISPENSING GUN
CITIZENS BUSINESS BANK	58184	4/16/2014	1	174 525 00	WD/INSTALLMENT PRIN PYMT RE-FI OF 1995 REV BONDS
CITIZENS BUSINESS BANK	58184	4/16/2014	2	•	WD/INSTALLMENT INT PMT RE-FI OF 1995 REV BONDS
CITIZENS BUSINESS BANK	58184	4/16/2014	3	,	WW/INSTALLMENT PRIN PYMT RE-FI OF 1995 REV BONDS
CITIZENS BUSINESS BANK	58184	4/16/2014	4	•	WW/INSTALLMENT INT PYMT RE-FI OF 1995 REV BONDS
CITIZENS BUSINESS BANK	36164	4/10/2014	4_	275,983.50	
CLEATH-HARRIS GEOLOGISTS, INC.	58283	4/22/2014	1	9.083.36	WD/MISC PROF SVCS HYDRO-GEOLOGICAL ASST FEB 2014
CLEATH-HARRIS GEOLOGISTS, INC.	58283	4/22/2014	1	•	WD/MISC PROF SVCS HYDRO-GEOLOGICAL ASST MARCH 2014
,,,,,			_	15,737.99	
COASTAL COPY, LP	58386	4/30/2014	1	262.58	ADM/USAGE 2/20 - 3/19/14
CORBIN WILLITS SYSTEMS	58105	4/1/2014	1	1,199.12	ADM/MONTHLY SUPPORT AGREEMT-MOM SOFTWARE APR 2014
CORBIN WILLITS SYSTEMS	58105	4/1/2014	2	-	ADM/MONTHLY SUPPORT AGREEMT-MOM SOFTWARE APR 2014
CORBIN WILLITS SYSTEMS	58387	4/30/2014	1	65.00	ADM/HELP FIN OFF SET UP AS NEW USER
	00001	1/00/2011	·	1,264.12	
COURIER SYSTEMS	58185	4/16/2014	1		ADM/DELIVERY SERVICE FROM DOCUTEAM TO CCSD 3/24/14
COURIER SYSTEMS	58284	4/22/2014	1	12.60	ADM/DELIVERY TO CARMEL & NACCASHA 4/1/14
COURIER SYSTEMS	58284	4/22/2014	1_	12.60	ADM/PICK UP PO'S FROM PASO PRINTERS
			_	41.04	
CRESCENZI, EMIL JAMES	58229	4/21/2014	1	100.00	RC/REBATE REPLACE (2) 1.6 GL TLTS W/ 1.28 GL TLTS
CRYSTAL SPRINGS WATER CO.	58388	4/30/2014	1	17.93	WW/EQUIPMENT RENTAL MARCH 2014
CRYSTAL SPRINGS WATER CO.	58388	4/30/2014	1	19.60	WW/DRINKING WATER MARCH 2014
CRYSTAL SPRINGS WATER CO.	58388	4/30/2014	1	5.00	WW/MISC CHARGES MARCH 2014
			_	42.53	
CULLIGAN-KITZMAN WATER	58285	4/22/2014	1	54.00	FD/WATER SOFTENER SERVICE MARCH 2014
D-KAL ENGINEERING	58186	4/16/2014	1	18,258.50	WW/PROF SVCS MISC SEWER REPAIR
D-KAL ENGINEERING	58186	4/16/2014		6,897.75	WW/PROF SVCS MISC SEWER REPAIR LIFT STA B
D-KAL ENGINEERING	58186	4/16/2014	1	7,153.85	WW/PROF SVCS SEWER REPAIRS MNSTN/FRN CYN/WNDSOR
			_	32,310.10	
DAY, JOHN	58312	4/24/2014	1	50.00	RC/REBATE NON-POTABLE WATER TANK

VENDOR NAME	CHECK NUMBER	CHECK DATE	LINE NO.	LINE AMOUNT	LINE DESCRIPTION
DECHANCE CONSTRUCTION, INC.	58211	4/17/2014	1		WD/INSTALL NEW WATER SERVICE @ 5860 MOONSTONE
DECHANCE CONSTRUCTION, INC.	58351	4/30/2014	1		WW/LOCATE AND RAISE EFF VALVE MOONSTONE DR
			_	9,660.96	
DEES, VAN	58230	4/21/2014	1	50.00	RC/REBATE REPLACE 1.6 GL TOILET WITH 1.28 GL TLT
DEES, VAN	58313	4/24/2014	1_		RC/REBATE NON-POTABLE WATER TANK
				100.00	
DELAPP, TERRY	58314	4/24/2014	1	50.00	RC/REBATE NON-POTABLE WATER TANK
DIMAGGIO, SALLY	58231	4/21/2014	1	50.00	RC/REBATE REPLACE 1.6 GL TOILET WITH 1.28 GL TLT
DONALDSON, GLENN & DEBBIE	58315	4/24/2014	1	50.00	RC/REBATE NON-POTABLE WATER TANK
,			-		
DUVALL, KENNETH L	58196	4/16/2014	1	77.51	WD/CUSTOMER REFUND
	=0000				
ENVIRNMTL LAB ACCREDTN PGM BRA	58389	4/30/2014	1	1,455.00	WW/ANNUAL LABORATORY CERTIFICATION RENEWAL 2014
ERIC'S EQUIPMENT REPAIR	58132	4/10/2014	1	296.25	FD/DIAGNOSIS FOR ENGINE #5791 PROBLEM
ERIC'S EQUIPMENT REPAIR	58352	4/30/2014	1		FD/MISC REPAIR FOR ENGINE 5791 MANIFOLD LEAK
				6,818.68	
ERNEST PACKAGING SOLUTIONS	58213	4/17/2014	1	1,208.96	FD/DEPARTMENT OPERATING EXPENSE
EXPERT OFFICE ASSISTANCE	58106	4/1/2014	1	00.00	WD/PROF SVCS - SCN & DOC PREP FOR BRACKISH WTR PRJ
EXPERT OFFICE ASSISTANCE	56100	4/1/2014	I	90.00	WD/FROF 3VC3 - 3CN & DOC FREF FOR BRACKISH WIR FRJ
FARM SUPPLY COMPANY	58107	4/1/2014	1	293.44	F&R/MAINT & REPAIR MATERIALS RANCH
FARM SUPPLY COMPANY	58353	4/30/2014	1	1,137.75	WD/BOOSTER PUMP FOR NON-POTABLE SYSTEM
FARM SUPPLY COMPANY	58353	4/30/2014	1_	152.15	WD/PARTS FOR BOOSTER PUMP FOR NONPOTABLE WTR SYST
				1,583.34	
FENCE FACTORY, THE	58214	4/17/2014	1	220 00	FD/FENCING MATERIAL
FENCE FACTORY, THE	58214	4/17/2014	1		F&R/FENCE RENTAL 3/27-4/26/14
	00211	1/17/2011	· –	282.40	
FERGUSON ENTERPRISES, INC #135	58215	4/17/2014	1	277.21	WD/MAINT & REPAIR DISTRIBUTION
FERGUSON ENTERPRISES, INC #135	58215	4/17/2014	1		WD/MAINT & REPAIR FIRE HYDRANTS
FERGUSON ENTERPRISES, INC #135	58215	4/17/2014	1		WD/MAINT REPAIR FIRE HYDRANT
FERGUSON ENTERPRISES, INC #135	58215	4/17/2014	1		WD/MAINT & REPAIR DISTRIBUTION
FERGUSON ENTERPRISES, INC #135	58215	4/17/2014	1		WD/MAINT & REPAIR FIRE HYDRANT
FERGUSON ENTERPRISES, INC #135	58232	4/21/2014	1		RC/RETROFIT PUBLIC RESTROOMS
FERGUSON ENTERPRISES, INC #135	58354	4/30/2014	1		WD/PULLING CABLE & WATER LINE REPLACEMENT KIT
FERGUSON ENTERPRISES, INC #135	58354	4/30/2014	2		
FERGUSON ENTERPRISES, INC #135	58354	4/30/2014	1		WD/PLUMBING PARTS FOR NON-POT WTR SYS & FLTRNC PLT
FERGUSON ENTERPRISES, INC #135	58354	4/30/2014	1		WD/PLUMBING PARTS
FERGUSON ENTERPRISES, INC #135	58354	4/30/2014	1		WD/4 FLG RW OL GATE VALVE W/H/WHL & PARTS
FERGUSON ENTERPRISES, INC #135	58354	4/30/2014	1		
FERGUSON ENTERPRISES, INC #135	58390	4/30/2014	1		WD/2X100 PIPEWRAP TAPE
FERGUSON ENTERPRISES, INC #135	58390	4/30/2014	1		WD/SUPPLIES TO SET UP NON-POTABLE WATER TANKS
FERGUSON ENTERPRISES, INC #135	58390	4/30/2014	1 1		WD/SUPPLIES TO SET UP FILTRONICS PLANT
FERGUSON ENTERPRISES, INC #135	58390	4/30/2014	'-	9,382.70	WD/1-4MJC153 45 BEND L/A
				0,002.10	
FERGUSON GROUP, LLC	58216	4/17/2014	1	20.34	WD/TELECOM JAN - FEB 2014
FERGUSON GROUP, LLC	58233	4/21/2014	1		WD/FEDERAL ADVOCACY SERVICES APRIL 2014
FERGUSON GROUP, LLC	58233	4/21/2014	1_	3,000.00	WD/FEDERAL ADVOCACY SERVICES MARCH 2014
				6,020.34	-

	CHECK	CHECK	LINE	LINE	
VENDOR NAME	NUMBER	DATE	NO.	AMOUNT	LINE DESCRIPTION
FGL ENVIRONMENTAL	58108	4/1/2014	1	352.00	WD/BACTI AND INORGANIC AND ORGANIC ANALYSIS 2/20
FGL ENVIRONMENTAL	58108	4/1/2014	1	1,542.00	WD/INORGANIC AND ORGANIC AND SUB CTR ANALYSIS 2/25
FGL ENVIRONMENTAL	58108	4/1/2014	1	1,542.00	WD/INORGANIC AND ORGANIC AND SUB CTR ANALYSIS 2/25
FGL ENVIRONMENTAL	58108	4/1/2014	1	440.00	WD/SUB CONTRACTOR ANALYSIS 02/27/14
FGL ENVIRONMENTAL	58217	4/17/2014	1		WD/BACTI AND SUPPORT ANALYSIS 3/25/14
FGL ENVIRONMENTAL	58234	4/21/2014	1		WD/BACTI AND SUPPORT ANALYSIS 3/18/14
FGL ENVIRONMENTAL	58286	4/22/2014	1		WW/INORGANIC AND ORGANIC AND SUPPORT ANALYSIS 3/04
FGL ENVIRONMENTAL	58286	4/22/2014	1		WW/INORGANIC AND ORGANIC AND SUPPORT ANALYSIS 3/18
FGL ENVIRONMENTAL	58355	4/30/2014	1		WD/BACTI AND SUPPORT ANALYSIS 04/01/14
FGL ENVIRONMENTAL	58355	4/30/2014	1		WD/BACTI AND SUPPORT ANALYSIS
					WD/BACTI ANALYSIS 4/08/14
FGL ENVIRONMENTAL	58355	4/30/2014	1		
FGL ENVIRONMENTAL	58391	4/30/2014	1_	440.00 5,128.00	WD/SUB CONTRACTOR ANALYSIS 2/26/14
FILTRONICS	58187	4/16/2014	1	18,110.00	WD/REHABILITATION OF FILTRONICS FILTER
FINNIGAN, MICHAEL	58109	4/1/2014	1	22.50	WD/MONTHLY CELLULAR PHONE SERVICE REIMB APR 2014
FINNIGAN, MICHAEL	58109	4/1/2014	2	22.50	WW/MONTHLY CELLULAR PHONE SERVICE REIMB APR 2014
			-	45.00	-
FIRMA CONSULTANTS, INC.	58133	4/10/2014	1	972.50	PR/PROF SVCS FISCALINI RANCH 2/17/14-3/17/14
FIRST BANKCARD	58207	4/17/2014	1	-	F&R/C. MENDOZA VISA CHARGES
FIRST BANKCARD	58207	4/17/2014	2	333.71	F&R/PROJECTOR FOR VET'S HALL
FIRST BANKCARD	58207	4/17/2014	3	36.10	F&R/MAINT & REPAIR SKATEPARK CLEANUP
FIRST BANKCARD	58207	4/17/2014	4		F&R/MAINT FISCALINI RANCH
FIRST BANKCARD	58207	4/17/2014	5		ADM/POWER POINT PRESENTER FOR BOARD MEETINGS
FIRST BANKCARD	58207	4/17/2014	6		ADM/LAMINATOR AND LAMINATE SHEETS
FIRST BANKCARD	58207	4/17/2014	1	-	ADM/J. GRUBER VISA CHARGES MARCH 2014
FIRST BANKCARD	58207	4/17/2014	2		ADM/MEETING EXPENSE
FIRST BANKCARD	58207	4/17/2014	3		ADM/MEETING EXPENSE
FIRST BANKCARD	58207	4/17/2014	4		ADM/MEETING EXPENSE
FIRST BANKCARD	58207		4 5		
		4/17/2014			ADM/MEETING EXPENSE FD/M. MILLER VISA CHARGES MARCH 2014
FIRST BANKCARD	58207	4/17/2014	1	-	
FIRST BANKCARD	58207	4/17/2014	2		FD/TRAINING CAL FIRE PREVENTION
FIRST BANKCARD	58207	4/17/2014	3		FD/TRAINING CAL FIRE PREVENTION
FIRST BANKCARD	58207	4/17/2014	4		FD/TRAINING CAL FIRE PREVENTION
FIRST BANKCARD	58207	4/17/2014	5		FD/MEETING EXPENSE
FIRST BANKCARD	58207	4/17/2014	6	90.78	FD/2 BATTERY PACKS
FIRST BANKCARD	58207	4/17/2014	1	-	ADM/M. MADRID VISA CHARGES MARCH 2014
FIRST BANKCARD	58207	4/17/2014	2	185.00	WW/RECRUIT WW SR OPERATOR
FIRST BANKCARD	58207	4/17/2014	3	185.00	ADM/RECRUIT ADMIN TECH II PAYROLL/BENEFITS
FIRST BANKCARD	58207	4/17/2014	4	100.00	ADM/RECRUIT ADMIN TECH II PAYROLL/BENEFITS
FIRST BANKCARD	58207	4/17/2014	5	61.54	ADM/CLOSED SESSION BOARD MEETING
FIRST BANKCARD	58207	4/17/2014	6	17.19	ADM/FLASH DRIVE
FIRST BANKCARD	58207	4/17/2014	7	200.00	WW/RECRUIT WW OPERATOR
FIRST BANKCARD	58207	4/17/2014	8	250.00	WW/RECRUIT WW OPERATOR
FIRST BANKCARD	58207	4/17/2014	9	185.00	WW/RECRUIT EXEC SECRETARY
FIRST BANKCARD	58207	4/17/2014	10		WW/RECRUIT WW SR WW OPERATOR
FIRST BANKCARD	58207	4/17/2014	11		WW/DOMAIN RENEWAL 5 YEARS
FIRST BANKCARD	58207	4/17/2014	1	-	ADM/J. HARRIS VISA CHARGES MARCH 2014
FIRST BANKCARD	58207	4/17/2014	2	15 55	ADM/GASOLINE FOR DISTRICT CAR
FIRST BANKCARD	58207	4/17/2014	3	90.00	ADM/CITY CLERKS MEMBERSHIP DUES 2014
	58207	4/17/2014	1	-	ADM/R. GRESENS VISA CHARGES MARCH 2014
FIRST BANKCARD	58207	4/17/2014	2		ADM/DEBRIS REMOVAL SSCRK CMPGRND FOR USGS MONITOR
FIRST BANKCARD	58207	4/17/2014	3_		_ADM/MONTHLY WEB HOSTING SERVICE PLAN
				2,752.36	
FISKE, W.B.	58235	4/21/2014	1	100.00	RC/REBATE REPLACE (2) 1.6 GL TLTS W/1.28 GL TLTS

VENDOR NAME	CHECK NUMBER	CHECK DATE	LINE NO.	LINE AMOUNT	LINE DESCRIPTION
FIVE STAR RAIN GUTTERS INC.	58218	4/17/2014	1	395.00	FD/GUTTER INSTALLATION @ FIRE DEPARTMENT
FLASH, CAROL	58316	4/24/2014	1	50.00	RC/REBATE NON-POTABLE WATER TANK
GAIA GRAPHICS	58287	4/22/2014	1	261.25	PR/DIRECTIONAL SIGNS FOR FISCALINI RANCH
GARRETT, CLIFTON	58236	4/21/2014	1	150.00	RC/REBATE REPLACE (3) 1.6 GL TLTS W/ 1.28 GL TLTS
GAY, WARREN	58237	4/21/2014	1	50.00	RC/REBATE REPLACE 1.6 GL TOILET WITH 1.28 GL TLT
GENTILE, PATRICK A	58197	4/16/2014	1	30.40	WD/CUSTOMER REFUND
GERBER'S AUTO SERVICE	58110	4/1/2014	1	50.95	WW/MAINT & REPAIR FORD F250 SD LIC@1396591
GERBER'S AUTO SERVICE	58110	4/1/2014	1	85.58	WW/MAINT & REPAIR FORD F150 LIC#1192810
GERBER'S AUTO SERVICE	58288	4/22/2014	1	49.16	F&R/MAINT & REPAIR FORD F150 LIC#E52240
GERBER'S AUTO SERVICE	58288	4/22/2014	1	55.77	F&R/MAINT & REPAIR FORD F350SD LIC#1396592
GERBER'S AUTO SERVICE	58288	4/22/2014	1	95.63	F&R/MAINT & REPAIR FORD RANGER LIC#E431220
GERBER'S AUTO SERVICE	58356	4/30/2014			WW/MAINT & REPAIR F350 LIC#1148462
	00000	1/00/2011	· -	900.89	
GIBSON, JOHN	58392	4/30/2014	1	894.60	FD/RADIOS FOR CERT
GIBSON, JOSEPH	58289	4/22/2014	1	18.00	FD/TRVL ADVANCE HAZMAT REFRESHER SLO 4/22
GILSTON, BARBARA	58238	4/21/2014	1	200.00	RC/REBATE LOW FLOW WASHING MACHINE
GOLD COAST ENVIRONMENTAL	58134	4/10/2014	1	2,220.00	WD/QUARTERLY TURBIDITY CALIBRATIONS
GOLDEN STATE SEALING & STRIPIN	58127	4/7/2014	1	53,615.36	WD/PATCHES FOR WW MAIN REPAIRS ON ROADS & PLANT
GOLDEN STATE SEALING & STRIPIN	58127	4/7/2014	2_	4,234.64 57,850.00	_WW/PATCHES FOR WW MAIN REPAIRS ON ROADS & PLANT
GONZALES, SANDRA	58240	4/21/2014	1	100.00	RC/REBATE REPLACE (2) 1.6 GL TLTS W/ 1.28 GL TLTS
GONZALEZ, ROSA	58239	4/21/2014	1	100.00	RC/REBATE REPLACE (2) 1.6 GL TLTS W/ 1.28 GL TLTS
GORDON, ANDREW & JILL	58242	4/21/2014	1	200.00	RC/REBATE LOW FLOW WASHING MACHINE
GORDON, HOLLY AND GREG	58241	4/21/2014	1	200.00	RC/REBATE REPLACE (4) 1.6 GL TLTS W/ 1.28 GL TLTS
GOULD, STEPHANIE	58317	4/24/2014	1	50.00	RC/REBATE NON-POTABLE WATER TANK
GRACE, JUDITH	58243	4/21/2014			ADM/REIMBURSE 3 OFFICE CHAIRS
GRACEY, WAYNE GRACEY, WAYNE	58318 58318	4/24/2014 4/24/2014		50.00	RC/REBATE NON-POTABLE WATER TANK _RC/REBATE NON-POTABLE WATER TANK
				100.00	
GRANT WRITING USA	58244	4/21/2014	1	850.00	FD/REGISTRATION GRANT WRTNG CLASS PASO ROBLES 5/22
GRESENS, ROBERT C.	58111	4/1/2014	1	45.00	WD/MONTHLY CELLULAR PHONE SERVICE REIMB APR 2014
GROUND PENETRATING RADAR SYSTE	58393	4/30/2014	1	1,100.00	WD/GEOPHYSICAL SURVEY TO LOCATE CONDUIT
GRUBER, JEROME	58112	4/1/2014	1	45.00	ADM/MONTHLY CELLULAR PHONE SERVICE REIMB APR 2014
HACH COMPANY HACH COMPANY	58357 58357	4/30/2014 4/30/2014		,	WD/REPLACEMENT CL2 ANALIZER FOR FILTRONICS PLANT WD/TURBIDIMETER FOR FILTRONICS PLANT

_

VENDOR NAME	CHECK NUMBER	CHECK DATE	LINE NO.	LINE AMOUNT	LINE DESCRIPTION
HARVEYS HONEYHUTS	58188	4/16/2014	1	877.38	RC/PORTA POTTIE RENTALS CENTER/2/8/14-3/7/14
HARVEYS HONEYHUTS	58188	4/16/2014	1		RC/PORTA POTTIE RENTALS SHEFFIELD 1/31/14-3/28/14
HARVEYS HONEYHUTS	58188	4/16/2014	1		RC/PORTA POTTIE RENTALS VET'S HALL 2/14-3/14/14
HARVEYS HONEYHUTS	58359	4/30/2014	1		RC/PORTABLE TOILET RENTAL CENTER STREET 3/8-4/5/14
HARVEYS HONEYHUTS	58359	4/30/2014	1	•	RC/PORTABLE TOILET RENTAL CENTER STREET 3/8-4/3/14 RC/PORTABLE TOILET RENTAL SHEFFIELD 3/1 - 3/29/14
			1		
HARVEYS HONEYHUTS	58359	4/30/2014	1_	5,401.98	_RC/PORTABLE TOILET RENTAL VET'S HALL 3/15-4/12/14
HAUGEN, KENNETH	58319	4/24/2014	1	50.00	RC/REBATE NON-POTABLE WATER TANK
HAYWARD LUMBER	58290	4/22/2014	1	479.40	F&R/MATERIAL FOR SKATE PARK
HEASTON, BENJAMIN	58245	4/21/2014	1	125.00	F&R/SNAKE SEWER MAIN @ VET'S HALL
HERZOG, ROBERT	58246	4/21/2014	1	75.00	RC/REBATE REPLACE 1 3.0 GL TOILET W/ 1.28 GL TLT
HERZOG, ROBERT	58246	4/21/2014	2		RC/REBATE REPLACE (2)1.6 GL TLTS W/ 1.28 GL TLS
	00210	1/21/2011		175.00	
HEWITT, SHARON	58247	4/21/2014	1	225.00	RC/REBATE REPLACE (3) 3.0 GL TLTS W/ 1.28 GL TLTS
HEYNE, CRAIG	58320	4/24/2014	1	50.00	RC/REBATE NON-POTABLE WATER TANK
HOLLOWAY, SUSAN	58248	4/21/2014	1	200.00	RC/REBATE LOW FLOW WASHING MACHINE
HOME DEPOT CREDIT SERVICE	58113	4/1/2014	1	87.83	ADM/CARPET RUNNERS FOR BOARD MEETINGS
HOME DEPOT CREDIT SERVICE	58113	4/1/2014	1	32.65	F&R/DEPT OPERATING EXPENSE
HOME DEPOT CREDIT SERVICE	58135	4/10/2014	1	45.52	FD/MAINT & REPAIR GROUNDS
HOME DEPOT CREDIT SERVICE	58249	4/21/2014	1	222.25	F&R/DEPT OPERATING EXPENSES
HOME DEPOT CREDIT SERVICE	58249	4/21/2014	1		ADM/PAINT FOR FINANCE OFFICER'S OFFICE
	002.0		-	452.32	
HOPKINS, MONIE	58321	4/24/2014	1	50.00	RC/REBATE NON-POTABLE WATER TANK
HYDE, CATHERINE	58250	4/21/2014	1	200.00	RC/REBATE LOW FLOW WASHING MACHINE
INDEPENDENT ELECTRIC SUPPLY IN	58394	4/30/2014	1	21.37	F&R/SYL LU150/55 ECO ED23-1/2HPS LAMP
INDEPENDENT ELECTRIC SUPPLY IN	58394	4/30/2014	1		F&R/SYL LU150 MULTI-KIT MAGC HID BAL
				140.43	
INNOVATIVE CONCEPTS	58114	4/1/2014	1	25.00	ADM/CIS HOSTING APR 2014
INNOVATIVE CONCEPTS	58114	4/1/2014	2		FD/FIRE WEBSITE HOSTING APR 2014
				50.00	
J B DEWAR	58251	4/21/2014	1	523.83	WW/FUEL LINE REPAIRS
JBDEWAR	58251	4/21/2014	1		WW/505 GLS DIESEL FUEL 3/12/14
JBDEWAR	58251	4/21/2014	1		FD/230 GLS DIESEL FUEL 3/26/14
J B DEWAR	58251	4/21/2014	1		WW/380 GLS DIESEL FUEL 3/26/14
J B DEWAR	58251	4/21/2014	1		F&R/160 GLS GASOLINE 3/26/14
J B DEWAR	58251	4/21/2014	1		F&R/GASOLINE 4/9/14
J B DEWAR	58360	4/30/2014	1		FD/DIESEL FUEL 4/9/14
J B DEWAR	58360	4/30/2014	1		WW/DIESEL FUEL 4/9/14
J B DEWAR	58395	4/30/2014	1		FD/110 GLS GASOLINE & 230 GLS DIESEL FUEL 4/23/14
J B DEWAR	58395	4/30/2014	1	,	WW/375 GLS DIESEL FUEL 4/23/14
J B DEWAR	58395	4/30/2014	1_	1,410.19 13,425.62	F&R/250 GLS GASOLINE 4/23/14
JOHN DEERE	58116	4/1/2014	1	246.00	F&R/MAINT & REPAIR VEHICLES
JOHN DEERE FINANCIAL	58115	4/1/2014	1	522.49	F&R/MONTHLY PYMT COMPACT UTILITY TRACTOR APR '14

_

VENDOR NAME	CHECK NUMBER	CHECK DATE	LINE NO.	LINE AMOUNT	LINE DESCRIPTION
JOSLYN ADULT RECREATION CENTER	58338	4/29/2014	1	300.00	ADM/SECURITY DEP FOR CWEA CONF 7/18 - 7/19/14
KANTOR, MARK	58322	4/24/2014	1	50.00	RC/REBATE NON-POTABLE WATER TANK
KESSA LISH	58189	4/16/2014	1	100.00	WD/REFUND CUST DEPOSIT - ACCT NEVER STARTED
KOESLAG, MICHAEL	58323	4/24/2014	1	50.00	RC/REBATE NON-POTABLE WATER TANK
LACOMBE, AIMEE	58198	4/16/2014	1	154.48	WD/CUSTOMER REFUND
LAHR ELECTRIC MOTORS	58136	4/10/2014	1	2,499.59	WW/REBUILD AND REWIND THE EFF PUMP #2
LANDGREEN, MARK & CHRIS	58324	4/24/2014	1	50.00	RC/REBATE NON-POTABLE WATER TANK
LEE, CYNTHIA	58252	4/21/2014	1	100.00	RC/REBATE REPLACE (2) 1.6 GL TLTS W/ 1.28 GL TLTS
LIEBERT CASSIDY WHITMORE	58361	4/30/2014	1	2,961.10	ADM/LEGAL FEES
LIGHTHOUSE AUTOMATION, INC.	58137	4/10/2014	1	945.00	WD/SET UP NEW SERVER FOR WIN 911 ALARM SYSTEM
LIGHTHOUSE LITHO LIGHTHOUSE LITHO LIGHTHOUSE LITHO	58117 58298 58298	4/1/2014 4/22/2014 4/22/2014	1	244.25	PR/SIGNS FOR FISCALINI RANCH ADM/BUSINESS CARDS FOR 5 DIRECTORS ADM/BUSINESS CARDS FOR 2 EMPLOYEES
LOGANBILL, THOMAS AND SUSAN	58253	4/21/2014	1	200.00	RC/REBATE LOW FLOW WASHING MACHINE
LOPEZ, MORTIMER dba LOPEZ, MORTIMER dba	58364 58364	4/30/2014 4/30/2014			F&R/INSTALL NEW ALL-O-MATIC AC/DC SLIDE GATE WD/INSTALL NEW ALL-O-MATCK AC/DC SLIDE GATE
LORD, TERI	58325	4/24/2014	1	50.00	RC/REBATE NON-POTABLE WATER TANK
MAR, SHIRLEY	58254	4/21/2014	1	100.00	RC/REBATE REPLACE (2) 1.6 GL TLTS W/ 1.28 GL TLTS
MARSHALL, DAVID	58255	4/21/2014	1	200.00	RC/REBATE LOW FLOW WASHING MACHINE
MARTIN, JEANNE	58200	4/16/2014	1	42.82	WD/CUSTOMER REFUND
MATZNER, EVAN	58256	4/21/2014	1	200.00	RC/REBATE LOW FLOW WASHING MACHINE
MCDOWELL, CHERYL MCDOWELL, CHERYL	58326 58326	4/24/2014 4/24/2014			RC/REBATE NON-POTABLE WATER TANK RC/REBATE NON-POTABLE WATER TANK
MCLAUGHLIN, JOHN	58199	4/16/2014	1	92.73	WD/CUSTOMER REFUND
MCMASTER-CARR SUPPLY CO MCMASTER-CARR SUPPLY CO MCMASTER-CARR SUPPLY CO	58138 58138 58258	4/10/2014 4/10/2014 4/21/2014	2	403.19	WW/FUSES FOR SCREW PRESS WW/CABLE TIES/ALLEN HEAD SOCKETS/PIPE VISE WD/SPECIAL SCISSORS
MCPHERSON, JIM	58259	4/21/2014	1	200.00	RC/REBATE LOW FLOW WASHING MACHINE
MEDSTOP URGENT CARE MEDSTOP URGENT CARE	58139 58362	4/10/2014 4/30/2014			ADM/PRE-EMPLOYMENT PHYSICAL ADM/PRE-EMPLOYMENT PHYSICAL

VENDOR NAME	CHECK NUMBER	CHECK DATE	LINE NO.	LINE AMOUNT	LINE DESCRIPTION
MENDOZA, CARLOS	58118	4/1/2014	1	22.50	F&R/MONTHLY CELLULAR PHONE SERVICE REIMB APR 2014
MENDOZA, CARLOS	58118	4/1/2014		22.50	ADM/MONTHLY CELLULAR PHONE SERVICE REIMB APR 2014
				45.00	
MENDOZA, TITO	58327	4/24/2014	1	50.00	RC/REBATE NON-POTABLE WATER TANK
MERRELL, RHONDA	58260	4/21/2014	1	200.00	RC/REBATE LOW FLOW WASHING MACHINE
MES - CALIFORNIA	58300	4/22/2014	1	1,404.38	FD/FIREFIGHTING SHIELD/GLOVES/BOOTS
MES - CALIFORNIA	58300	4/22/2014	1_	1,063.28 2,467.66	FD/FIREFIGHTING GLOVES
MILBRATH, BRUCE/JOAN	58201	4/16/2014	1	96.61	WD/CUSTOMER REFUND
MILLER DRILLING COMPANY	58363	4/30/2014	1	2,190.00	WD/PULL AND EVALUATE SR3
MILLER, MARK	58119	4/1/2014			FD/MONTHLY CELLULAR PHONE SERVICE REIMB APR 2014
MILLER, MARK	58125	4/1/2014	1_	217.06 262.06	FD/REIMB TRVL EXP CFPI - BUELLTON 3/12-3/14
MINER'S ACE HARDWARE	58261	4/21/2014			F&R/MAINT & REPAIR VET'S HAL - COMBO REEL
MINER'S ACE HARDWARE	58396	4/30/2014			F&R/DEPT OPERATING EXPENSES
MINER'S ACE HARDWARE	58396	4/30/2014			F&R/MAINT & REPAIR VET'S HALL
MINER'S ACE HARDWARE	58396	4/30/2014	1_		F&R/MAINT & REPAIR BUILDINGS
				292.81	
MISSION LINEN SUPPLY	58291	4/22/2014	1	602.70	WW/LINEN SERVICE FEB/MAR 2014
MISSION LINEN SUPPLY	58291	4/22/2014			WD/LINEN SERVICE FEB/MAR 2014 & SHIRTS & CAPS
MISSION LINEN SUPPLY	58291	4/22/2014		•	ADM/SHIRTS FOR OFFICE AND AMANDA RICE
MISSION LINEN SUPPLY	58291	4/22/2014			WW/CAPS FOR WASTEWATER
			_	2,033.73	
MULLIN, HUGH	58262	4/21/2014	1	50.00	RC/REBATE REPLACE 1.6 GL TOILET WITH 1.28 GL TLT
McKARNEY, NANCY	58257	4/21/2014	1	946.00	RC/DOOR HANGERS AND TABLE TENTS
McKARNEY, NANCY	58299	4/22/2014	1	258.00	RC/1000 DOOR HANGERS RE DROUGHT
			-	1,204.00	
NANNI, LYN H	58202	4/16/2014	1	17.34	WD/CUSTOMER REFUND
NAPA AUTO PARTS	58263	4/21/2014	1	35.98	WW/MAINT & REPAIR TREATMENT
NAPA AUTO PARTS	58263	4/21/2014	1	16.53	FD/HALOGEN LAMP
NAPA AUTO PARTS	58263	4/21/2014	1	290.17	WW/MAINT & REPAIR TREATMENT
NAPA AUTO PARTS	58263	4/21/2014	1	128.96	WW/DEPARTMENT OPERATING EXPENSES
NAPA AUTO PARTS	58263	4/21/2014	1	28.47	FD/AIR AND OIL FILTERS
NAPA AUTO PARTS	58263	4/21/2014	1	185.05	WW/MAINT & REPAIR TREATMENT
NAPA AUTO PARTS	58263	4/21/2014	1	9.22	FD/BERRYMAN CARB CLEANER
NAPA AUTO PARTS	58263	4/21/2014	1	8.58	FD/CHAIN CABLE LUBE
NAPA AUTO PARTS	58263	4/21/2014	1	45.22	F&R/REPAIR HYDRAULIC LINE - TRACTOR
NAPA AUTO PARTS	58263	4/21/2014	1	20.93	FD/GREASE GUN AND FITTING AND CART
NAPA AUTO PARTS	58263	4/21/2014			F&R/HYDRAULIC OIL FOR TRACTORS
NAPA AUTO PARTS	58263	4/21/2014			F&R/OIL
NAPA AUTO PARTS	58263	4/21/2014			FD/MAINT & REPAIR VEHICLES COOLANT
NAPA AUTO PARTS	58263	4/21/2014			F&R/OIL
NAPA AUTO PARTS	58263	4/21/2014			F&R/FLOOR SWEEP
NAPA AUTO PARTS	58263	4/21/2014			F&R/MAINT & REPAIR NON-LIC VEHICLES
			· <u> </u>	1,211.20	
NATHANSON, ALISA	58264	4/21/2014	1	200.00	RC/REBATE LOW FLOW WASHING MACHINE

_

CAMBRIA COMMUNITY SERVICES DISTRICT EXPENDITURE REPORT FOR THE MONTH OF APRIL 2014

VENDOR NAME	CHECK NUMBER	CHECK DATE	LINE NO.	LINE AMOUNT	LINE DESCRIPTION
NATIONAL METER & AUTOMATION	58292	4/22/2014			WD/2" BRONZE METERBODY / TRANSMITTER FOR 2" METER
NOBLE SAW, INC.	58301	4/22/2014	1	430.92	F&R/LIGHTWEIGHT 1" WATER PUMP
NOBLE SAW, INC.	58397	4/30/2014	1_	31.27	F&R/TRIMMER HEAD, SEMI-MATIC
				462.19	_
NORTH COAST ENGINEERING	58265	4/21/2014	1	261.00	WW/ADDT'L DESIGN TASKS SR4 SEWER LINES
PACIFIC GAS & ELECTRIC	58209	4/17/2014		•	WD/ELECTRIC SERVICE 2/28/14 - 3/30/14
PACIFIC GAS & ELECTRIC	58209	4/17/2014		,	F&R/EAST VIL/WEST VIL/STREET LIGHTING MAR 2014
PACIFIC GAS & ELECTRIC	58209	4/17/2014	2		F&R/ ELECTRIC SERVICE VET'S HALL MARCH 2014
PACIFIC GAS & ELECTRIC	58209	4/17/2014			FD/ELECTRIC SERVICE BURTON DR MARCH 2014
PACIFIC GAS & ELECTRIC	58209	4/17/2014			ADM/ELECTRIC SVC ADMIN OFFICE MARCH 2014
PACIFIC GAS & ELECTRIC	58209	4/17/2014			ADM/ELECTRIC SVC RADIO SHACK MARCH 2014
PACIFIC GAS & ELECTRIC	58209	4/17/2014		•	WW/ELECTRIC SERVICE 3/6/14 - 4/3/14
PACIFIC GAS & ELECTRIC PACIFIC GAS & ELECTRIC	58209	4/17/2014			ADM/ELEC SVC 1316 TAMSEN #203 A/C# 6140 MAR 2014
	58209	4/17/2014	1 1		WD/ELEC SVC SR CRK WELL PUMP MARCH 2014
PACIFIC GAS & ELECTRIC	58209	4/17/2014	'-	18,079.49	_WW/ELEC SVC 990 SS CRK RD A/G# 4084 MAR 2014
PALMER, KATHY	58328	4/24/2014	1	50.00	RC/REBATE NON-POTABLE WATER TANK
PARADISE COMMUNICATIONS	58365	4/30/2014	1	1,754.50	WW/REPAIRS ON PHONE SYST AT WW PLANT
PARFETT, THELMA	58266	4/21/2014	1	75.00	RC/REBATE REPLACE 3.0 GL TOILET WITH 1.28 GL TLT
PASO PRINTERS	58190	4/16/2014	1	205.20	ADM/500 E-PART PURCHASE ORDER FORMS
PEARSON, DAVID	58203	4/16/2014	1	146.49	WD/CUSTOMER REFUND
PHOENIX CIVIL ENGINEERING, INC PHOENIX CIVIL ENGINEERING, INC	58140 58366	4/10/2014 4/30/2014			WW/PROF SVCS RE SWRCB SETTLEMENT AGREEMENT WW/ENGINEERING CALCULATIONS FOR LIFT STA B PUMPS
PHOENIX CIVIL ENGINEERING, INC	56500	4/30/2014	'-	1,860.00	
PICTURE IT FRAMED	58367	4/30/2014	1	67.16	ADM/FRAME FOR PROCLAMATION
PITNEY BOWES CREDIT- PBCC	58141	4/10/2014	1	135.99	ADM/QUARTERLY LEASE MAILING EQUIP 1/1/14-3/31/14
PITNEY BOWES PURCH POWER	58142	4/10/2014	1	20.99	ADM/BAL DUE ON POSTAGE DOWNLOAD 2/20/14
PITNEY BOWES, INC.	58368	4/30/2014	1	65.78	ADM/RED INK CARTRIDGES FOR POSTAGE MACHINE
POTTER PLUMBING, INC	58369	4/30/2014	1	2,340.00	WD/INSTALL NON-POTABLE WTR TANK @ FIRE DEPT.
PROCARE JANITORIAL SUPPLY	58120	4/1/2014	1	135.93	ADM/MAINT & REPAIR BUILDINGS
PROCTOR, DONNA	58267	4/21/2014	1	200.00	RC/REBATE LOW FLOW WASHING MACHINE
QUILL CORP	58126	4/1/2014	1	197.80	ADM/PRINTER TONER
QUILL CORP	58126	4/1/2014			ADM/OFFICE SUPPLIES 03/07/14
QUILL CORP	58126	4/1/2014			ADM/OFFICE SUPPLIES 03/07/14
QUILL CORP	58126	4/1/2014			WW/OFFICE SUPPLIES 03/10/14
QUILL CORP	58126	4/1/2014			ADM/OFFICE SUPPLIES 03/10/14
QUILL CORP	58126	4/1/2014			F&R/OFFICE SUPPLIES 03/11/14
QUILL CORP	58126	4/1/2014			ADM/OFFICE SUPPLIES 3/12/13
QUILL CORP	58126	4/1/2014		-	F&R/OFFICE SUPPLIES 03/11/14
QUILL CORP	58126	4/1/2014			WD/MICROSOFT WINDOWS SERVER 2008
QUILL CORP	58126	4/1/2014	1	168.48	ADM/VERSADATER
Continued Next Page					

VENDOR NAME	CHECK NUMBER	CHECK DATE	LINE NO.	LINE AMOUNT	LINE DESCRIPTION
Continued From Previous Page					
QUILL CORP	58126	4/1/2014	1	54.17	ADM/OFFICE SUPPLIES 10 YEAR DATE STAMP
QUILL CORP	58126	4/1/2014	1	430.28	ADM/BINDERS AND DIVIDERS FOR BOARD MEETING
QUILL CORP	58126	4/1/2014	1		WD/OFFICE SUPPLIES 02/19/14
QUILL CORP	58126	4/1/2014	1		ADM/OFFICE SUPPLIES 02/25/14
QUILE COM	50120	4/1/2014	'-		
				2,736.36	
	504.40	4/40/0044		040.40	
RAIN FOR RENT	58143	4/10/2014	1		WD/NON-POTABLE TANK RENTAL 2/14-3/13/14
RAIN FOR RENT	58370	4/30/2014	1_		_WD/RENTAL RAIN FOR RENT TANK SR4 3/14 - 4/10/14
				1,636.80	
RETIREES-FIRE		4/16/2014	1	2,142.11	FD/MONTHLY HEALTH INSUR PREMIUM REIMB FOR MAY '14
RETIREES-FACILITIES & RESOURCES		4/16/2014	1	1,277.40	F&R/MONTHLY HEALTH INSUR PREMIUM REIMB FOR MAY '14
RETIREES-ADMINISTRATION		4/16/2014	1	4.984.51	ADM/MONTHLY HEALTH INSUR PREMIUM REIMB FOR MAY '14
RETIREES-WATER		4/16/2014	1		WD/MONTHLY HEALTH INSUR PREMIUM REIMB FOR MAY '14
RETIREES-WASTEWATER		4/16/2014	1	,	WW/MONTHLY HEALTH INSUR PREMIUM REIMB FOR MAY '14
		4/10/2014	'-	14,192.24	
				14,192.24	
	50000	4/22/2014	4	2 295 00	
RITTERBUSH REPAIR SERVICE	58293	4/22/2014	1	2,285.00	FD/MAINT & REPAIR ENGINE #5791 AND 5797
ROBERTS, KEN AND MARGOL	58268	4/21/2014	1	200.00	RC/REBATE LOW FLOW WASHING MACHINE
ROGALL, STEVEN	58330	4/24/2014	1	50.00	RC/REBATE NON-PORTABLE WATER TANK
ROGERS, DUANE	58329	4/24/2014	1	50.00	RG/REBATE NON-POTABLE WATER TANK
ROLLINS, JUDY	58383	4/30/2014	1	2,350.00	ADM/TEMP HOUSING JUNE 2014
ROLLINS, JUDY	58383	4/30/2014	2	2,500.00	ADM/SECURITY DEPOSIT
				4,850.00	
				.,	
ROUX ASSOCIATES, INC.	58372	4/30/2014	1	9 599 63	WD/GEO-HYDROLOGICAL SVCS FOR SR1 & SR3
1000X/100001/1120, 110.	00072	4/00/2014		0,000.00	
RYBURN, LINDA	59221	4/24/2014	1	50.00	RC/REBATE NON-POTABLE WATER TANK
RTBORN, LINDA	58331	4/24/2014	I	50.00	RU/REDATE NUN-FUTADLE WATER TANK
	50004	4/40/0044		00.04	
SALIN, ROBIN	58204	4/16/2014	1	30.21	WD/CUSTOMER REFUND
SAN LUIS SECURITY SYSTEMS	58398	4/30/2014	1	126.00	ADM/SECURITY SYSTEM 1316 TAMSEN JUNE - AUGUST 2014
SAVAGE, PAUL & JEANNE	58332	4/24/2014	1	50.00	RC/REBATE NON-POTABLE WATER TANK
SCOTT O'BRIEN FIRE SAFETY	58373	4/30/2014	1	146.50	F&R/FIRE EXTINGUISHER INSPECTIONS AND SERVICE
SEAWIDE MARINE DISTRIBUTION	58269	4/21/2014	1	515.98	FD/4 MW4 WATERPROOF VHF RADIOS
SHUBERT, NEAL	58333	4/24/2014	1	50.00	RC/REBATE NON-POTABLE WATER TANK
••••••			•	00.00	
SHULTZ, PAT	58334	4/24/2014	1	50.00	RC/REBATE NON-POTABLE WATER TANK
SHOE12, 1 AT	00004	4/24/2014	1	50.00	
	E0070	1/04/004 4	4	100.04	
SLO COUNTY ASSESSOR	58270	4/21/2014	1		FD/DATA DUMP REQUEST FOR CAMBRIA PARCELS
SLO COUNTY ASSESSOR	58270	4/21/2014	2		WD/DATA DUMP REQUEST FOR CAMBRIA PARCELS
SLO COUNTY ASSESSOR	58270	4/21/2014	3_	136.33	WW/DATA DUMP REQUEST FOR CAMBRIA PARCELS
			_	409.00	
SLO COUNTY NEWSPAPERS	58374	4/30/2014	1	100.00	WW/RECRUITMENT SENIOR WASTEWATER
SLO COUNTY NEWSPAPERS	58374	4/30/2014	1		ADM/RECRUITMENT EXECUTIVE
SLO COUNTY NEWSPAPERS	58374	4/30/2014	1		WW/RECRUITMENT SENIOR WATEWATER
	00074	1,00/2014	'-	596.00	
				590.00	

VENDOR NAME	CHECK NUMBER	CHECK DATE	LINE NO.	LINE AMOUNT	LINE DESCRIPTION
SMYTH, NORMAN	58271	4/21/2014	1	75.24	FD/10X10 QUIK SHADE CANOPY FOR CERT
SMYTH, NORMAN	58335	4/24/2014	1_		RC/REBATE NON-POTABLE WATER TANK
				125.24	
SNODGRASS, ESTLE	58336	4/24/2014	1	50.00	RC/REBATE NON-POTABLE WATER TANK
STATE OF CAL - DEPT PUB HLT	58272	4/21/2014	1	90.00	WD/WATER TREATMENT LICENSE RENEWAL J. BUHL
STATE OF CAL/DPT PUB HLTH	58145	4/10/2014	1	3,468.80	WD/WATER SYSTEM FEES - SYS #4010014 7/1-12/31/13
STATE OF CALIFORNIA	58294	4/22/2014	1	49.00	ADM/FINGERPRINT PROCESSING
TALLEY, GARY	58273	4/21/2014	1	50.00	RC/REBATE REPLACE 1.6 GL TOILET WITH 1.28 GL TLT
TEMPLETON UNIFORMS	58274	4/21/2014	1	110.13	FD/NOMEX PANTS FOR B. SHANK
TERRAIN	58375	4/30/2014	1	3 300 00	WD/SURVEYING AND ASSISTANCE FOR FLAG LOT INVSTGTNS
TERRAIN	58399	4/30/2014	1	-,	WD/SURVEYING SVCS & ASST RE WELLS @ SS CAMPGROUND
				4,461.50	-
TGP WEST, INC.	58275	4/21/2014	1	2.306.31	WD/WORK DONE AT FILTRONICS PLANT
THE BLUEPRINTER	58226	4/21/2014	1		ADM/ENVELOPES
THE BLUEPRINTER THE BLUEPRINTER	58226 58226	4/21/2014 4/21/2014	2 3		WD/ENVELOPES WW/ENVELOPES
	50220	4/21/2014	3_	1,935.02	
THE DOCUTEAM	58212	4/17/2014	1	351.31	ADM/DOCUMENT STORAGE AND RETRIEVAL MARCH 2014
THE GAS COMPANY	58208	4/17/2014	1		FD/GAS SVC 2850 BURTON DR 17842700134 MAR 2014
THE GAS COMPANY	58208	4/17/2014	1		ADM/GAS SERVICE TAMSEN #203 19311540926 MAR 2014
THE GAS COMPANY THE GAS COMPANY	58208 58208	4/17/2014 4/17/2014	1 1		F&R/GAS SVC VETERAN'S HALL 13851540008 MAR 2014 ADM/GAS SVC 1316 TAMSEN #201 18891540108 FEB 2014
THE GAS COMPANY	58208	4/17/2014	1		FD/GAS SVC 5490 HEATH LN 09031491005 MAR 2015
THE GAS COMPANY	58208	4/17/2014	1		WW/GAS SVC 5500 HEATH LN 09031491005 MAR 2014
THE GAS COMPANY	58208	4/17/2014	1		WW/GAS SVC 5500 HEATH LN #B 09241491001 MAR 2014
			_	534.63	
THOMAS S. GRAY	58219	4/17/2014	1	2,075.00	WD/CONSULTING SERVICES PUBLIC INFORMATION
THOMPSON, MICHAEL	58276	4/21/2014	1	225.00	ADM/REIMBURSE BUSINESS MEETING EXPENSES MARCH 2014
UNITED RENTALS (NA) INC.	58121	4/1/2014	1	1,611.43	F&R/VIBRATING IMPACT PLATE FOR TRAIL MAINTENANCE
UNITED RENTALS (NA) INC.	58376	4/30/2014	1_	236.88	WD/5 SQUARE SHOVELS, 5 ROUND SHOVELS
				1,848.31	
USA BLUE BOOK	58122	4/1/2014	1	426.90	WW/PLUMBING SUPPLIES 3/11/14
USA BLUE BOOK	58146	4/10/2014	1	34.99	WD/MAINT & REPAIR SR-4
USA BLUE BOOK	58146	4/10/2014	1	238.65	WD/MAINT & REPAIR FIRE HYDRANTS
USA BLUE BOOK	58302	4/22/2014	1		WD/DEPT OPERATING EXPENSES
USA BLUE BOOK	58302	4/22/2014	1		WD/DEPT OPERATING EXPENSES
	58377	4/30/2014	1		
	58377	4/30/2014	1		
USA BLUE BOOK USA BLUE BOOK	58377 58377	4/30/2014 4/30/2014	2 1		WD/MAINT & REPAIR FIRE HYDRANT WD/DEPARTMENT OPERATING EXPENSE
USA BLUE BOOK USA BLUE BOOK	58377 58377	4/30/2014	1		WD/DEPARTMENT OPERATING EXPENSE WD/SIGN - "NON-POTABLE WATER"
	50577	7,00/2014	'-	1,730.64	
				.,	

VENDOR NAME	CHECK NUMBER	CHECK DATE	LINE NO.	LINE AMOUNT	LINE DESCRIPTION
VERIZON WIRELESS	58277	4/21/2014	1	98.80	FD/MONTHLY CELL PHONE SERVICE MARCH 2014
VERIZON WIRELESS	58277	4/21/2014	1		F&R/MONTHLY CELL PHONE SERVICE APRIL 2014
VERIZON WIRELESS	58277	4/21/2014	2		WD/MONTHLY CELL PHONE SERVICE APRIL 2014
VERIZON WIRELESS	58277	4/21/2014	3		WW/MONTHLY CELL PHONE SERVICE APRIL 2014
			_	180.58	-
VILLARREAL, RICHARD	58205	4/16/2014	1	28.46	WD/CUSTOMER REFUND
WALKER, REG	58279	4/21/2014	1	200.00	RC/REBATE LOW FLOW WASHING MACHINE
WALKER, WILLIAM	58400	4/30/2014	1	81.74	FD/REIMBURSE TRAVEL EXPENSE TO LANDFILL
WATTS, PAMELA/JAMES	58206	4/16/2014	1	96.61	WD/CUSTOMER REFUND
WEINMEISTER, KENT	58280	4/21/2014	1	200.00	RC/REBATE LOW FLOW WASHING MACHINE
WHITTINGTON, JAMES	58281	4/21/2014	1	50.00	RC/REBATE REPLACE 1.6 GL TOILET WITH 1.28 GL TLT
WILLIAMS, PATRICIA	58282	4/21/2014	1	200.00	RC/REBATE LOW FLOW WASHING MACHINE
WINSOR CONSTRUCTION, INC.	58147	4/10/2014	1	70.31	WD/BASE II 3/3/14
WINSOR CONSTRUCTION, INC.	58147	4/10/2014	1	20.00	F&R/GREEN WASTE DISPOSAL 3/25/14
WINSOR CONSTRUCTION, INC.	58192	4/16/2014	1	1,393.77	RC/NON-POTABLE WATER 3/20/14-3/26/14
WINSOR CONSTRUCTION, INC.	58192	4/16/2014	1		RC/NON-POTABLE WATER DELIVERY 3/31/14-4/7/14
WINSOR CONSTRUCTION, INC.	58378	4/30/2014	1_	1,505.02 3,697.23	RC/NON-POTABLE WATER DELIVERY 4/8 - 4/15/14
WOOD, JERRY	58337	4/24/2014	1_	50.00	RC/REBATE NON-POTABLE WATER TANK
Accounts P	Payable Vend	or Subtotal	=	732,385.57	- -
AFLAC (AMER FAM LIFE INS)	3655	4/11/2014	1	291.91	VOLUNTARY INS-PRETAX
AFLAC (AMER FAM LIFE INS)	3655	4/11/2014	1		VOLUNTARY INS-PRETAX
AFLAC (AMER FAM LIFE INS)	3671	4/25/2014	1	199.46	VOLUNTARY INS-PRETAX
AFLAC (AMER FAM LIFE INS)	3671	4/25/2014	1_	35.62 575.35	VOLUNTARY INS-PRETAX
AMERITAS	3682	4/30/2014	1	2,561.90	DENTAL INSURANCE-YER
AMERITAS	3682	4/30/2014	2	(59.89)	DENTAL INSURANCE-YER
AMERITAS	3682	4/30/2014	1_	376.07 2,878.08	DENTAL INSURANCE-YER
CAMBRIA COMMUNITY SERVICES DIS	3656	4/11/2014	1	1,150.00	MEDICAL REIMBURSEMENT
CAMBRIA COMMUNITY SERVICES DIS	3656	4/11/2014	2		MEDICAL REIMBURSEMENT
CAMBRIA COMMUNITY SERVICES DIS	3656	4/11/2014	3		MEDICAL REIMBURSEMENT
CAMBRIA COMMUNITY SERVICES DIS	3656	4/11/2014	4		MEDICAL REIMBURSEMENT
CAMBRIA COMMUNITY SERVICES DIS	3656	4/11/2014	5		
CAMBRIA COMMUNITY SERVICES DIS	3656	4/11/2014	6		
CAMBRIA COMMUNITY SERVICES DIS	3672	4/25/2014	1		
CAMBRIA COMMUNITY SERVICES DIS CAMBRIA COMMUNITY SERVICES DIS	3672	4/25/2014	2		MEDICAL REIMBURSEMENT
CAMBRIA COMMUNITY SERVICES DIS	3672 3672	4/25/2014 4/25/2014	3 4		MEDICAL REIMBURSEMENT MEDICAL REIMBURSEMENT
CAMBRIA COMMUNITY SERVICES DIS	3672	4/25/2014	4 5		MEDICAL REIMBURSEMENT
CAMBRIA COMMUNITY SERVICES DIS	3672	4/25/2014	6_		
CAMBRIA FIRE FIGHTERS LOCAL 46	3658	4/11/2014	1		DUES-FIRE IAFF
CAMBRIA FIRE FIGHTERS LOCAL 46	3675	4/25/2014	1_	240.00 480.00	DUES-FIRE IAFF

VENDOR NAME	CHECK NUMBER	CHECK DATE	LINE NO.	LINE AMOUNT	LINE DESCRIPTION
CAMBRIA FIREFIGHTERS ASSN	3674	4/25/2014	1		RESERVE FIREFTR DUES
			-		
EMPLOYMENT DEVELOPMENT DP	3657	4/11/2014	1	2,791.52	STATE INCOME TAX
EMPLOYMENT DEVELOPMENT DP	3657	4/11/2014	1	767.22	STATE INCOME TAX
EMPLOYMENT DEVELOPMENT DP	3673	4/25/2014	1	2,862.43	STATE INCOME TAX
EMPLOYMENT DEVELOPMENT DP	3673	4/25/2014	1_	842.52	STATE INCOME TAX
				7,263.69	
	0050				
H.O.BDIRECT DEPOSIT	3659	4/11/2014	1	•	
H.O.BDIRECT DEPOSIT	3659	4/11/2014	1	•	
H.O.BDIRECT DEPOSIT	3676	4/25/2014	1	•	
H.O.BDIRECT DEPOSIT	3676	4/25/2014	'-	49,299.18	DIRECT DEPOSIT FLAT
				102,343.13	
ICMA-VNTGPT TRSFR AGT 457	3661	4/11/2014	1	2,079.12	457 DEF COMP-INDIV
ICMA-VNTGPT TRSFR AGT 457	3661	4/11/2014	1	902.89	457 DEF COMP-INDIV
ICMA-VNTGPT TRSFR AGT 457	3678	4/25/2014	1	2,079.12	457 DEF COMP-INDIV
ICMA-VNTGPT TRSFR AGT 457	3678	4/25/2014	1_	902.89	_457 DEF COMP-INDIV
				5,964.02	-
IRS/FEDERAL PARYOLL TAXES	3660	4/11/2014	1		
IRS/FEDERAL PARYOLL TAXES	3660	4/11/2014	1		
IRS/FEDERAL PARYOLL TAXES	3660	4/11/2014	1	,	
IRS/FEDERAL PARYOLL TAXES IRS/FEDERAL PARYOLL TAXES	3677 3677	4/25/2014 4/25/2014	1	•	FEDERAL INCOME TAX FEDERAL INCOME TAX
IRS/FEDERAL PARTOLL TAXES	3677	4/25/2014	1	•	FEDERAL INCOME TAX
IRS/FEDERAL FARTOLL TAXES	3077	4/23/2014	'-	41,282.31	
				+1,202.01	
LINCOLN FINANCIAL GROUP	3683	4/30/2014	1	183.62	LIFE INSURANCE
LINCOLN FINANCIAL GROUP	3683	4/30/2014	2	(3.79)	LIFE INSURANCE
LINCOLN FINANCIAL GROUP	3683	4/30/2014	3_	(0.93)	LIFE INSURANCE
				178.90	_
PERS HEALTH BENEFIT SERV	3684	4/30/2014	1	10 122 60	MEDICAL INSURANCE-YER
PERS HEALTH BENEFIT SERV	3684	4/30/2014	1 2	•	MEDICAL INSURANCE-YER
PERS HEALTH BENEFIT SERV	3684	4/30/2014	3) MEDICAL INSURANCE-YER
PERS HEALTH BENEFIT SERV	3684	4/30/2014	4	· · · ·) MEDICAL INSURANCE-YER
PERS HEALTH BENEFIT SERV	3684	4/30/2014	5	()	MEDICAL INSURANCE-YER
PERS HEALTH BENEFIT SERV	3684	4/30/2014	6) MEDICAL INSURANCE-YER
PERS HEALTH BENEFIT SERV	3684	4/30/2014	7	, ,	MEDICAL INSURANCE-YER
PERS HEALTH BENEFIT SERV	3684	4/30/2014	8		MEDICAL INSURANCE-YER
PERS HEALTH BENEFIT SERV	3684	4/30/2014	9		MEDICAL INSURANCE-YER
PERS HEALTH BENEFIT SERV	3684	4/30/2014	10		MEDICAL INSURANCE-YER
PERS HEALTH BENEFIT SERV	3684	4/30/2014	11		MEDICAL INSURANCE-YER
PERS HEALTH BENEFIT SERV	3684	4/30/2014	12	714.00	MEDICAL INSURANCE-YER
PERS HEALTH BENEFIT SERV	3684	4/30/2014	13	70.24	MEDICAL INSURANCE-YER
PERS HEALTH BENEFIT SERV	3684	4/30/2014	1	5,846.21	MEDICAL INSURANCE-YER
			_	29,324.92	_
	0000	1/14/0044	4	(0.00)	
PERS RETIREMENT SYSTEM	3662	4/11/2014	1	· · ·	PERS PAYROLL REMITTANCE
PERS RETIREMENT SYSTEM	3662	4/11/2014	2		PERS PAYROLL REMITTANCE
PERS RETIREMENT SYSTEM PERS RETIREMENT SYSTEM	3679 3670	4/25/2014 4/25/2014	1 2		PERS PAYROLL REMITTANCE
I LNO NETINEIVIENT OTOTEIVI	3679	4/20/2014	∠ _	48,360.65	_PERS PAYROLL REMITTANCE
				-0,000.00	
SEIU LOCAL 620	3663	4/11/2014	1	297.77	SEIU UNION DUES
SEIU LOCAL 620	3680	4/25/2014	1		SEIU UNION DUES
			_	595.54	-

VENDOR NAME	CHECK NUMBER	CHECK DATE	LINE NO.	LINE AMOUNT	LINE DESCRIPTION
VARIABLE ANNUITY LIFE (VALIC)	3664	4/11/2014	1	50.00	DEFERRED COMP -VALIC
VARIABLE ANNUITY LIFE (VALIC)	3681	4/25/2014	1	50.00	DEFERRED COMP -VALIC
			_	100.00	
Payroll Payable Vendor Subtotal					-
	RE				
Accounts Payable Vendor Subtotal				732,385.57	
Payroll Pa	yable Vendo	r Subtotal	_	244,123.90	
TOTAL DISBUR	SEMENTS FO	OR APRIL, 20	014	976,509.47	-



ADDENDA TO MONTHLY EXPENDITURE REPORT

DEPARTMENT CODES			
FD	Fire Department		
F&R	Facilities and Resources		
ADM	Administration		
RC	Resource Conservation		
WD	Water Department		
WW	Wastewater Department		
PR	Parks & Recreation		

CAMBRIA COMMUNITY SERVICES DISTRICT BOARD OF DIRECTORS SPECIAL MEETING MINUTES THURSDAY, APRIL 17, 2014, 4:00 PM

AGENDA ITEM	DISCUSSION OR ACTION
1A. CALL TO ORDER	President Bahringer called the Special meeting to
	order at 4:02 PM.
1B. PLEDGE OF ALLEGIANCE	President Bahringer led the pledge of allegiance.
1C. ESTABLISHMENT OF QUORUM	President Bahringer Present
	Vice President Robinette Present
	Director Thompson Present Director Clift Present
	Director Rice Present
	Staff Present: General Manager Jerry Gruber,
	District Engineer Bob Gresens, Administrative
	Services Officer Monique Madrid
	l
2. SPECIAL MEETING BUSINESS	
	General Manager Jerry Gruber introduced Mari
2A. Presentation by CDM Smith Regarding	Garza-Bird of CDM Smith. Ms. Garza-Bird
Status of Emergency Water Supply Project.	provided a Power Point presentation to the Board
	and the public.
2B. Questions and Answers: Members of the	
Public Will Be Asked to Submit Written Questions	A break was taken to allow the public to submit
Regarding the Emergency Water Supply Project for Response by CDM	written questions.
Response by CDIVI	President Bahringer reconvened the meeting at
2C Public Comment: Members of the Public	4:45 p.m.
wishing to Comment on the Emergency Water	
Supply Project May do so When Recognized by the	Mari Garza-Bird of CDM Smith read and answered
Board President. Comments will be limited to 3	numerous questions.
minutes per person.	
	Public Comment:
	Lou Blanck
	Tina Dickason
	Art Chapman Mahala Burtan
	Mahala Burton
	Mary Webb Jerry MacKinnon
	Board discussion followed:
	Director Rice commented that she is not against
	water and thought this was an emergency water
	project. She is concerned when she hears Sept. is
	optimistic and we don't have a backup plan. She

has no confidence because of no backup plan.
Questions:
Why building such a complex project when we
need water now.
Project question: In a drought why are we not
allowing the habitat to experience the natural consequence of the drought?
Questions to staff: Names and dates of who you
spoke with and when at the County. Who are the
contacts at the Coastal Commission and other
agencies?
This project will not provide water for this drought
Who is tracking grant funds that are available?
Director Thompson is concerned about the
urgency of the project and would like to press
forward quickly. Grant funds are available. Companies who handle these types of systems and
perhaps they could provide a demonstration. He
views this project as strictly an emergency project
to bring water to this community as soon as
possible.
Vice President Robinette: Thanked everyone for
their questions. This is a hard place to be. There
are no guarantees. Possibilities that we will have a
big El Nino but there is also a possibility of no El
Nino. We are hoping to turn this on in July. We need to be working on loans and other financial
support right now. Can we be helping by
attending meetings to help secure permits. People
here want a solution. We would like to come back
and look for alternatives in the future.
Director Clift: Concerned we started out with a
July 1 target date moved to August and then Sept.
Question to the Consultant is this due to work you
are doing or because of other agencies that are taking up time. Who are these other
agencies/people and how do we address these
people by name. Happy to call out obstructionists.
This is a Cambria project and we need to keep it
for Cambria not others. OES for Ca. Gov. will be
here tomorrow. We will ask what they can do to shorten the time of the permitting process. We
have an emergency and need to act like we have

		one. We need to put pressure on to move forward. We will be asking the Governor's Office for help. Be very careful about those who say let's make this regional.
4.	ADJOURN	President Bahringer adjourned the meeting at 6:17
		p.m.

CAMBRIA COMMUNITY SERVICES DISTRICT BOARD OF DIRECTORS SPECIAL MEETING MINUTES TUESDAY, APRIL 29, 2014 2:00 PM

AGENDA ITEM	DISCUSSION OR ACTION
1A. CALL TO ORDER	President Bahringer called the Special meeting to
	order at 3:03 PM.
1B. PLEDGE OF ALLEGIANCE	President Bahringer led the pledge of allegiance.
1C. ESTABLISHMENT OF QUORUM	President Bahringer Present
	Vice President Robinette Present
	Director Thompson Present
	Director Clift Present
	Director Rice Present
	Staff Present: General Manager Jerry Gruber,
	District Engineer Bob Gresens, Administrative
	Services Officer Monique Madrid
2. PUBLIC COMMENT	Public Comment:
	Mary Webb
3. SPECIAL MEETING BUSINES	Director Bahringer asked for Board discussion.
A. Consideration of Resolution 11-2014	
Authorizing the Cambria Community Services	Vice-President Robinette moved to adopt
District's Continuing Participation in the San Luis	Resolution 11-2014 authorizing the Cambria
Obispo County's Integrated Regional Water	Community Services District's Continuing
Management Program by Approving an Updated	Participation in the San Luis Obispo County's
Memorandum of Understanding.	Integrated Regional Water Management Program
	by Approving the Updated Memorandum of
	Understanding.
	Director Thompson seconded the motion.
	Motion passed unanimously
	Ayes-5, Nos-0, Absent-0.
4. ADJOURN	Public Comment: President Bahringer adjourned
	the meeting at 3:06 p.m.

CAMBRIA COMMUNITY SERVICES DISTRICT BOARD OF DIRECTORS REGULAR MEETING MINUTES THURSDAY, APRIL 24, 2014, 12:30 PM

	AGENDA ITEM	DISCUSSION OR ACTION
1A.	CALL TO ORDER	President Bahringer called the regular meeting to order at 12:31 PM.
1B.	PLEDGE OF ALLEGIANCE	President Bahringer led the pledge of allegiance.
1C.	ESTABLISHMENT OF QUORUM	President Bahringer Present
		Vice President Robinette Present
		Director Thompson Present
		Director Clift Present
		Director Rice Present
		Staff Present: Assistant District Counsel David
		Hirsch, District Engineer Bob Gresens,
		Administrative Services Officer Monique Madrid,
		Fire Chief Mark Miller.
		Director Clift arrived at 12:35 PM
1D.	REPORT FROM CLOSED SESSION	1D. Assistant District Counsel David Hirsch
		indicated that there was no closed at the last
		meeting
		Public Comment: None
2.	SPECIAL REPORTS	
	A. Sheriff's Department Report	No representative present
	B. Fire Department Report	Chief Miller presented the Fire Department
		Report.
		Public Comment:
		Jerry McKinnon
		Teri Lord
3.	ACKNOWLEDGEMENTS/PRESENTATIONS	None
4.	AGENDA REVIEW	Additions/Deletions: None
		Pres. Bahringer stated that he will be recusing
		himself from item 8B.
		Public Comment: None
5.	PUBLIC COMMENT	Public Comment:
		Ron Crummitt
		Jim Webb
		Elizabeth Bettenhausen
		Jeff Walters
		Lynne Harkins
		Daniel Kraycik
		John Terwilligeu
6.	MANAGER'S AND BOARD REPORTS	

A. GENERAL MANAGER'S REPORT	General Manager's report was accepted. Board requested that the Interim Finance Manager be present at the May meeting. Would like to hear about the revenues received monthly and any improvements she may suggest. District Engineer presented his report. NCE coordinated meeting with CUSD and water operations for the sewer connection on the school site at SR4. Provided tours of the WWTP for consultants interested in the RFP for the project in conjunction with the SWRCB settlement agreement. Rodeo Grounds project will require some paperwork and then can continue forward with the project. Meetings have been held for the Emergency Water Supply Project including CDM Smith with the County and Ad-Hoc Committee. Working on the schedule for this project. Workshop on April 13 with CDM Smith presenting on Emergency Water Supply Project. Prop 84 grant application due tomorrow. Meeting with the Governor's OES, County Emergency Services Manager Supervisor Gibson and other key agencies, CDPH. Public Comment: Elizabeth Bettenhausen Mary Webb Lynne Harkins
B. MEMBER AND COMMITTEE REPORTS	Public Comment: None
7. CONSENT AGENDA	
A. Consideration to Approve Expenditures for the Month of March 2014	Director Rice moved to accept the consent agenda.
B. Consideration to Approve Minutes of Board of Directors Special Meeting March 13, 2014 and Regular Meeting	Vice President Robinette seconded the motion. Motion passed unanimously. 5-Ayes, 0-Nos, Abstain-0.
March 27, 2014	PULLED CONSENT ITEMS: None
	Public Comment: None

6			04 Devid Himsels interaction 111
8.	٨	HEARINGS AND APPEALS Discussion and Consideration to Fix Water	8A. David Hirsch introduced the report.
	А.	and Wastewater Standby or Availability Charges as Provided in Government Code	President Bahringer opened the public hearing:
		Section 61124 (b) and Consideration to	Public Comment:
		Adopt Resolution 09-2014 Fixing Water	Mary Webb
		and Wastewater Standby Availability	
-			President Bahringer closed the public hearing.
		Charges for FY 2014/2015.	
	п	Dublic Uppring to Consider Decolution 10	Director Clift moved to adopt Resolution 09-2014
	В.	Public Hearing to Consider Resolution 10- 2014 Revising Enchanced Water	and Fix the CCSD Water and Wastewater Standby or Availability Charges.
		Conservation Measure, Restrictions on	or Availability charges.
		Use of Potable Water and Maximum Water Use Allotments.	Director Thompson seconded the motion.
			Roll Call Vote:
			Director Clift: Aye
			Director Thompson: Aye
			Director Rice: Aye
			Vice-President Robinette: Aye
			President Bahringer: Aye
			Motion passed unanimously.
			5-Ayes, 0-Nos, Abstain-0.
			8B. President Bahringer recused himself and left
			the building at 2:25 p.m.
			5 1
			Vice President Robinette called the meeting back
			to order at 2:37 p.m.
			Assistant District Counsel Hirsch introduced the
			item.
1			
			Director Robinette opened the public hearing:
1			Public Comment:
			Elizabeth Bettenhausen
1			Lynne Harkins
1			Richard Breen
1			John Terwilliger
			Board discussion followed.
			Vice-President Robinette closed the public hearing.
			Director Thompson moved to adopt resolution 10- 2014 with the following changes to the Maximum

			Water Use Allotments in Section B of Exhibit A :
			water use Anotherits in section B of Exhibit A :
			Commercial Uses. The maximum water use allotment for all commercial uses shall be 80% of the actual average monthly water usage measured during the same monthly billing periods for the previous three (3) years that were used preceding implementation of this Stage <u>3</u> Water Shortage Emergency Condition. In the event a commercial use has not previously had an EDU allocation determined, the general manager shall determine and assign the EDU allocation according to the criteria provided in <u>Title 8</u> of the CCSD Municipal Code, as subsequently amended or replaced Number 3 related to the allotment for Residential Uses will remain the same as in Exhibit A to Resolution 04 2014
			The proposed language to create a separate allotment for vacation rentals in Number 4 is deleted.
			Director Robinette seconded the vote
			Roll Call Vote:
			Director Thompson-Aye
			Vice-President Robinette-Aye
			Director Clift-Aye Director Rice-Aye
			Director Nice-Aye
			Motion passed unanimously
			Ayes- 4, Nos-0, Abstain-1 (Bahringer)
9.		REGULAR BUSINESS	
	Α.	Continued Discussion and Consideration of Time Extension for Higuera Commons, LLC	9A President Bahringer rejoined the meeting. Monique Madrid introduced the report.
		Intent to Serve Letter (formerly owned by	
		Pacific Western Bank (APN's: 024-191-013,	Public Comment: None
		024-191-062, and 024-191-063.	
	B.		Board discussion followed.
	C.	Discussion and Consideration of CDM Smith Contract—Task Order 2 and Board	Director Clift moved to place this item on the
		Direction Regarding Funding Sources for	agenda for next month. Ask the applicant to be in
L			agenda for none month in nore the applicant to be in

the Emergency Water Supply Project.	attendance. All intent to serve letters to be addressed as a separate item directly following this item. Director Thompson seconded the motion.
	Motion passed unanimously. Ayes-5, Nos-0, Abstain 0.
	9B Bob Gresens introduced the report.
	Public Comment: Karen Dean Elizabeth Bettenhausen Jeff Walters
	Board discussion followed.
	Director Clift moved to approve up to an additional \$919,686 from General Reserves to complete Task Order 3 subject to review of the final draft by staff and legal counsel. Staff is to start thinking about what to do as a back-up plan. No payments are to be made past Sept. 1.
	Director Thompson seconded the motion.
	Roll Call Vote: Director Clift-Aye Director Thompson -Aye Director Rice -Aye Vice President Robinette -Aye President Bahringer – Aye Motion Carried Unanimously Ayes - 5, No's – 0 Absent – 0.
10. PUBLIC COMMENT	Public Comment: None
11. FUTURE AGENDA ITEM(S)	Fracking item for consideration to adopt a resolution against it. Check with County regarding CCSD influence for Flood mapping updates.

CCSD Minutes Page 6 April 24, 2014

12.	ADJOURN	President Bahringer adjourned the meeting at
		5:49 p.m.

CAMBRIA COMMUNITY SERVICES DISTRICT

TO: Board of Directors

AGENDA NO.	7	С
------------	---	---

FROM: Justine Harris, Interim District Clerk

Meeting Date: May 22, 2014	Subject:	Consider Resolution 12-2014 Establishing CCSD Records Retention Schedules

RECOMMENDATION:

Adopt Resolution 12-2014 establishing CCSD Records Retention Schedules for additional personnel records to be included as part of the District's existing Records Retention Schedules.

FISCAL IMPACT:

When the CCSD adopted its Record Retention Policy in March of 2011, it was estimated that it would cost the CCSD approximately \$16,327 to archive approximately 568 boxes of records dating back to 2002. The cost to store records increases annually. The addition of the 2011, 2012 and 2013 records will increase the CCSD's archival costs by approximately \$8,500.

DISCUSSION:

On March 24, 2011, the Board of Directors adopted Resolution No. 07-2011, establishing a Records Retention Policy (the "Policy") consistent with the requirements of Government Code Sections 60200 et seq. Adoption of the Policy provides guidelines to CCSD employees regarding the retention or disposal of the CCSD's records. The Policy also provides for identification, maintenance, safeguarding and disposal of records in the normal course of business; ensures the prompt and accurate retrieval of records; and ensures compliance with legal and regulatory requirements. This is the second in a series of actions implementing the Policy which among other things, is intended to substantially reduce records storage costs.

Government Code Sections 60200 et seq. provide the legal authority for the destruction and disposal of the records of special districts. The Board of Directors may authorize the destruction or disposition of any category of records by adopting a resolution finding that the destruction or disposition of that category of records will not adversely affect any interest of the CCSD or of the public. The CCSD must maintain a list, by category, of the types of records destroyed or disposed and that reasonably identifies the information contained in the records in each category.

On November 21, 2013, the Board of Directors adopted Resolution No. 44-2013, which established record retention schedules for the following categories of records: recruitment records, Fair Political Practices Commission filings, and public records requests. The time frames for retention of the recruitment records were developed based upon Title 29 of the Federal Code of Regulations Sections 1627.3 and 1910.1020 governing personnel records kept by employers and access to employee medical records. The time frames for retention of the Fair Political Practices Commission records was based upon Government Code Section 81009, regulating the period for retention of certain Fair Political Practices Commission filings. Lastly, the time frames for retention of the public records requests and related documents were based upon Government Code Section 60201(d)(5).

District staff has developed retention schedules for the following additional personnel records: I-9 Forms, labor relations records, personnel files and medical files. The time frames for retention are governed by Government Code Section 60201, Title 29 of the Code of Federal Regulations Section 1627.3 and Section 1910.1020 and Title 8 of the California Code of Regulations Section 3204.

As the District staff develops additional categories of records for destruction or disposition, they will be brought before you for addition to the Record Retention Schedules.

While past records are currently identified and retained in a retrievable index, the cost to store these records is significant and increases annually. In the interest of fiscal responsibility and in keeping with the State's Local Government Management Guidelines, CCSD staff requests that the Board of Directors adopt Resolution 12-2014 establishing the CCSD Record Retention Schedules for I-9 Forms, labor relations records, personnel files and medical files.

Attachments:

- Resolution 07-2011 & Exhibit A
- DRAFT Resolution 12-2014 & Retention Schedule

BOARD ACTION:	Date	Approv	/ed:	Denied:		
UNANIMOUS:	BAHRINGER	ROBINETTE	THOMPSON		RICE	

RESOLUTION NO. 07-2011 March 24, 2011

A RESOLUTION OF THE BOARD OF DIRECTORS OF THE CAMBRIA COMMUNITY SERVICES DISTRICT ESTABLISHING THE CAMBRIA COMMUNITY SERVICES DISTRICT (CCSD) RECORDS RETENTION POLICY

WHEREAS, said Board of Directors is authorized by the provisions of California Government Code Sections 60200 et seq., to establish a records retention schedule applicable to CCSD records; and

WHEREAS, CCSD Records Retention Policy has been prepared to provide a records retention policy for the CCSD consistent with the requirements of Government Code Sections 60200 et seq., including procedures for review by the Board of Directors of records retention schedules and also an annual procedure for review and authorization of destruction and disposition of records; and

WHEREAS, appropriate records retention schedules will assist the CCSD by documenting which records require office or temporary storage, which records have historic or research value, and which records should be destroyed because they no longer have any administrative, fiscal or legal value.

NOW, THEREFORE, the Board of Directors of the CCSD does hereby **RESOLVE** and **ORDER** as follows:

<u>Section 1:</u> CCSD Records Retention Policy, attached hereto as Exhibit "A", is hereby adopted to establish the Cambria Community Services District's Records Retention Policy.

PASSED AND ADOPTED THIS 24th day of March 2011.

Muril N. Clift, President Board of Directors

ARROVED, AS, TO FORM: for

Timothy J. Carmel District Counsel

ATTEST

Choate

Kathy A. Choate District Clerk

CAMBRIA COMMUNITY SERVICES DISTRICT

POLICY TITLE: RECORDS RETENTION

1. PURPOSE

The purpose of this policy is to provide guidelines to staff regarding the retention or disposal of Cambria Community Services District records; provide for the identification, maintenance, safeguarding and disposal of records in the normal course of business; ensure prompt and accurate retrieval of records; and ensure compliance with legal and regulatory requirements.

2. POLICY

Vital and important records, regardless of recording media, are those having legal, financial, operational, or historical value to the CCSD.

The following principles, which apply to all levels of government, are adopted as central to the CCSD's Records Retention policy and are based upon the Secretary of State's Local Government Records Management Guidelines,

-- A records management program is designed to "...apply efficient and economical management methods to the creation, utilization, maintenance, retention, preservation, and disposal of... records". (Reference Government Code Section 14740).

-- Effective records management ensures that records are kept only as long as

they have some administrative, fiscal, or legal value. When records no longer fulfill the value for which they were created, they should be destroyed unless they also have some historic or research significance. If that is the case the records should be preserved by an appropriate historical agency.

--Staff members should realize that an effective records management program is not only cost effective; it will also make their jobs easier. They should also know that

records retained beyond their value "just in case" only extend the agency's legal liability in the event of adverse litigation.

3. INTERPRETATION AND IMPLEMENTATION

The General Manager is authorized by the Board of Directors to interpret and implement this Policy, and to cause to be destroyed any or all such records, papers and documents that meet the qualifications governing the retention and disposal of records, specified herein.

Pursuant to the provisions of California Government Code §60200 through §60203, the following will govern the retention and disposal of records of the Cambria Community Services District.

A. Duplicate records, papers and documents may be destroyed at any time without the necessity of Board authorization or copying to electronic media.

B. Any original records, papers or documents that do not fall under any Federal, State, Special District laws or specified CCSD regulations, and which are more than two years old, not longer in use for a period shorter than two years, and have no continuing need for said record for legal or historical purposes may be authorized for destruction in accordance with the procedures contained in this Policy without the necessity of copying to photographic or electronic media.

C. In no instances are records, papers or documents to be destroyed where there is a continuing need for such records for such matters as pending litigation, special projects, etc. or for a period less than required by federal or state statutes or regulations.

D. In accordance with the authority of Government Code Section 60203, by adoption of this Policy the CCSD Board of Directors hereby authorizes the destruction of any records, papers or documents which are not expressly required by law to be filed and preserved if all of the following conditions are met:

- The record, paper or document is copied to an approved electronic Media in accordance with Government Code Section 60203 (a)(1);
- The device used to reproduce such record, or retrieves and prints the document from the electronic media, is one which accurately reproduces the original thereof in all details and does not permit additions, deletions, or changes to the original document; and,
- 3. The reproductions or copies are placed in conveniently accessible files and provision is made for preserving, examining, and using the files.

4. DOCUMENTS TO BE MAINTAINED IN ACCORDANCE WITH GOVERNMENT CODE SECTION 60201

In accordance with the requirements of Government Code Section 60201, the following records may not be destroyed or disposed of:

A. Any records relating to formation, change or organization, or reorganization of the CCSD.

B. Any ordinance adopted by the CCSD, except an ordinance that has been repealed or is otherwise invalid or unenforceable may be authorized by the Board of Directors for destruction or disposition five years after it has been repealed or became invalid or unenforceable.

C. Minutes of any meeting of the CCSD Board of Directors.

D. Records relating to any pending claim or litigation or any settlement or other disposition of litigation within the past two years.

E. Records that are subject to any pending request made pursuant to the Public Records Act, whether or not the CCSD maintains that the record is exempt from disclosure, until the request has been granted or two years from the time written notice was provided to the requester that the request has been denied.

F. Records that relate to any pending construction that the CCSD has not accepted or as to which a stop notice claim legally may be presented.

G. Records that relate to any non-discharged debt of the CCSD.

H. Records that relate to the title of real property in which the CCSD has an interest.

I. Records that relate to any non-discharged contract to which the CCSD is a party.

J. Any record that has not fulfilled the administrative, fiscal, or legal purpose for which it was created or received.

K. Records relating to unaccepted bids or proposals that are less than two years old that are for the construction or installation of any building, structure, or other public work.

L. Records that specify the amount of compensation paid to CCSD employees or officers or to independent contractors providing personal or professional services to the CCSD, or relates to expense reimbursement to CCSD officers or employees or to the use of CCSD paid credit cards or any travel compensation mechanism. Pursuant to Government Code Section 60201 (d)(12), however, such records may be destroyed or disposed of in accordance with the procedures contained in this Policy seven years after the date of payment.

5. AUTHORIZATION FOR DESTRUCTION

Government Code Section 60201 (b) provides that the Board of Directors may authorize the destruction or disposition of any category of records by adopting a resolution finding the destruction or disposition of that category of records will not adversely affect any interest of the CCSD or of the public, and maintains a list, by category, of the types of records destroyed or disposed of that reasonably identifies the information contained in the records in each category. In accordance with this authority, and pursuant the authority and findings contained in Resolution 07-2011 approving this Policy, the following procedures shall apply to the destruction or disposition of CCSD records:

A. RECORDS RETENTION SCHEDULES

The Board of Directors approval of this Records Retention Policy constitutes authority to dispose of records listed in the Records Retention Schedules attached as Exhibit 1 to this Policy, based upon its finding that the destruction or disposition of records contained in the Records Retention Schedules that are older than the retention periods established therein will not adversely affect any interest of the CCSD or of the Public. The General Manager shall annually submit to the Board a list consistent with the requirements of Government Code Section 60201(b) (1)(B), by category, of the types of records destroyed or disposed of that reasonably identifies the information contained in the records in each category. The General Manager shall, from time to time as may be

appropriate and desirable for proper records management, submit to the Board of Directors additions to the Records Retention Schedules for its consideration to provide for additional authority for the ongoing destruction and disposition of appropriate categories of records.

B. ANNUAL PROCEDURE FOR RECORDS NOT CONTAINED IN THE RECORD RETENTION SCHEDULES

In addition records listed in the Record Retention Schedules, the following procedure shall be used to annually review and authorize the destruction and disposition of other records maintained by the CCSD:

1. The General Manager shall establish a date each year when each department head shall compile a list of documents for consideration of authorization by the Board of Directors for destruction.

2. The list shall be submitted to the General Manager, and shall be reviewed by him or her, as well as the District Counsel, for a determination as to the appropriateness of destroying or disposing of the record, taking into consideration the provisions of this Policy and any other legal reasons related to their destruction or disposition.

3. The General Manager shall bring the list of documents to be considered for destruction or disposition to the Board of Directors for consideration, and the list shall be published as part of the regular agenda.

4. The Board of Directors shall thereafter consider a Resolution, with the findings required by Government Code Section 60201 (b) (1), authorizing the destruction or disposition of the records.

EXHIBIT 1 TO THE CAMBRIA COMMUNITY SERVICES DISTRICT RECORDS RETENTION POLICY

CAMBRIA COMMUNITY SERVICES DISTRICT RECORDS RETENTION SCHEDULES

Record Title	Office of Record	Required Retention Official	Characteristic (Vital, Historical Confidential)	
PERSONNEL Recruitment Records General Records regarding job bulletins, job descriptions, and job advertisements. 29 CFR 1627.3	Administrative	CL+3		Administrative Offsite
Recruitment records Personal Employment applications, examination materials, ethnicity disclosures, and background checks. 29 CFR 1627.3		CL+3	Confidential	Administrative Offsite
Recruitment Records Medical Pre-employment physicals. 29 CFR 1910.1020		T+30	Confidential	Administrative Offsite
Event Codes: All retention periods are lis CL = Closed/Completion	sted in years (unless o E=Election	therwise specified). Page 1 of 3	R=Received	T=Termination

I-9 Forms Forms required by the Federal Government under the requirements of the Immigration Reform and Control Act of 1986 <i>29 CFR 1627.3</i>	T+3	Confidential	Administrative Offsite
Labor Relations Records Records related to employee representative activities. Includes studies, surveys and correspondence. <i>Govt. Code §60201</i>	CL+7	Confidential	Administrative Offsite
Personnel Files Records related to individual employees. Includes employment applications, background checks, performance evaluations, driving records, awards or certificates, salary information, and separation documents. 29 CFR 1627.3; Govt. Code §60201	CL+7	Confidential	Administrative Offsite
Medical Files Records related to the medical history of employees, required physicals, drug testing, doctor releases/notes for workers' compensation or other absences. 29 CFR 1910.1020; 8 CCR 3204	T+30	Confidential	Administrative Offsite

Event Codes:All retention periods are listed in years (unless otherwise specified).CL = Closed/CompletionE=ElectionR=ReceivedT=Termination

Page 2 of 3

ADMINISTRATION	Administrative	
Fair Political Practices Commission Fili	ngs	
Original campaign statements		E+7
Original campaign statements of non-ir	ncumbent candidates	E+5
Copies of campaign statements		E+4
Original Form 700		R+7
Copies of From 700		R+4
Form 801- Gift to Agency		R+4
Form 802- Tickets/Passes		R+7
Form 803- Behested Payment		R+7
Govt. Code §81009		
Public Record Requests		
Requests for public records under the F	Public Records Act	CL+2
and the records requested.		
Govt. Code §60201(d)(5)		

Administrative Offsite

Administrative Offsite

Event Codes:All retention periods are listed in years (unless otherwise specified).CL = Closed/CompletionE=Election

R=Received

T=Termination

Page 3 of 3

RESOLUTION NO. 12-2014 MAY 22, 2014

A RESOLUTION OF THE BOARD OF DIRECTORS OF THE CAMBRIA COMMUNITY SERVICES DISTRICT AMENDING THE RECORDS RETENTION SCHEDULES AND SUPERSEDING RESOLUTION NO. 44-2013

WHEREAS, the Board of Directors is authorized by the provisions of California Government Code Section 60200 et seq., to establish a records retention schedule applicable to Cambria Community Services District ("CCSD") records; and

WHEREAS, on March 24, 2011, the Board of Directors adopted Resolution No. 07-2011, establishing a Records Retention Policy consistent with the requirements of Government Code Sections 60200 et seq., including procedures for review by the Board of Directors of records retention schedules and also an annual procedure for review of destruction and disposition of records; and

WHEREAS, appropriate records retention schedules will assist the CCSD by documenting which records require office or temporary storage, which records have historic or research value, and which records should be destroyed because they no longer have any administrative, fiscal or legal value; and

WHEREAS, on November 21, 2013, the Board of Directors adopted Resolution No. 44-2013 establishing record retention schedules for the following categories of records: recruitment records, Fair Political Practices Commission filings, and public records requests; and

WHEREAS, the CCSD has prepared record retention schedules for additional records.

NOW, THEREFORE, BE IT RESOLVED by the Cambria Community Services District Board of Directors as follows::

Section 1: The CCSD Record Retention Schedules, attached hereto as Exhibit 1 shall constitute the records retention schedules applicable to the CCSD's Records Retention Policy.

Section 2: The destruction or disposition of the records contained in the attached Records Retention Schedules that are older than the retention periods established therein will not adversely affect any interest of the CCSD or of the public.

Section 3: The CCSD will maintain a list, by category, of the types of records destroyed or disposed of that reasonably identifies the information contained in the records in each category.

Section 4: This Resolution supersedes and replaces Resolution No. 44-2013.

PASSED AND ADOPTED THIS 22nd day of May, 2014.

James Bahringer, President Board of Directors

APROVED AS TO FORM:

Timothy J. Carmel District Counsel

ATTEST:

Justine Harris, Interim District Clerk

CAMBRIA COMMUNITY SERVICES DISTRICT

FROM: Justine Harris Interim District Clerk Meeting Date: May 22, 2012 Subject: Discussion and Consideration of Resolution 15-2014 Requesting the CCSD 2014 Biennial Election be Consolidated with San Luis Obispo County for the November 4, 2014 Consolidated General Election	TO:	Board of Directors		AGENDA NO.	<u>7.D.</u>
Resolution 15-2014 Requesting the CCSD 2014 Biennial Election be Consolidated with San Luis Obispo County for the November 4, 2014	FROM:	Justine Harris Interim Dist	trict Clerk		
	Meeting Dat	e: May 22, 2012	Subject:	Resolution 15-2014 Requ CCSD 2014 Biennial Elec Consolidated with San Lu County for the November	uesting the ction be uis Obispo 4, 2014

RECOMMENDATIONS

Adopt Resolution 15-2014 requesting that the CCSD 2014 Biennial Election be consolidated with San Luis Obispo County for the November 4, 2014 Consolidated General Election.

FISCAL IMPACT

Consolidating the CCSD's election with other elections reduces the CCSD's cost to print the ballot (exact cost undetermined at this time, but estimated to be \$5,000).

DISCUSSION:

The CCSD has two (2) full-term (four years) director positions to be filled in the November 4, 2014 General Election. President James Bahringer and Director Michael Thompson were elected to terms that expire in December of 2014.

The attached Resolution requesting consolidation of CCSD's election with the November 4, 2014 San Luis Obispo County General Election must be filed no later than **Friday, August 8, 2014** with the County Elections Official.

Also attached for the Board's reference is the County's Special District Calendar of Events further describing the elections process and deadlines.

Attachments: Resolution No. 15-2014 2014 Consolidated General Election Calendar from SLO Clerk Records office

BOARD ACTION:	Date	Approv	ed:	Denied:	
UNANIMOUS:	BAHRINGER	_ ROBINETTE	_THOMPSON	I CLIFT	_RICE

RESOLUTION 15-2014

A RESOLUTION OF THE BOARD OF DIRECTORS OF THE CAMBRIA COMMUNITY SERVICES DISTRICT REQUESTING CONSOLIDATION OF ITS BIENNIAL ELECTION WITH THE NOVEMBER 4, 2014 CONSOLIDATED GENERAL ELECTION

WHEREAS, pursuant to Elections Code Sections 10500 et seq, an election is to be conducted on November 4, 2014 to fill offices on the Cambria Community Services District ("CCSD") Board of Directors; and

WHEREAS, pursuant to Elections Code §10555, said election may be consolidated with any other election, pursuant to Elections Code Sections 10400 et seq.; and

WHEREAS, the CCSD Board of Directors has determined that it should request that the San Luis Obispo County Board of Supervisors consolidate the CCSD's General District Election with any other election that may be held on the same day.

NOW, THEREFORE, BE IT RESOLVED by the Cambria Community Services District Board of Directors as follows:

1. The Board of Supervisors of San Luis Obispo County is hereby requested to consolidate the General District Election of the CCSD to be held on November 4, 2014, with all other elections held on the same date. This request is made pursuant to Elections Code § § 10555 and 10400, et seq. The Board of Directors agrees to reimburse, upon presentation of an invoice, the County of San Luis Obispo in full for services performed relating to this election.

2. The offices to be voted on are two (2) full term positions on the Board of Directors.

By unanimous vote on the motion of Director _____, seconded by Director _____, seconded by Director _____, Resolution No. 15-2014 is hereby adopted this 22nd day of May 2014.

AYES: NOES: ABSENT:

The foregoing resolution is hereby adopted this 22nd day of May 2014.

James Bahringer President, Board of Directors

ATTEST:

Justine Harris Interim District Clerk APPROVED AS TO FORM:

Timothy J. Carmel District Counsel

Office of the County Clerk-Recorder

COUNTY OF SAN LUIS OBISPO

O • 1055 MONTEREY ST. RM. D120 • SAN LUIS OBISPO, CA 93408 • (805) 781-5080/5088



JULIE L. RODEWALD COUNTY CLERK RECORDER

MELANIE FOSTER Administrative Service Officer

TOMMY GONG ASSISTANT COUNTY CLERK RECORDER

April 28, 2014

Cambria Community Services District P.O. Box 65 Cambria CA 93428 Attn: District Secretary

Dear District Secretary:

Pursuant to California Elections Code Section 1303(b), your district's biennial election will be held on Tuesday, November 4, 2014. In connection with this election the items listed below must be acted upon by the district board of directors and submitted to our office by the deadlines set in accordance with the enclosed Calendar of Events.

1. Notice to County Elections Official - Elective Offices to be Filled (enclosed)

2. A map of your district's boundaries (even if they haven't changed)

3. A resolution by the board of directors requesting consolidation with the November 4, 2014 Consolidated General Election (sample enclosed)

To prepare for the nomination period, Items 1 and 2 above must be filed with our office by **Wednesday, July 2, 2014.** Item 3 above shall be filed with our office no later than **Friday, August 8, 2014,** although it would be appreciated if your resolution could be submitted by July 14, 2014. If you are planning on putting a measure on the ballot, along with the offices to be filled, please contact our office immediately.


Attached is a list of the terms which are to be filled at the upcoming election according to our records. Please review your district's information and notify us immediately if this information is incorrect.

Thank you in advance for your cooperation for providing the required information in a timely manner.

Sincerely,

Tommy Gong[/] Assistant County Clerk-Recorder

Encl:



(SAMPLE RESOLUTION)

RESOLUTION NO.

A RESOLUTION OF THE BOARD OF DIRECTORS OF THE

(NAME OF DISTRICT)

REQUESTING CONSOLIDATION OF THEIR BIENNIAL ELECTION WITH THE

NOVEMBER 4, 2014 CONSOLIDATED GENERAL ELECTION

WHEREAS, an elections shall be conducted on November 4, 2014 for this district pursuant to the Uniform District Election Law commencing with Elections Code §10500; and

WHEREAS, pursuant to Elections Code §10555, said election may be consolidated with any other election pursuant to Part 3 (commencing with Section 10400); and

WHEREAS, the Board of Directors requests the San Luis Obispo County Board of Supervisors consolidate this District's General District Election with any other election which may be held on the same day;

NOW, THEREFORE, BE IT RESOLVED, by the Board of Directors as follows: The Board of Supervisors of San Luis Obispo County is hereby requested to consolidate the General District Election of this district to be held on November 4, 2014 with all other elections held on the same date. This request is made pursuant to Elections Code § 10555 and 10400, et seq. The Board of Directors agrees to reimburse, upon presentation of a bill, the County of San Luis Obispo in full for services performed relating to this election.

NOTICE TO COUNTY ELECTIONS OFFICIAL ELECTIVE OFFICES TO BE FILLED MAP OF DISTRICT BOUNDARIES PAYMENT OF CANDIDATE STATEMENT OF QUALIFICATIONS

Elections Code §10509 & 10522

Services District C ambria Community

TO THE COUNTY ELECTIONS OFFICIAL OF SAN LUIS OBISPO COUNTY:

1. Notice is hereby given that the elective offices of the district to be filled at the Consolidated General Election on November 4, 2014 are as follows:

NUMBER	OF	DIRECTORS	то	BE	ELECTED

TERM OF OFFICE

TWO

Four Year Term

Two Year Term

2. The qualifications of a nominee and of an elective office of the District are as follows:

SHALL BE A REGISTERED ELECTOR RESIDING IN THE DISTRICT

3. Pursuant to Elections Code §10522, a map showing the boundaries of the district is attached.

Have the boundaries changed since 2012?

YES _____

NO 🖂

4. Please indicate whether the DISTRICT or the CANDIDATE will pay for the printing and handling of the Statement of Qualifications, per Elections Code §13307

DISTR		CANDIDATE	\nearrow	_
Signed:	WAU	Homes		Dated. <u>5.7.14</u>
Print Name a	and Title:	Justine Harris	Interim	District Clerk

SPECIAL DISTRICT CALENDAR OF EVENTS

NOVEMBER 4, 2014 CONSOLIDATED GENERAL ELECTION

DATE/DEADLINE	EVENT
July 2, 2014	District Secretary completes and delivers to the County Elections Official, the
125 days	Notice of Elective Offices to be filled, along with the map of the district's
EC §10509, 10522	boundaries.
JULY 7 - AUG 6,	County Elections Official shall publish the Notice of Election for each district
2014	containing:
120-90 Days	1. The date of the election
EC Code §12112	2. The office for which candidates may file
	3. The qualifications for office
	4. Location where candidates may file for office and the deadlines
	5. Statement regarding appointments EC §10515
	In addition, County Elections official, shall, by a general press release, set forth
	the offices to be filled and a telephone number to call for information.
EC §12113	County Elections Official shall deliver a copy of all published notices to the
	District Secretary for posting in the district office.
JULY 14 - AUG 8,	Nomination period - Candidates file declaration of candidacy forms and other
2014	related nomination documents with the County Elections Official. No person
113-88 Days	may file papers for more than one district office at the same election.
EC §10510, 10603	Candidates for Harbor Commissioner must file nomination papers signed by 25
	to 50 registered voters within the District.
EC §10515	
	Insufficient Nominees - if by the close of nominations for a given office, there
	are insufficient or no nominees, and a petition requesting an election has not
	been filed, the district will not hold an election. Those candidates who filed
	Declarations of Candidacy will be appointed in-lieu of election by the Board of
	Supervisors. Upon recommendation of the District, the Board of Supervisors
	will make appointments where no candidates filed the requisite papers.
AUG 8, 2014	Last day for districts to file their resolutions requesting consolidation of their
88 Days	election with the November 4, 2014 General Election with the County Elections
EC §10403,	Official

10603b	Last day for a candidate to withdraw their Declaration of Candidacy.
AUG 9 - AUG 13,	Extended Filing Period- If an incumbent officer does not file a declaration of
2014	candidacy by August 8, any person other than the incumbent, may file
87-83 Days	between these dates. The extension is not applicable if there is no incumbent
EC §10604	to be elected.
AUG 11, 2014	Last Day for a candidate to withdraw their Statement of Qualifications. Once
85 Days	filed, the statement cannot be changed, only withdrawn. If the office has a
EC §13307	filing extension, the last day to withdraw the statement of qualifications is
	August 14.
DEC 5, 2014	Term of Office begins. Prior to taking office, each elective officer shall take
EC §10554	the official Oath of Office.
JAN 5, 2014	Term of Office for Harbor Commissioners begins at noon. Prior to taking
HNC §6050, 6055,	office, each commissioner shall take the official oath and execute any bond
6056	required by the principal act.

SAN LUIS OBISPO COUNTY ACTIVITY SCHEDULE FOR PLACING A MEASURE ON THE BALLOT FOR THE NOVEMBER 4, 2014 CONSOLIDATED GENERAL ELECTION NOTE: THE DEADLINES FOR SUBMITTAL OF ARGUMENTS, IMPARTIAL ANALYSIS AND OTHER DOCUMENTS FOR ACTUAL MEASURES WILL BE DETERMINED ONCE A MEASURE IS PLACED ON THE BALLOT. THE CALENDAR FOR EACH BALLOT MEASURE WILL BE POSTED ON THE WEBSITE.

July 23, 2014 (E-104) EC Sec 9140, 9342	LAST DAY for Governing Boards to submit their resolutions calling for and placing a measure on the General Election ballot. The resolutions must contain the FULL TEXT OF THE MEASURE and the EXACT FORM OF THE QUESTION as it is to appear on the ballot. If the question is the Full Text of the Measure, this needs to be stated in the resolution. File the original resolution with the Elections Official
TBD EC Sec 9190, 9380	PUBLIC EXAMINATION PERIOD – Ten day examination period begins the day after the adoption of the resolution by the Governing Board.
TBD EC Sec 9163, 9316	BY THIS DATE the Elections Official shall send the Notice Calling for Submission of arguments FOR or AGAINST the measure to be published.
August 8, 2014 (E-88) EC Sec 10402-10403)	LAST DAY for Governing Boards to file the resolution requesting consolidation of their election with the November 6, 2012 Consolidated General Election. File the original with the Elections Official. This resolution must set forth the exact form of the question of any measure to appear on the ballot.
TBD EC Sec 9161-9163, 9315- 9316, 9501-9503, 9600-9601	PRIMARY ARGUMENTS DUE – The dates for Impartial Analysis, Statements, Arguments and Rebuttals will be established once a resolution is filed with the County Elections Official. LAST DAY for proponent(s) to change or withdraw Primary Arguments.
TBD EC Sec 9160, 9313, 9401, 9500	IMPARTIAL ANALYSIS DUE from County Counsel. FISCAL IMPACT STATEMENT DUE from Auditor (if directed by B.O.S.) TAX RATE STATEMENT DUE (Bond Measures only)
TBD EC Sec 9190, 9380, 9509	PUBLIC EXAMINATION PERIOD - Primary Arguments, Analysis. Tax Rate Statement & Fiscal Impact Statement.
TBD EC Sec 9167, 9317, 9504, 9600-9601	REBUTTAL ARGUMENTS DUE - File with the County Elections Official. LAST DAY for proponent(s) to change or withdraw Rebuttal Arguments.
TBD	PUBLIC EXAMINATION PERIOD - For Rebuttals Only.
September 25, 2014 (E-40)	SAMPLE BALLOT BOOKLETS MAILED
October 6, 2014 (E-29) EC Sec 3001	VOTE BY MAIL BALLOTS PERIOD BEGINS

85

election be held for the offices has not been presented to the officer conducting the election, appointment will be made as prescribed by Section 5328.

The provisions of this section and Section 5328 shall also apply to elections for membership on a county board of education.

Education Code §5328. If pursuant to Section 5326 a district election is not held, the qualified person or persons nominated shall be seated at the organizational meeting of the board, or if no person has been nominated or if an insufficient number is nominated, the governing board shall appoint a qualified person or persons, as the case may be, at a meeting prior to the day fixed for the election, and such appointee or appointees shall be seated at the organizational meeting of the board as if elected at a district election.

COMMUNITY SERVICES DISTRICT DIRECTORS

DISTRICT	# OF TERMS	INCUMBENT	TERM BEGINS	TERM ENDS
Avila Beach Community Services District	3 Full Terms	Pete Kelley Richard Rowe Stephen Hinds Waldron	12/5/14	12/7/18
	1 Short Term	Shanna Richards	12/5/14	12/2/16
California Valley Community Services District	2 Full Terms	George Ayres Ruth Joyce Legaspi	12/5/14	12/7/18
Cambria Community Services District	2 Full Terms	Jim Bahringer Mike Thompson	12/5/14	12/7/18
Creston Hills Ranch Community Services District	3 Full Terms	Kevin Bradley Anderson Sharon Michelucci Paul L. Wolfe	12/5/14	12/7/18
Ground Squirrel Hollow Community Services District	2 Full Terms	Pamela Fulmer Catherine E. Turner	12/5/14	12/7/18
	1 Short Term	Frank Allen Duckworth	12/5/14	12/2/16
Heritage Ranch Community Services District	3 Full Terms	Ralph Allison Bill Barker Mariylyn Breland	12/5/14	12/7/18
Independence Ranch Community Services District	2 Full Terms	Donald Duke Mark Kenyon	12/5/14	12/7/18
Linne Community Services District	3 Full Terms	Ellen Frost Gary Hubbard W. Miller Newlon	12/5/14	12/7/18
Los Osos Community Services District	3 Full Terms	Craig Baltimore Leonard Moothart Jon-Erik Storm	12/5/14	12/7/18
Nipomo Community Services District	3 Full Terms	Dan Gaddis James Harrison Lawrence Vierheilig	12/5/14	12/7/18
Oceano Community Services District	2 Full Terms 1 Short Term	Lori Angello Karen White Jennifer Blackburn	12/5/14 12/5/14	12/7/18 12/2/16
San Miguel Community Services District	2 Full Terms	Gilbert Buckman Connie Jarvis	12/5/14	12/7/18

San Simeon Community	2 Full Terms	Ralph N Mc Adams	12/5/14	12/7/18
Services Distict		Kaushik Patel		
Squire Canyon Community	2 Full Terms	Lara Lehmer	12/5/14	12/7/18
Services District		Michael Nunno		
	1 Short Term	Christopher Johnson	12/5/14	12/2/16
Templeton Community Services	2 Full Terms	John Gannon	12/5/14	12/7/18
District		Gregory O'Sullivan		

SPECIAL DISTRICT DIRECTORS

DISTRICT	# OF TERMS	INCUMBENT	TERM BEGINS	TERM ENDS
Port San Luis Harbor District	2 Full Terms	Drew Brandy Brian Kreowski	1/5/15	1/7/19
Cayucos Fire Protection District	1 Full Term	Bill Shea	12/5/14	12/7/18
Santa Margarita Fire Protection District	2 Full Terms	Elizabeth Gorrill Joel Switzer	12/5/14	12/7/18
Garden Farms Community Water District	3 Full Terms	Jay Jamison Michael LaBarbera Charron Sparks	12/5/14	12/7/18
Cambria Community Healthcare District	3 Full Terms	Frank Fratto Michael McLaughlin Robert Putney	12/5/14	12/7/18
Cayucos Sanitary District	3 Full Terms	Dan Chivens Michael Foster Shirley Lyon	12/5/14	12/7/18

INSUFFICIENT NOMINEES AND APPOINTMENT OF CANDIDATES- §10515. If, by 5 p.m. on the 83rd day prior to the day fixed for the election, the number of candidates does not exceed the number of seats available for that contest, and if a petition signed by 10 percent of the voters or 50 voters, whichever is the smaller number, requesting that the general district election be held has not been presented to the officer conducting the election, he or she shall submit a certificate of these facts to the supervising authority and request that the supervising authority appoint to the office or offices the person or persons, if any, who have filed declarations of candidacy. The contests for which candidates are appointed pursuant to this code will not be on the ballot.

CITY OFFICES

City candidates file with the appropriate City Clerk's Office.

CITY	TERMS UP	CITY	TERMS UP
Arroyo Grande	1 Mayor 2 Council Members	Paso Robles	1 Mayor 2 Council Members
Atascadero	1 Mayor	Pismo Beach	1 Mayor
	2 Council Members		2 Council Members
	1 City Clerk		
	2 City Treasurer		

8

CAMBRIA COMMUNITY SERVICES DISTRICT

TO:	Board of Directors		AGENDA NO. 7.E.
FROM:	Robert Gresens, District Er	ngineer	
Meeting Date: May 22, 2014		Subject:	Consider Adoption of Resolution 18-2014 Authorizing the Filing of a Proposition 84 Grant Application to the State Department of Water Resources for an Emergency Water Supply Project

RECOMMENDATIONS:

Adopt Resolution 18-2014 Authorizing the Filing of a Proposition 84 Grant Application with the California Department of Water Resources (DWR) for an Emergency Water Supply Project and Authorizing the District General Manager or His Designee to Execute Said Application and to Take Any Additional Actions Related Thereto.

FISCAL IMPACT AND BACKGROUND:

This application would compete for Proposition 84 grant funds, which would require a 25percent match from either local or Federal funds. Funding for this grant program may pay for certain eligible expenses incurred starting on January 17, 2014.

The supporting resolution has a \$6 million maximum that is based on the funding requested with initial grant application materials, which were provided to the County on April 24, 2014. Since this time, the County has evaluated the projects submitted for consideration under the Integrated Regional Water Management Plan (IRWMP), and has recommended the Cambria project for DWR funding at \$3.75 million. The maximum funds available for the IRWMP Proposition 84 funds is \$19.7 million, which is to cover IRWMP projects in San Luis Obispo, Santa Barbara, and Monterey County. Therefore, competition for the grant funds will be fierce, and could result in the maximum authorized amount being subject to further change.

If the District were awarded a Proposition 84 grant, it would reduce the fiscal impacts on the District's Water Enterprise Fund from development and construction costs associated with the Emergency Water Supply Project. Because the \$3.75 million in requested State funding would be for a 75-percent State-cost share, conceivably, a total project cost of \$5 million would, in that scenario, result in \$1.25 million being required as matching funds, which would need to be locally, or possible federally, funded. Project costs in excess of \$5 million would increase the non-state/local share costs.

The DWR currently estimates that grant award notices should occur during September 2014. Subject to the timing needed for finalizing a grant funding agreement, actual grant award

funding may not occur until 2015. Therefore, the timing of this grant would still require local financing for the entire project cost in order to complete the emergency project this year.

DISCUSSION:

Attachments:

Proposition 84, the Safe Drinking Water, Water Quality, and Supply, Flood Control, River and Coastal Protection Bond Act of 2006 allocated the sum of \$19.7 million for grants to Integrated Regional Water Management Plan projects within San Luis Obispo, Santa Barbara, and Monterey Counties. As a signatory agency to the Memorandum of Understanding to the San Luis Obispo County IRWMP, the CCSD submitted its preliminary project application materials to County public works staff on April 24, 2014. The CCSD proposal was then screened by consultants commissioned by the County, and ultimately recommended to the County-wide IRWMP working group for their consideration during a May 7, 2014 meeting. The IRWMP working group voted in favor of submitting the County's project list to the County Board of Supervisors' Water Resources Advisory Committee (WRAC) that same afternoon. The WRAC subsequently reviewed and voted in favor of the project list, which includes the CCSD's Emergency Water Supply Project with a recommended funding level of \$3.75 million.

CCSD staff is currently working with the County consultants in finalizing supporting grant application materials. The Proposition 84 grant program is administered by the DWR, which uses a very detailed submittal and review process to evaluate and award grants. One of the submittal requirements is to include an authorizing resolution by each applicant. Therefore, staff has prepared the attached resolution for Board consideration and approval, which would be included with the District's grant application. Applications for this final round of Proposition 84 grant funds are due on July 1, 2014.

BOARD ACTION:	Date	Approved:	Denied:

Resolution 18-2014

UNANIMOUS: ____ BAHRINGER ___ ROBINETTE ___ THOMPSON ___ CLIFT ___ RICE____

2

RESOLUTION NO.18-2014 May 22, 2014

A RESOLUTION OF THE BOARD OF DIRECTORS OF THE CAMBRIA COMMUNITY SERVICES DISTRICT AUTHORIZING THE FILING OF A PROPOSITION 84 INTEGRATED REGIONAL WATER MANAGEMENT IMPLEMENTATION GRANT APPLICATION WITH THE CALIFORNIA DEPARTMENT OF WATER RESOURCES FOR AN EMERGENCY WATER SUPPLY PROJECT

WHEREAS, pursuant to the Safe Drinking Water, Water Quality, and Supply, Flood Control, River and Coastal Protection Bond Act of 2006 (California Water Code Section 75001 et seq., also known as Proposition 84), the California Department of Water Resources is sponsoring the 2014 Grant Funding Cycle of the Integrated Regional Water Management Implementation Grant Program, and

WHEREAS, the Cambria Community Services District (District) has declared a Stage 3 Water Shortage Condition and seeks to address critical deficiencies in its existing groundwater water supply with the completion of an emergency brackish water treatment project to improve supply reliability for the betterment of its customers.

NOW, THEREFORE, BE IT RESOLVED, by the Board of Directors of the Cambria Community Services District that:

- 1. The above recitals are true and correct and are incorporated herein by this reference.
- 2. The General Manager or his designated representative is hereby authorized and directed to sign and file for, and on behalf of the Cambria Community Services District, an application for funding from the Department of Water Resources for an amount not to exceed \$6,000, 000, for the project titled Cambria Emergency Water Supply Project, under the terms and provisions of the Integrated Regional Water Management Implementation Grant Program.
- 3. The District hereby agrees and further does authorize the aforementioned representative or his/her designee to certify that the District has and will comply will all applicable state and federal statutory and regulatory requirements related to any federal and state funds received.
- 4. The District General Manager or his/her designee of the District is hereby authorized and directed to prepare the necessary data, conduct investigations, file such grant application, negotiate and execute a grant funding agreement and any amendments or change orders thereto, and to certify funding disbursement on behalf of the District.

PASSED AND ADOPTED THIS 22nd day of May 2014, by the following vote:

Ayes: Noes: Absent: Abstain:

> James Bahringer, President Board of Directors

ATTEST:

APPROVED AS TO FORM:

Justine Harris Interim District Clerk Timothy J. Carmel District Legal Counsel

CAMBRIA COMMUNITY SERVICES DISTRICT

TO: Board of Directors

AGENDA NO. **7.F.**

FROM: Bob Gresens, District Engineer

Meeting Date: May 22, 2014

Subject: Authorize General Manager to Enter into an Agreement with Carollo Engineers to Complete a 10-Percent Design Report on Improvements to the Wastewater Treatment Plant

Recommendation:

Authorize the General Manager to Enter Into a Consulting Services Agreement with Carollo Engineers for Completion of a 10-Percent Design Report on Improvements to the Wastewater Treatment Plant.

Fiscal Impact:

The District previously requested and received authorization to apply one-half of the settlement proceeds established in the settlement agreement with the California Regional Water Quality Control Board, Central Coast Region, (Administrative Civil Liability Order R3-2014-0008 dated February 14, 2014), towards an enhanced compliance action project ("ECA" project), a summary of which is attached hereto. This ECA project was defined to include a 10-percent design report on improvements to the District's wastewater treatment plant. The portion of the funds the District agreed to pay towards the ECA project amounted to \$113,413.30, of which 50% has been budgeted in the current FY 2013/2014 budget, with the remainder to be budgeted as part of the FY 2014/2015 budget. As of the date of this staff report's preparation (5/14/2014) staff was completing contracting details with Carollo Engineers, and estimates the total contract amount will not exceed \$114,000.

Discussion:

On March 19, 2014, staff issued a Request for Proposals for the ECA project to 11 consulting firms. Two firms submitted detailed proposals by the due date of May 1, 2014, which were subsequently reviewed by District staff. Both proposing firms provided excellent responses and had similar qualifications. However, after careful consideration by staff, a consensus was reached to proceed with an award to Carollo Engineers. Key factors considered included Carollo's familiarity with the existing wastewater treatment plant, as well as having a lower cost proposal. Therefore, staff is recommending that the Board authorize the General Manager to enter into a consulting services agreement with Carollo Engineers for preparation of the ECA project.

Attachment: Enhanced Agreemen	Compliance Action S at for Consultant Servi		
BOARD ACTION: D	Date	Approved:	Denied:
UNANIMOUS:BAHR	RINGER ROBINET	TETHOMPSON _ 92	CLIFT RICE

CAMBRIA COMMUNITY SERVICES DISTRICT ECA SUMMARY San Luis Obispo County

Attachment to Settlement Agreement and Stipulation Order R3-2014-0008

Enhanced Compliance Action: Wastewater Treatment Plant Improvement Project

Background. The CCSD wastewater treatment plant is a secondary, extendedaeration, activated sludge plant, which also includes a raw sewage lift station, in-line screenings shredders, grit removal, secondary clarifiers, holding basins, an effluent pumping station, aerobic sludge digesters, and a sludge screw press. The aeration tanks and related aerators experience operating inefficiencies due to fouling, which occurs when the macerated rags and other inert materials recombine and collect on the aeration headers and diffusers. In addition, the existing influent pumps and grit removal process capacity has been exceeded during past wet weather events, which results in operators installing a temporary make-shift portable pump and hose while also bypassing portions of the headworks area. Besides the existing plant deficiencies, the RWQCB staff have expressed concerns over nitrates within the plant effluent. The CCSD also desires to further evaluate providing Title 22 recycled water, which was described within an earlier 2004 report¹.

Project Objectives. To address plant deficiencies, the need for de-nitrification, and to provide future Title 22 recycled water, a comprehensive evaluation of the wastewater treatment plant and an associated preliminary design is being proposed as an enhanced compliance action (ECA) project. This project will evaluate the plant as a whole, and make specific recommendations to improve its performance, with an emphasis on de-nitrification. The work completed will include an engineering report describing the evaluation process and related data used in the evaluation, the results, conclusions, and recommendations for improvements. Recommendations shall include engineering cost estimates for the various categories of improvements, including; 1) influent pumping, screening removal, grit removal, and related headworks modifications, 2) improvements to emergency power supply and instrumentation alarms and controls; 3) supervisory control and data acquisition system improvements; 4) improvements to flow equalization and wet weather flow storage and control; 5) aeration basin modifications, aeration piping and recycled sludge piping modifications, blower upgrades, and dissolved oxygen control improvements to provide for denitrification; 6) secondary clarifier improvements; 7) unit process additions and possible modifications to provide Title 22 compliant recycled water, 8) sludge digestion and disposal improvements; and, 9) an alternate point of effluent discharge during the late dry season to prevent or minimize a negative gradient condition between the effluent percolation ponds and up-gradient potable well field.

¹ Final Report, Task 3: Recycled Water Distribution System Master Plan, Cambria Community Services District, Kennedy/Jenks Consultants, July 2004

Following review and concurrence of the comprehensive evaluation report by the CCSD and RWQCB, a 10-percent design report with drawings will be completed. The 10-percent design will include updated cost estimates for the various components, design criteria, process tank and piping layouts, a plant hydraulic profile, major equipment specifications, major equipment single line electrical control diagrams, and process and instrumentation control diagrams. This work will then be incorporated into updates to the CCSD's financing and rate plan, which will include analysis of the CCSD's cash flow and ability to fund the proposed improvements, potential rate adjustments and other means to finance the proposed improvements, and the timing for the improvements. For the purpose of satisfying the ECA requirements of \$113,413.30, the District will complete the comprehensive WWTP evaluation and 10-percent design. District ECA project activity, description, schedule, and budget are listed below.

Activity	ECA Project Task Description or Goal	Schedule in Months	Budget/Cost \$
CCSD Board Approves Mid-Year Budget	Board will need to approve an amendment to the existing FY2013/2014 wastewater budget for the planned ECA tasks	1	Not applicable
Amendment Complete a Request for Proposals	This task will include meeting with RWQCB staff to review the proposed scope of work.	1	Not applicable
Receive & evaluate proposals	Proposals will be solicited from qualified firms, evaluated, and a consulting services agreement will be presented to the CCSD Board for approval.	2	
Complete plant evaluation	Consultant will perform plant inspections, gather data, interview key staff, conduct review meetings, and complete comprehensive engineering evaluation report.	4	45,000
Presentation and acceptance of Engineering report	The engineering report will be presented to the CCSD Board for their consideration and review. Recommended changes will be evaluated and incorporated into a final report as necessary.	1	8,000
Complete 10-percent design.	A 10-percent design report and drawings will be completed on the WWTP improvement recommendations.	4	55,000
Presentation and acceptance of 10- percent design	The 10-percent design report will be presented to the CCSD Board for their consideration and review. Recommended changes will be evaluated and incorporated into a final report as necessary.	1	5,000

report.			
Quarterly	Quarterly progress reports will be submitted to the	Due 3	Not
progress reports	RWQCB and SWRCB staff describing the project work completed to date to fulfill the ECA project requirements.	months after project start and each trimester month.	applicable
Final Report to SWRCB	A final report will summarize all tasks completed, an analysis of the success of the ECA project, and post- project accounting of the expenditures. The accounting shall demonstrate whether the final cost of the successfully completed ECA project is less than, equal to, or more than the suspended liability amount of \$113,413.30.	2 Due within 3 months following final CCSD Board acceptance of the 10- percent design report.	Not applicable
Total		16	\$113,413.30

- Completion of the project tasks requiring CCSD Board approval have assumed the item will be accepted or approved as part of the Board's regular meeting agenda. Should an item require a follow up Board review or approval, an additional month will be required for each subsequent Board review.
- 2. Barring unforeseen conditions/uncontrollable delays, the project, including final project completion report development and submittal to the SWRCB, will be completed within 16 months.

AGREEMENT FOR CONSULTANT SERVICES

THIS AGREEMENT FOR CONSULTANT SERVICES ("Agreement") is made and effective as of ______ 2014, (the "Effective Date") by and between **CAROLLO ENGINEERS INC.**, a Delaware corporation ("Consultant"), and the **CAMBRIA COMMUNITY SERVICES DISTRICT**, a political subdivision of the State of California ("District"). In consideration of the mutual covenants and conditions set forth herein, the parties agree as follows:

1. <u>TERM</u>

This Agreement shall commence on the Effective Date and shall remain and continue unless sooner terminated pursuant to the provisions of this Agreement.

2. SERVICES

Consultant shall perform the tasks described in Consultant's proposal for the District's Wastewater Treatment Plant Improvement Enhanced Compliance Action Project (the "Proposal") attached hereto as Exhibit "A" and incorporated herein by this reference.

3. **PERFORMANCE**

Consultant shall at all times faithfully, competently and to the best of his/her ability, experience and talent, perform all tasks described herein. Consultant shall employ, at a minimum generally accepted standards and practices utilized by persons engaged in providing similar services as are required of Consultant hereunder in meeting its obligations under this Agreement.

4. AGREEMENT ADMINISTRATION AND PRIMARY ENGINEER

District's General Manager shall represent District in all matters pertaining to the administration of this Agreement. Steve Swanback shall represent Consultant in all matters pertaining to the administration of this Agreement.

5. **PAYMENT**

The District agrees to pay the Consultant in accordance with the payment rates and terms set forth in Consultant's Proposal.

6. SUSPENSION OR TERMINATION OF AGREEMENT WITHOUT CAUSE

(a) The District may at any time, for any reason, with or without cause, suspend or terminate this Agreement, or any portion hereof, by serving upon the Consultant at least ten (10) days prior written notice. Upon receipt of said notice, the

Consultant shall immediately cease all work under this Agreement, unless the notice provides otherwise. If the District suspends or terminates a portion of this Agreement such suspension or termination shall not make void or invalidate the remainder of this Agreement.

(b) In the event this Agreement is terminated pursuant to this Section, the District shall pay to Consultant the actual value of the work performed up to the time of termination, provided that the work performed is of value to the District. Upon termination of the Agreement pursuant to this Section, the Consultant will submit an invoice to the District pursuant to Section 5.

7. TERMINATION ON OCCURRENCE OF STATED EVENTS

This Agreement shall terminate automatically on the occurrence of any of the following events:

- (a) Bankruptcy or insolvency of any party;
- (b) Sale of Consultant's business;
- (c) Assignment of this Agreement by Consultant without the consent of District; or
- (d) Completion of the services described in Section 2.

8. **DEFAULT OF CONSULTANT**

(a) The Consultant's failure to comply with the provisions of this Agreement shall constitute a default. In the event that Consultant is in default for cause under the terms of this Agreement, District shall have no obligation or duty to continue compensating Consultant for any work performed after the date of default and can terminate this Agreement immediately by written notice to the Consultant. If such failure by the Consultant to make progress in the performance of work hereunder arises out of causes beyond the Consultant's control, and without fault or negligence of the Consultant, it shall not be considered a default.

(b) If the Community Development Director or his/her delegate determines that the Consultant is in default in the performance of any of the terms or conditions of this Agreement, he/she shall cause to be served upon the Consultant a written notice of the default. The Consultant shall have five (5) days after service upon it of said notice in which to cure the default by rendering a satisfactory performance. In the event that the Consultant fails to cure its default within such period of time, the District shall have the right, notwithstanding any other provision of this Agreement to terminate this Agreement without further notice and without prejudice to any other remedy to which it may be entitled at law, in equity or under this Agreement.

9. **LAWS TO BE OBSERVED**. Consultant shall:

(a) Procure all permits and licenses, pay all charges and fees, and give all notices which may be necessary and incidental to the due and lawful prosecution of the services to be performed by Consultant under this Agreement;

(b) Keep itself fully informed of all existing and proposed federal, state and local laws, ordinances, regulations, orders, and decrees which may affect those engaged or employed under this Agreement, any materials used in Consultant's performance under this Agreement, or the conduct of the services under this Agreement;

(c) At all times observe and comply with, and cause all of its employees to observe and comply with all of said laws, ordinances, regulations, orders, and decrees mentioned above;

(d) Immediately report to the District's Contract Manager in writing any discrepancy or inconsistency it discovers in said laws, ordinances, regulations, orders, and decrees mentioned above in relation to any plans, drawings, specifications, or provisions of this Agreement.

(e) The District, and its officers, agents and employees, shall not be liable at law or in equity occasioned by failure of the Consultant to comply with this Section.

10. OWNERSHIP OF DOCUMENTS

(a) Consultant shall maintain complete and accurate records with respect to sales, costs, expenses, receipts, and other such information required by District that relate to the performance of services under this Agreement. Consultant shall maintain adequate records of services provided in sufficient detail to permit an evaluation of services. All such records shall be maintained in accordance with generally accepted accounting principles and shall be clearly identified and readily accessible. Consultant shall provide free access to the representatives of District or its designees at reasonable times to such books and records; shall give District the right to examine and audit said books and records; shall permit District to make transcripts therefrom as necessary; and shall allow inspection of all work, data, documents, proceedings, and activities related to this Agreement. Such records, together with supporting documents, shall be maintained for a period of three (3) years after receipt of final payment.

(b) Upon completion of, or in the event of termination or suspension of this Agreement, all original documents, designs, drawings, maps, models, computer files, surveys, notes, and other documents prepared in the course of providing the services to be performed pursuant to this Agreement shall become the sole property of the District and may be used, reused, or otherwise disposed of by the District without the permission of the Consultant. With respect to computer files, Consultant shall make

available to the District, at the Consultant's office and upon reasonable written request by the District, the necessary computer software and hardware for purposes of accessing, compiling, transferring, and printing computer files.

11. **INDEMNIFICATION**

(a) <u>Indemnification for Professional Liability</u>. When the law establishes a professional standard of care for Consultant's Services, to the fullest extent permitted by law, Consultant shall indemnify, protect, defend and hold harmless District and any and all of its officials, employees and agents ("Indemnified Parties") from and against any and all losses, liabilities, damages, costs and expenses, including attorney's fees and costs to the extent same are caused in whole or in part by any negligent or wrongful act, error or omission of Consultant, its officers, agents, employees or subContractors (or any entity or individual that Consultant shall bear the legal liability thereof) in the performance of professional services under this agreement.

(b) Indemnification for Other Than Professional Liability. Other than in the performance of professional services and to the full extent permitted by law, Consultant shall indemnify, defend and hold harmless District, and any and all of its employees, officials and agents from and against any liability (including liability for claims, suits, actions, arbitration proceedings, administrative proceedings, regulatory proceedings, losses, expenses or costs of any kind, whether actual, alleged or threatened, including attorneys fees and costs, court costs, interest, defense costs, and expert witness fees), where the same arise out of, are a consequence of, or are in any way attributable to, in whole or in part, the performance of this Agreement by Consultant or by any individual or entity for which Consultant is legally liable, including but not limited to officers, agents, employees or subContractors of Consultant.

(c) <u>General Indemnification Provisions</u>. Consultant agrees to obtain executed indemnity agreements with provisions identical to those set forth here in this section from each and every subContractor or any other person or entity involved by, for, with or on behalf of Consultant in the performance of this agreement. In the event Consultant fails to obtain such indemnity obligations from others as required here, Consultant agrees to be fully responsible according to the terms of this section. Failure of District to monitor compliance with these requirements imposes no additional obligations on District and will in no way act as a waiver of any rights hereunder. This obligation to indemnify and defend District as set forth here is binding on the successors, assigns or heirs of Consultant and shall survive the termination of this agreement or this section.

(d) <u>Indemnification for Design Professional Services.</u> Notwithstanding anything herein to the contrary, to the fullest extent permitted by law for all design professional services arising under this Agreement, Consultant shall indemnify, protect, defend and hold harmless City and any and all of its officials, employees and agents ("Indemnified Parties") from and against any and all losses, liabilities, damages, costs and expenses, including attorney's fees and costs which arise out of, pertain to, or relate to the negligence, recklessness, or willful misconduct of the Consultant.

12. INSURANCE

Consultant shall maintain prior to the beginning of and for the duration of this Agreement insurance coverage as specified in Exhibit "B" attached hereto and incorporated herein as though set forth in full.

13. **INDEPENDENT CONSULTANT**

(a) Consultant is and shall at all times remain as to the District a wholly independent Consultant. The personnel performing the services under this Agreement on behalf of Consultant shall at all times be under Consultant's exclusive direction and control. Neither District nor any of its officers, employees, or agents shall have control over the conduct of Consultant or any of Consultant's officers, employees, or agents, except as set forth in this Agreement. Consultant shall not at any time or in any manner represent that it or any of its officers, employees, or agents are in any manner officers, employees, or agents of the District. Consultant shall not incur or have the power to incur any debt, obligation, or liability whatever against District, or bind District in any manner.

(b) No employee benefits shall be available to Consultant in connection with performance of this Agreement. Except for the fees paid to Consultant as provided in the Agreement, District shall not pay salaries, wages, or other compensation to Consultant for performing services hereunder for District. District shall not be liable for compensation or indemnification to Consultant for injury or sickness arising out of performing services hereunder.

14. UNDUE INFLUENCE

Consultant declares and warrants that no undue influence or pressure was or is used against or in concert with any officer or employee of the District in connection with the award, terms or implementation of this Agreement, including any method of coercion, confidential financial arrangement, or financial inducement. No officer or employee of the District will receive compensation, directly or indirectly, from Consultant, or from any officer, employee or agent of Consultant, in connection with the award of this Agreement or any work to be conducted as a result of this Agreement. Violation of this Section shall be a material breach of this Agreement entitling the District to any and all remedies at law or in equity.

15. NO BENEFIT TO ARISE TO LOCAL EMPLOYEES

No member, officer, or employee of District, or their designees or agents, and no public official who exercises authority over or responsibilities with respect to the project during his/her tenure or for one year thereafter, shall have any interest, direct or indirect,

in any agreement or sub-agreement, or the proceeds thereof, for work to be performed in connection with the project performed under this Agreement.

16. RELEASE OF INFORMATION/CONFLICTS OF INTEREST

(a) All information gained by Consultant in performance of this Agreement shall be considered confidential and shall not be released by Consultant without District's prior written authorization. Consultant, its officers, employees, agents, or subContractors, shall not without written authorization from the District Manager or unless requested by the District Attorney, voluntarily provide declarations, letters of support, testimony at depositions, response to interrogatories, or other information concerning the work performed under this Agreement or relating to any project or property located within the District. Response to a subpoena or court order shall not be considered "voluntary" provided Consultant gives District notice of such court order or subpoena.

(b) Consultant shall promptly notify District should Consultant, its officers, employees, agents, or subContractors be served with any summons, complaint, subpoena, notice of deposition, request for documents, interrogatories, request for admissions, or other discovery request, court order, or subpoena from any person or party regarding this Agreement and the work performed thereunder or with respect to any project or property located within the District. District retains the right, but has no obligation, to represent Consultant and/or be present at any deposition, hearing, or similar proceeding. Consultant agrees to cooperate fully with District and to provide the opportunity to review any response to discovery requests provided by Consultant. However, District's right to review any such response does not imply or mean the right by District to control, direct, or rewrite said response.

17. TIME FOR PERFORMANCE AND LIQUIDATED DAMAGES

Consultant shall undertake the performance of its obligation hereunder (whether by Consultant or its Subconsultants) in accordance with the schedule (the "Schedule") established by the parties and attached hereto as Exhibit "C" and incorporated herein by this reference. Consultant shall use reasonable diligence and all reasonable efforts to timely complete its work, according to the agreed upon Schedule.

Consultant shall not be considered in default of the Schedule for delays in performance caused by circumstances beyond the reasonable control of Consultant. Further, Consultant shall be entitled to an extension of time for completion of its work for delays caused by such circumstances which are beyond its reasonable control. For unexcused delays caused by Consultant, Consultant's failure to timely complete the work specified in this Agreement pursuant to the agreed upon Schedule may result in the assessment of liquidated damages of \$100.00 per working day, in accordance with California Government Code section 53069.85, for each working day of unexcused delay.

18. **NOTICES**

Any notice which either party may desire to give to the other party under this Agreement must be in writing and may be given either by (i) personal service, (ii) delivery by a reputable document delivery service, such as but not limited to, Federal Express, which provides a receipt showing date and time of delivery, or (iii) mailing in the United States Mail, certified mail, postage prepaid, return receipt requested, addressed to the address of the party as set forth below or at any other address as that party may later designate by notice:

To District:	Jerry Gruber, General Manager Cambria Community Services District PO Box 65 Cambria, CA 93428
To Consultant:	Carollo Engineers, Inc. Attn: Steve Swanback 2700 Ygnacio Valley Road, Ste. 300 Walnut Creek, CA 94598

19. ASSIGNMENT

The Consultant shall not assign the performance of this Agreement, nor any part thereof, without the prior written consent of the District.

20. GOVERNING LAW

The District and Consultant understand and agree that the laws of the State of California shall govern the rights, obligations, duties, and liabilities of the parties to this Agreement and also govern the interpretation of this Agreement. Any litigation concerning this Agreement shall take place in the superior or federal district court with jurisdiction over the District.

21. ENTIRE AGREEMENT

This Agreement contains the entire understanding between the parties relating to the obligations of the parties described in this Agreement. All prior or contemporaneous agreements, understandings, representations, and statements, or written, are merged into this Agreement and shall be of no further force or effect. Each party is entering into this Agreement based solely upon the representations set forth herein and upon each party's own independent investigation of any and all facts such party deems material.

22. <u>TIME</u>

District and Consultant agree that time is of the essence in this Agreement.

23. CONTENTS OF REQUEST FOR PROPOSALS

Consultant is bound by the contents of the District's Request for Proposals ("RFP") attached hereto as Exhibit "D" and incorporated herein by this reference. In the event of conflict between the requirements of the RFP and this Agreement, this Agreement shall take precedence.

24. CONSTRUCTION

The parties agree that each has had an opportunity to have their counsel review this Agreement and that any rule of construction to the effect that ambiguities are to be resolved against the drafting party shall not apply in the interpretation of this Agreement or any amendments or exhibits thereto. The captions of the sections are for convenience and reference only, and are not intended to be construed to define or limit the provisions to which they relate.

25. **AMENDMENTS**

Amendments to this Agreement <u>shall be in writing</u> and shall be made only with the mutual written consent of all of the parties to this Agreement.

26. AUTHORITY TO EXECUTE THIS AGREEMENT

The person or persons executing this Agreement on behalf of Consultant warrants and represents that he/she has the authority to execute this Agreement on behalf of the Consultant and has the authority to bind Consultant to the performance of its obligations hereunder.

[SIGNATURES ON FOLLOWING PAGE]

Page 8

IN WITNESS WHEREOF, the parties hereto have caused this Agreement to be executed the day and year first above written.

CAMBRIA COMMUNITY SERVICES CONSULTANT: DISTRICT

Corrolo Engineers, Inc.

By: _____

Jerome D. Gruber, General Manager

By: ______ Steven Swanback Its: Vice President

Attest:

Justine Harris, Interim District Clerk

Approved as to form:

Timothy J. Carmel, District Counsel

<u>EXHIBIT A</u>

CONSULTANT'S PROPOSAL

Page 10 105

EXHIBIT B

INSURANCE REQUIREMENTS

Prior to the beginning of and throughout the duration of the Work, Consultant will maintain insurance in conformance with the requirements set forth below. Consultant will use existing coverage to comply with these requirements. If that existing coverage does not meet the requirements set forth here, Consultant agrees to amend, supplement or endorse the existing coverage to do so. Consultant acknowledges that the insurance coverage and policy limits set forth in this section constitute the minimum amount of coverage required. Any insurance proceeds available to District in excess of the limits and coverage required in this agreement and which is applicable to a given loss, will be available to District.

Consultant shall provide the following types and amounts of insurance:

Commercial General Liability Insurance using Insurance Services Office "Commercial General Liability" policy from CG 00 01 or the <u>exact</u> equivalent. Defense costs must be paid in addition to limits. There shall be no cross liability exclusion for claims or suits by one insured against another. Limits are subject to review but in no event less than \$1,000,000 per occurrence.

Business Auto Coverage on ISO Business Auto Coverage from CA 00 01 including symbol 1 (Any Auto) or the exact equivalent. Limits are subject to review, but in no event to be less than \$1,000,000 per accident. If Consultant owns no vehicles, this requirement may be satisfied by a non-owned auto endorsement to the general liability policy described above. If Consultant or Consultant's employees will use personal autos in any way on this project, Consultant shall provide evidence of personal auto liability coverage for each such person.

Professional Liability or Errors and Omissions Insurance as appropriate shall be written on a policy form coverage specifically designated to protect against acts, errors or omissions of the Consultant and "Covered Professional Services" as designated in the policy must specifically include work performed under this agreement. The policy limit shall be no less than \$2,000,000 per claim and in the aggregate. The policy must "pay on behalf of" the insured and must include a provision establishing the insurer's duty to defend. The policy retroactive date shall be on or before the effective date of this agreement.

Insurance procured pursuant to these requirements shall be written by insurer that are admitted carriers in the state California and with an A.M. Bests rating of A- or better and a minimum financial size VII.

General conditions pertaining to provision of insurance coverage by Consultant. Consultant and District agree to the following with respect to insurance provided by Consultant:

1. Consultant agrees to have its insurer endorse the third party general liability coverage required herein to include as additional insureds District, its officials employees and agents, using standard ISO endorsement No. CG 2010. Consultant also agrees to require all Consultants, and subContractors to do likewise.

2. No liability insurance coverage provided to comply with this Agreement shall prohibit Consultant, or Consultant's employees, or agents, from waiving the right of subrogation prior to a loss. Consultant agrees to waive subrogation rights against District regardless of the applicability of any insurance proceeds, and to require all Consultants and subContractors to do likewise.

3. All insurance coverage and limits provided by Consultant and available or applicable to this agreement are intended to apply to the full extent of the policies. Nothing contained in this Agreement or any other agreement relating to the District or its operations limits the application of such insurance coverage.

4. None of the coverages required herein will be in compliance with these requirements if they include any limiting endorsement of any kind that has not been first submitted to District and approved of in writing.

5. No liability policy shall contain any provision or definition that would serve to eliminate so-called "third party action over" claims, including any exclusion for bodily injury to an employee of the insured or of any Consultant or subcontractor.

6. All coverage types and limits required are subject to approval, modification and additional requirements by the District, as the need arises. Consultant shall not make any reductions in scope of coverage (e.g. elimination of contractual liability or reduction of discovery period) that may affect District's protection without District's prior written consent.

7. Proof of compliance with these insurance requirements, consisting of certificates of insurance evidencing all of the coverages required and an additional insured endorsement to Consultant's general liability policy, shall be delivered to District at or prior to the execution of this Agreement. In the event such proof of any insurance is not delivered as required, or in the event such insurance is canceled at any time and no replacement coverage is provided, District has the right, but not the duty, to obtain any insurance it deems necessary to protect its interests under this or any other agreement and to pay the premium. Any premium so paid by District shall be charged to and promptly paid by Consultant or deducted from sums due Consultant, at District option.

8. Consultant shall provide 30 days prior written notice to District of any cancellation of coverage. Consultant agrees to require its insurer to modify such certificates to delete any exculpatory wording stating that failure of the insurer to mail written notice of cancellation imposes no obligation, or that any party will "endeavor" (as opposed to being required) to comply with the requirements of the certificate.

9. It is acknowledged by the parties of this agreement that all insurance coverage required to be provided by Consultant or any subContractor, is intended to apply first and on a primary, noncontributing basis in relation to any other insurance or self insurance available to District.

10. Consultant agrees to ensure that subContractors, and any other party involved with the project who is brought onto or involved in the project by Consultant, provide the same minimum insurance coverage required of Consultant. Consultant agrees to monitor and review all such coverage and assumes all responsibility for ensuring that such coverage is provided in conformity with the requirements of this section. Consultant agrees that upon request, all agreements with subContractors and others engaged in the project will be submitted to District for review.

11. Consultant agrees not to self-insure or to use any self-insured retentions or deductibles on any portion of the insurance required herein and further agrees that it will not allow any Consultant, subContractor, Architect, Engineer or other entity or person in any way involved in the performance of work on the project contemplated by this agreement to self-insure its obligations to District. If Consultant's existing coverage includes a deductible or self-insured retention, the deductible or self-insured retention must be declared to the District. At the time the District shall review options with the Consultant, which may include reduction or elimination of the deductible or self-insured retention, substitution of other coverage, or other solutions.

12. The District reserves the right at any time during the term of the contract to change the amounts and types of insurance required by giving the Consultant ninety (90) days advance written notice of such change. If such change results in substantial additional cost to the Consultant, the District will negotiate additional compensation proportional to the increase benefit to District.

13. For purposes of applying insurance coverage only, this Agreement will be deemed to have been executed immediately upon any party hereto taking any steps that can be deemed to be in furtherance of or towards performance of this Agreement.

14. Consultant acknowledges and agrees that any actual or alleged failure on the part of District to inform Consultant of non-compliance with any insurance requirements in no way imposes any additional obligations on District nor does it waive any rights hereunder in this or any other regard.

15. Consultant will renew the required coverage annually as long as District, or its employees or agents face an exposure from operations of any type pursuant to

this agreement. This obligation applies whether or not the agreement is canceled or terminated for any reason. Termination of this obligation is not effective until District executes a written statement to that effect.

16. Consultant shall provide proof that policies of insurance required herein expiring during the term of this Agreement have been renewed or replaced with other policies providing at least the same coverage. Proof that such coverage has been ordered shall be submitted prior to expiration. A coverage binder or letter from Consultant's insurance agent to this effect is acceptable. A certificate of insurance and/or additional insured endorsement as required in these specifications applicable to the renewing or new coverage must be provided to District within five days of the expiration of the coverages.

17. The provisions of any workers' compensation or similar act will not limit the obligations of Consultant under this agreement. Consultant expressly agrees not to use any statutory immunity defenses under such laws with respect to District, its employees, officials and agents.

18. Requirements of specific coverage features or limits contained in this section are not intended as limitations on coverage, limits or other requirements nor as a waiver of any coverage normally provided by any given policy. Specific reference to a given coverage feature is for purposes of clarification only as it pertains to a given issue, and is not intended by any party or insured to be limiting or all-inclusive.

19. These insurance requirements are intended to be separate and distinct from any other provision in this agreement and are intended by the parties here to be interpreted as such.

20. The requirements in this Section supersede all other sections and provisions of this Agreement to the extent that any other section or provision conflicts with or impairs the provisions of this Section.

21. Consultant agrees to be responsible for ensuring that no contract used by any party involved in any way with the project reserves the right to charge District or Consultant for the cost of additional insurance coverage required by this agreement. Any such provisions are to be deleted with reference to District. It is not the intent of District to reimburse any third party for the cost of complying with these requirements. There shall be no recourse against District for payment of premiums or other amounts with respect thereto.

22. Consultant agrees to provide immediate notice to District of any claim or loss against Consultant arising out of the work performed under this agreement. District assumes no obligation or liability by such notice, but has the right (but not the duty) to monitor the handling of any such claim or claims if they are likely to involve District.

EXHIBIT C

<u>SCHEDULE</u>

Page 15 110

EXHIBIT D

DISTRICT'S REQUEST FOR PROPOSALS

Page 16 111

CAMBRIA COMMUNITY SERVICES DISTRICT

TO: Board of Directors

AGENDA NO. 7.G.

FROM: Jerry Gruber, General Manager

Meeting Date: May 22, 2014	Subject: Discussion and Consideration of an Appropriation of an Additional \$500,000 from General Fund Reserves for Purchase by CDM Smith of Emergency Water Supply Equipment and Authorization to Execute a Design Build Agreement with CDM Constructors Inc.

RECOMMENDATIONS:

Approve an Appropriation of an Additional \$500,000 from General Fund Reserves for Purchase of Emergency Water Supply Equipment by CDM Smith and Authorize Execution of a Design Build Agreement with CDM Constructors Inc., Subject to Approval of the Terms and Conditions of the Agreement by the General Manager and District Counsel.

FISCAL IMPACT:

The additional \$500,000 would come from the District's General Reserves. As of the April 30, 2014 Finance Manager's Report, the LAIF Balance was \$3,801,318. Reducing this figure by the previously-approved task orders totaling \$1,419,686 results in a net balance of \$2,381,632. If the Board approves an additional \$500,000, the reserve will be reduced to \$1,881,632.

DISCUSSION:

On January 30, 2014, CCSD Board of Directors authorized the use of emergency contract procedures and further authorized the General Manager to utilize up to \$500,000 from General Fund Reserves to develop and complete an Emergency Water Supply Project as quickly as possible. Subsequently, at the April, 2014 Board meeting an additional \$919,686 was authorized for the Emergency Water Supply Project. CDM Smith has now requested an additional \$500,000 so that they can begin to purchase equipment necessary for the Emergency Water Supply Project in order to meet the Board's objective of getting the project online as soon as possible.

In addition, Task Order 4 is for the actual construction of the project. In order to move forward, CDM Smith has advised that while the current work that is being performed under Task Orders 1 - 3 has been under the existing agreement with CDM Smith Inc., a new agreement with their construction affiliate, CDM Constructors Inc. is required for Task Order 4. Accordingly, they have provided staff with a draft of their standard Design Build Agreement and have requested

that the additional funding be authorized to keep the project moving until final funding is secured. Staff has requested that District Counsel review the agreement, but that review is not complete at this time. Given the very tight time frames associated with this emergency project, staff is recommending that the Board of Directors authorize execution of the agreement by the Board President, subject to the terms and conditions approved by the General Manager and District Counsel.

As the Board is aware, we are continuing to work with the Interim Finance Manager in order to determine the most financially viable option for the District to fully fund the Emergency Water Supply Project, without further depleting the District's overall General Fund Reserves.

BOARD ACTION:	Date	Approved:	Denied: _			
UNANIMOUS:	BAHRINGER	_ ROBINETTE	THOMPSON	_CLIFT	_RICE_	

2

CAMBRIA COMMUNITY SERVICES DISTRICT

TO: Board of Directors

AGENDA NO. **8.A.**

FROM: Jerry Gruber, General Manager

Meeting Date:	May 22, 2014	Subject:	CONTINUED PUBLIC HEARING REGARDING ENHANCED WATER CONSERVATION MEASURES, RESTRICTIONS ON USE OF
			RESTRICTIONS ON USE OF POTABLE WATER, AND MAXIMUM WATER USE ALLOTMENTS

RECOMMENDATIONS:

Staff recommends that the Board of Directors continue its consideration of issues related to revising the enhanced water conservation measures, restrictions on the use of potable water, and maximum water use allotments.

Since this is a continued public hearing, staff recommends that the Board of Directors:

- 1. Open the Public Hearing;
- 2. Receive public testimony;
- 3. Close the Public Hearing;
- 4 . Provide any appropriate direction to staff.

FISCAL IMPACT:

The exact impact of implementing any additional changes to the maximum water use allotments cannot be determined at this time. Depending on the changes, water revenues could decrease as a result of less water being used due to further revisions to the enhanced water conservation measures, however, other modifications may result in more water being used by those uses than under the previously approved allotments. Additional staff time will be required to administer these changes to the program.

DISCUSSION:

At the April 24, 2014 meeting, the Board of Directors considered potential changes to the water allotments for commercial uses, residential uses and vacation rentals. After discussion, the Board of Directors adopted Resolution 10-2014, modifying the language for determining the allotment for commercial uses to provide as follows:

"Commercial Uses. The maximum water use allotment for all commercial uses shall be 80% of the actual average monthly water usage measured during the same monthly billing periods for the previous three (3) years that were used preceding implementation of this Stage 3 Water Shortage Emergency Condition. In the event a commercial use has not previously had an EDU allocation determined, the general manager shall determine and assign the EDU allocation according to the criteria provided in <u>Title 8</u> of the CCSD Municipal Code, as subsequently amended or replaced. "

No changes were made to the allotments for residential uses and no new category or allotment was created for vacation rentals.

At the Board meeting the Board discussed the timing of the change, as well as the fact that more data would be available when the March/April bills have been finalized so the impact of the restrictions and allotments can be further assessed after the first billing cycle with the restrictions in place. Accordingly, it was requested that this item be brought back on the May Board agenda for further discussion and consideration. On that basis, the April 24, 2014 public hearing was continued and staff was directed to provide additional information for the Board's consideration at the May 22, 2014 meeting.

During the March/April billing period, water sales were reduced by 46.63% and equaled 24,917 units. Last year during the same billing period water sales equaled 44,201 units.

The revenue reduction for water sales equals approximately \$6000 which is due in part to the surcharge/penalties offsetting the reduction in revenue. Penalties for this billing period equal \$70,706.55. Wastewater revenue reduction is approximately \$16,000. The total revenue reduction for water and wastewater revenue equals approximately \$22,000.

The number of accounts which incurred a penalty for excessive water use is 430. Residential accounts were the majority of these accounts and total 388; vacation rentals made up 80 of the 388 residential accounts. The remaining 42 penalized accounts were Commercial.

As staff has previously advised, since 2002, the adoption of water use restrictions has been based upon the CCSD's existing declared Water Code Section 350 water shortage emergency. In this respect, Water Code Section 353 authorizes the Board to adopt regulations and restrictions on the delivery of water which will conserve the water supply for the greatest public benefit. Also, Water Code Sections 375, et seq., provides the authority for the District to adopt and enforce water conservation measures to reduce the quantity of water being used in order to conserve water supplies, and a public hearing is required to be held prior to adopting any resolution under Section 375. Since this is a continued public hearing, if additional changes are desired the Board can give staff direction so a resolution can be prepared for Board consideration at its next meeting.

BOARD ACTION:	Date	Approv	ved:	Denied:		
UNANIMOUS:	_BAHRINGER	_ ROBINETTE _	THOMPSON	CLIFT	RICE	_

2

CAMBRIA COMMUNITY SERVICES DISTRICT

TO:	Board of Directors		AGENDA NO. 8.B.
FROM:	Jerry Gruber, General Mana Tracy Fuller, Interim Finana	•	
Meeting Date	e: May 22, 2014	Subject:	Discussion and Consideration to Confirm Itemized Report of Water and Wastewater Standby or Availability Charges as Provided in Government Code §61124(b) and Consideration to Adopt Resolution 17-2014 Confirming Water and Wastewater Standby or Availability Charges for Fiscal Year 2014/2015

RECOMMENDATION:

- 1. Receive itemized report of Water and Wastewater Standby or Availability Charges.
- 2. Open Public Hearing.
- 3. Take Public Testimony.
- 4. Close Public Hearing.
- 5. Discussion.
- 6. Adopt Resolution 17-2014 confirming the itemized report (Exhibit "A" to the Resolution) describing each parcel and the amount of water and wastewater standby or availability charges to be assessed against each parcel for Fiscal Year 2014/2015.

FISCAL IMPACT:

Standby/Availability Charge	Estimated Revenue for FY 2014/2015
Water	\$ 175,000
Wastewater	\$ 115,000

DISCUSSION:

Attached is proposed Resolution No. 17-2014 for review and adoption after the public hearing is held. The Board previously adopted Resolution 09-2014, which established the standby and availability annual charges at \$45 for water and \$30 for wastewater for properties of one (1) acre or less with higher fees for properties over one (1) acre as described in the attached Financial Report. The specific fee schedule is shown on page 1 of the attached Financial Report.

The itemized report of water and wastewater standby or availability charges by parcel has been and will continue to be available for review at the CCSD office and is available today at this hearing.

Attachments: Water and Wastewater Standby or Availability Charges Financial Report Resolution 17-2014 Confirming CCSD Water and Wastewater Standby or Availability Charges							
BOARD ACTIO	ON:	Date	Арр	roved:	_ De	nied:	
UNANIMOUS:		BAHRINGER	_ROBINETTE	THOMPSO	N	_CLIFT	RICE

Water and Wastewater Standby or Availability Charges

Financial Report

Legislative Background

State Government Code § 61124 allows the Cambria Community Services (CCSD) to continue to annually levy the maximum of \$45 water standby or availability charges per acre of land within the CCSD, and a maximum of \$30 wastewater standby or availability charges per acre within the CCSD that were imposed prior to the adoption of Proposition 218. Any increase in the charges would require compliance with the notice, protest, and hearing procedures contained in Government Code Section 53753, which is the procedure for approval of assessments under Proposition 218. Accordingly, no changes are proposed. The procedure being followed at today's hearing will provide for the charges being collected on the tax rolls.

The CCSD has determined that the following fee schedule is consistent with the legal standard that the fee not be discriminatory or excessive and does not exceed the reasonable cost of the proportional benefit received by each parcel from the improvements funded by the fees:

Water Standby or Availability Charges

- a. For all parcels of one (1) acre or less: \$45.00
- b. For all un-subdivided land of more than one (1) acre: \$45.00 plus \$1.35 per acre over one acre.
- c. For all subdivided land of more than one (1) acre:
 - (1) For the first ten (10) acres, \$45.00 per acre.
 - (2) For all such land over the first ten (10) acres, \$1.35 per acre.

Wastewater Standby or Availability Charges

- a. For all parcels of one (1) acre or less: \$30.00
- b. For all un-subdivided land of more than one (1) acre: \$30.00 plus \$0.90 per acre over one (1) acre.
- c. For all subdivided land of more than one (1) acre:
 - (1) For the first ten (10) acres: \$30.00 per acre.
 - (2) For all such land over the first ten (10) acres: \$0.90 per acre.

These charges do not exceed what the CCSD was charging in November 1996. Therefore, the imposition of the fees is exempt from the requirements of Proposition 218.

Estimated revenues from these sources during the CCSD's Fiscal Year 2014/2015 are as follows:

Ø	Water	\$ 175,000
Ø	Wastewater	\$ 115,000

The revenue projections are based on charging all improved property owners within the CCSD and all unimproved property owners with positions.

CCSD Policy Summary

In 1987 Government Code §61765.12 did not restrict the use of the standby/availability charges, but Proposition 218 indicates they must be used for "the capital costs or maintenance and operation expenses for sidewalks, streets, sewers, water, flood control, drainage systems or vector control." (California Constitution, Article XIII D, § 4.) In 1990, the Board established a policy whereby the standby and availability charges help fund the CCSD's Capital Improvement Program (CIP). On January 19, 2012, the Board amended this policy so that "Water and Wastewater Standby or Availability revenue is to be spent on maintaining, repairing and/or improving the respective fund's infrastructure. Specifically, these funds shall be spent on CIP, Major Maintenance or Capital Outlay projects."

Fiscal Year 2012/2013 Actual and FY 2013/2014 Estimated Revenues & Expenditures

A summary follows of FY 2012/2013 actual and FY 2013/2014 projected Water and Wastewater revenues and expenditures for CIP, Major Maintenance or Capital Outlay projects.

As indicated, standby or availability revenue is needed to finance the maintenance and improvements of the funds' infrastructure, particularly since connection fee revenue declined sharply since the implementation of the Water Code 350 Water Moratorium in 2001 and has been virtually non-existent in the most recent years.

Eliminating the standby and availability charges would eliminate a critical source of funding for infrastructure projects.

Fiscal Year 2012/2013 infrastructure funding sources and expenditures were as follows:

	WATER FUND	WASTEWATER FUND
Standby Availability Revenue Revenue from Operations Connection Fee Revenue	\$ 176,367 29,957 48,825	\$ 116,469 -0- 46,764
Transfer from Reserves	170,896	0
Total Funding Sources	<u>\$ 426,045</u>	<u>\$ 163,233</u>
Infrastructure Expenditures*	<u>\$ 426,045</u>	\$ 96,297
Transfer to Reserves	<u>\$ -0-</u>	\$ 66,936

*Represents sum of Capital/Capital Outlay and Major Maintenance projects.

Fiscal Year 2013/2014 estimated infrastructure funding sources and expenditures are as follows:

	WATER FUND	WASTEWATER FUND
Standby Availability Revenue	\$ 175,000	\$ 115,000
Revenue from Operations	-0-	-0-
Transfer from Reserves	102,774	212,485
Connection Fee Revenue	58,590	39,059
Loan from General Fund	500,000	-0-
Transfer from General Fund	174,495	
Total Funding Sources	<u>\$1,010,859</u>	\$ 366,544
Infrastructure Expenditures*	<u>\$1,010,859</u>	\$ 366,544
Transfer to Reserves	<u>\$ -0</u>	\$-0

*Represents sum of Capital/Capital Outlay and Major Maintenance projects.

The CCSD has identified a number of priority Water and Wastewater CIP, Major Maintenance and Capital Outlay Projects, including:

- Ø Emergency Water Supply
- Ø Rodeo Grounds Pump Station Relocation
- Ø Fiscalini Water Storage Tank
- Ø WWTP/Collection System Improvements and Upgrades
- Ø Water Distribution System Improvements and Upgrades
- Ø Stuart Street Tank Replacement

The proposed project list underscores the importance of having the maximum standby and availability charges in place. Failure to do further restricts an already slim revenue stream and may result in the inability of the CCSD to support current and future debt service associated with capital projects and/or limits the CCSD's ability to obtain long term financing of its projects in addition to being unable to fund infrastructure maintenance and improvements.

Failure to adopt Resolution 17-2014 will result in an estimated reduction of \$175,000 in Water Enterprise revenues and \$115,000 in Wastewater Enterprise revenues for Fiscal Year 2014/2015.

RESOLUTION 17-2014 May 22, 2014

RESOLUTION CONFIRMING ITEMIZED REPORT OF WATER AND WASTEWATER STANDBY OR AVAILABILITY CHARGES

WHEREAS, by Resolution No. 09-2013 the Board of Directors of the Cambria Community Services District (CCSD) fixed the Water and Wastewater Standby or Availability Charges for all parcels within the CCSD, with the exclusion of those unimproved properties that have not been issued an "Intent to Serve" letter or connection permit, for Fiscal Year 2013/2014; and

WHEREAS, pursuant to Government Code § 61124, the CCSD may continue to collect standby charges established in accordance former Chapter 1 (commencing with Government Code Section 61750) of the former Part 6 of the former Division 1 in successive years ; and

WHEREAS, the General Manager has filed with the District Clerk a report describing each parcel and the amount of Water and Wastewater Standby or Availability Charges to be assessed against each parcel for the Fiscal Year 2014-2015, which report is designated as Exhibit "A" and is incorporated herein by reference as though here fully set forth;

WHEREAS, at 12:30 PM, on April 24, 2014 and 12:30 PM on May 22, 2014, at the Veterans Memorial Building, 1000 Main Street, Cambria, California, the time and place set forth in the notices of public hearing concerning the placing of annual water and wastewater standby or availability charges on the tax rolls, any person interested, including all persons owning property within the District, were given the opportunity to appear and be heard concerning this matter.

NOW, THEREFORE, BE IT RESOLVED by the Board of Directors of the Cambria Community Services District, as follows:

1. The recitals set forth hereinabove are true, correct and valid.

2. Said itemized report, Exhibit "A", copies of which are on file in the office of the Cambria Community Services District and are available there for public inspection, be and is hereby ordered confirmed in the form set forth in said Exhibit "A".

3. The CCSD General Manager, or his designee, shall transmit a copy of this Resolution to the County Auditor.

4. The County Auditor and the County Tax Collector be and hereby are authorized and directed to do all acts necessary and proper to place on the 2014/2015 tax rolls the respective assessments set forth in said confirmed itemized report Exhibit "A" and to collect these Water and Wastewater Standby or Availability Charges on the property tax bill, along with such administrative charges allowed by law.

5. As a result of the confirmation of said itemized report, Exhibit "A", the amounts of the Water and Wastewater Standby or Availability Charges set forth in said itemized report are thereby made special assessments and shall become liens against the respective parcels of real property in the Cambria Community Services District.

6. This Resolution shall take effect immediately upon its adoption.

The foregoing Resolution was adopted at a Regular Meeting of the Board of Directors of the Cambria Community Services District held on May 22, 2014.

By unanimous vote on the motion of Director _____, seconded by Director _____, Resolution No. 17-2014 is adopted at the Regular Meeting of the Board of Directors this 22nd day of May 2014.

James Bahringer, President Board of Directors

ATTEST:

APPROVED AS TO FORM:

Justine Harris Interim District Clerk Timothy J. Carmel District Counsel

013.081.052 013.081.075 013.081.078 013.081.081 013.081.082 013.084.002 013.084.002 013.084.002 013.084.002 013.084.002 013.084.002 013.084.005 013.084.007 013.084.009 013.084.009 013.084.010 013.084.010 013.084.012 013.084.012 013.084.012 013.084.012 013.084.014 013.084.020 013.084.021 013.084.022 013.084.023 013.084.024 013.084.025 013.084.025 013.084.026 013.084.027 013.084.028 013.084.031 013.084.033 013.084.033 013.084.034 013.084.037 013.084.043 013.084.044 013.084.045 013.084.044 013.084.045 013.084	\$45.00 \$45.00 \$45.00 \$45.00 \$46.34 \$46.34 \$46.34 \$46.34 \$46.34 \$45.00 \$45.00 \$45.00 \$46.34 \$46.34 \$45.00 \$46.34 \$45.00 \$46.34 \$45.00 \$446.34 \$45.00 \$45.00 \$445.00 \$445.00 \$445.00 \$45.00 \$45.00 \$45.00 \$45.00 \$45.00 \$45.00 \$45.00 \$45.00 \$46.34 \$46.34 \$46.34 \$46.34	
013.081.078 013.081.081 013.081.082 013.084.001 013.084.002 013.084.005 013.084.007 013.084.008 013.084.009 013.084.009 013.084.010 013.084.012 013.084.012 013.084.016 013.084.019 013.084.020 013.084.021 013.084.022 013.084.023 013.084.024 013.084.025 013.084.026 013.084.027 013.084.028 013.084.029 013.084.031 013.084.032 013.084.033 013.084.034 013.084.037 013.084.038 013.084.037 013.084.043 013.084.044 013.084.044 013.084.044 013.084.044 013.084.045 013.084.044 013.084.045 013.084.044 013.084.045 013.084	\$61.20 \$45.00 \$45.00 \$46.34 \$46.34 \$46.34 \$45.00 \$46.34 \$45.00 \$45.00 \$46.34 \$46.34 \$46.34 \$46.34 \$45.00 \$46.34 \$45.00 \$45.00 \$45.00 \$45.00 \$45.00 \$45.00 \$45.00 \$45.00 \$45.00 \$45.00 \$46.34 \$46.34 \$46.34	
013.081.081 013.081.082 013.084.001 013.084.002 013.084.005 013.084.007 013.084.008 013.084.009 013.084.009 013.084.010 013.084.010 013.084.012 013.084.012 013.084.012 013.084.012 013.084.012 013.084.012 013.084.012 013.084.021 013.084.022 013.084.023 013.084.024 013.084.025 013.084.026 013.084.027 013.084.029 013.084.031 013.084.032 013.084.033 013.084.034 013.084.037 013.084.038 013.084.043 013.084.044 013.084.045 013.084.044 013.084.044 013.084.045 013.084.044 013.084.045 013.084.047 013.084.048 013.084	\$45.00 \$46.34 \$46.34 \$46.34 \$46.34 \$45.00 \$46.34 \$45.00 \$45.00 \$46.34 \$46.34 \$46.34 \$45.00 \$46.34 \$45.00 \$46.34 \$45.00 \$45.00 \$45.00 \$45.00 \$45.00 \$45.00 \$45.00 \$45.00 \$46.34 \$46.34 \$46.34	
013.081.082 013.084.001 013.084.002 013.084.005 013.084.007 013.084.008 013.084.009 013.084.009 013.084.009 013.084.010 013.084.010 013.084.012 013.084.012 013.084.012 013.084.012 013.084.019 013.084.020 013.084.021 013.084.021 013.084.022 013.084.022 013.084.023 013.084.025 013.084.025 013.084.026 013.084.027 013.084.027 013.084.029 013.084.031 013.084.032 013.084.032 013.084.033 013.084.033 013.084.034 013.084.034 013.084.034 013.084.043 013.084.043 013.084.043 013.084.044 013.084.044 013.084.045 013.084.044 013.084.047 013.084.047 013.084.048 013.084.048 013.084.049 013.084.049 013.084.049 013.084.049 013.084.049	\$45.00 \$46.34 \$46.34 \$45.00 \$46.34 \$45.00 \$45.00 \$45.00 \$46.34 \$46.34 \$46.34 \$45.00 \$46.34 \$45.00 \$46.34 \$45.00 \$45.00 \$45.00 \$45.00 \$45.00 \$45.00 \$46.34 \$45.00 \$46.34 \$46.34 \$46.34	
013.084.001 013.084.002 013.084.005 013.084.007 013.084.008 013.084.009 013.084.009 013.084.010 013.084.010 013.084.010 013.084.010 013.084.010 013.084.012 013.084.012 013.084.010 013.084.020 013.084.021 013.084.022 013.084.023 013.084.024 013.084.025 013.084.026 013.084.027 013.084.028 013.084.029 013.084.031 013.084.032 013.084.033 013.084.034 013.084.037 013.084.043 013.084.043 013.084.044 013.084.045 013.084.047 013.084.048 013.084.047 013.084.048 013.084.049 013.084.049 013.084.049	\$46.34 \$46.34 \$45.00 \$46.34 \$45.00 \$45.00 \$45.00 \$46.34 \$46.34 \$45.00 \$46.34 \$45.00 \$445.00 \$445.00 \$45.00 \$45.00 \$45.00 \$45.00 \$45.00 \$45.00 \$445.4 \$45.00 \$45.00 \$46.34 \$46.34 \$46.34	
013.084.002 013.084.005 013.084.008 013.084.009 013.084.009 013.084.010 013.084.012 013.084.012 013.084.016 013.084.020 013.084.021 013.084.022 013.084.023 013.084.024 013.084.025 013.084.026 013.084.027 013.084.029 013.084.031 013.084.032 013.084.033 013.084.034 013.084.034 013.084.034 013.084.034 013.084.034 013.084.037 013.084.040 013.084.043 013.084.044 013.084.044 013.084.045 013.084.047 013.084.047 013.084.048 013.084.049 013.084.049	\$46.34 \$45.00 \$46.34 \$45.00 \$45.00 \$45.00 \$46.34 \$46.34 \$46.34 \$45.00 \$46.34 \$45.00 \$46.34 \$45.00 \$45.00 \$45.00 \$45.00 \$45.00 \$45.00 \$46.34 \$46.34 \$46.34 \$46.34	
013.084.005 013.084.007 013.084.009 013.084.009 013.084.010 013.084.012 013.084.012 013.084.012 013.084.019 013.084.020 013.084.021 013.084.022 013.084.023 013.084.024 013.084.025 013.084.026 013.084.027 013.084.027 013.084.028 013.084.029 013.084.031 013.084.032 013.084.033 013.084.033 013.084.034 013.084.037 013.084.038 013.084.040 013.084.043 013.084.044 013.084.045 013.084.047 013.084.048 013.084.049 013.084.049 013.084.049	\$45.00 \$46.34 \$45.00 \$45.00 \$45.00 \$46.34 \$46.34 \$46.34 \$46.34 \$45.00 \$46.34 \$45.00 \$45.00 \$45.00 \$45.00 \$45.00 \$45.00 \$46.34 \$46.34 \$46.34 \$46.34 \$45.00 \$46.34	
013.084.007 013.084.008 013.084.009 013.084.010 013.084.012 013.084.012 013.084.016 013.084.019 013.084.020 013.084.021 013.084.022 013.084.023 013.084.023 013.084.024 013.084.025 013.084.026 013.084.027 013.084.029 013.084.029 013.084.030 013.084.031 013.084.032 013.084.033 013.084.034 013.084.037 013.084.038 013.084.040 013.084.043 013.084.044 013.084.045 013.084.044 013.084.045 013.084.047 013.084.048 013.084.049 013.084.049 013.084.049	\$46.34 \$45.00 \$45.00 \$46.34 \$46.34 \$46.34 \$46.34 \$46.34 \$46.34 \$45.00 \$46.34 \$45.00 \$45.00 \$45.00 \$45.00 \$45.00 \$46.34 \$46.34 \$46.34 \$46.34 \$45.00 \$45.00 \$45.00 \$45.00 \$45.00 \$45.00 \$45.00	
013.084.008 013.084.009 013.084.010 013.084.012 013.084.016 013.084.019 013.084.020 013.084.021 013.084.022 013.084.023 013.084.024 013.084.025 013.084.026 013.084.027 013.084.029 013.084.029 013.084.030 013.084.031 013.084.032 013.084.033 013.084.034 013.084.035 013.084.036 013.084.037 013.084.043 013.084.044 013.084.045 013.084.044 013.084.045 013.084.047 013.084.048 013.084.049 013.084.049 013.084.049 013.084.049	\$45.00 \$45.00 \$46.34 \$46.34 \$46.34 \$46.34 \$46.34 \$45.00 \$46.34 \$45.00 \$45.00 \$45.00 \$45.00 \$45.00 \$45.00 \$45.00 \$46.34 \$46.34 \$46.34 \$46.34 \$45.00 \$45.00 \$45.00 \$45.00 \$45.00 \$45.00	
013.084.009 013.084.010 013.084.012 013.084.016 013.084.019 013.084.020 013.084.021 013.084.022 013.084.023 013.084.024 013.084.025 013.084.026 013.084.027 013.084.029 013.084.031 013.084.032 013.084.033 013.084.034 013.084.035 013.084.034 013.084.035 013.084.034 013.084.035 013.084.040 013.084.043 013.084.044 013.084.045 013.084.044 013.084.045 013.084.047 013.084.048 013.084.049 013.084.049 013.084.049 013.084.049	\$45.00 \$45.00 \$46.34 \$46.34 \$45.00 \$46.34 \$45.00 \$45.00 \$45.00 \$45.00 \$45.00 \$45.00 \$45.00 \$46.34 \$46.34 \$46.34 \$46.34 \$46.34 \$45.00 \$45.00 \$45.00 \$45.00 \$45.00 \$45.00	
013.084.010 013.084.012 013.084.016 013.084.019 013.084.020 013.084.021 013.084.023 013.084.023 013.084.024 013.084.025 013.084.026 013.084.027 013.084.029 013.084.031 013.084.032 013.084.033 013.084.034 013.084.035 013.084.036 013.084.037 013.084.038 013.084.043 013.084.044 013.084.045 013.084.045 013.084.047 013.084.048 013.084.049 013.084.0450	\$45.00 \$46.34 \$46.34 \$45.00 \$46.34 \$45.00 \$45.00 \$45.00 \$45.00 \$45.00 \$45.00 \$45.00 \$46.34 \$46.34 \$46.34 \$46.34 \$46.34 \$45.00 \$45.00 \$45.00 \$45.00 \$45.00 \$45.00 \$45.00	
013.084.012 013.084.016 013.084.019 013.084.020 013.084.021 013.084.022 013.084.023 013.084.024 013.084.025 013.084.026 013.084.027 013.084.029 013.084.030 013.084.031 013.084.032 013.084.033 013.084.034 013.084.035 013.084.036 013.084.037 013.084.043 013.084.043 013.084.043 013.084.043 013.084.044 013.084.045 013.084.045 013.084.047 013.084.048 013.084.049 013.084.049 013.084.049	\$46.34 \$46.34 \$45.00 \$46.34 \$45.00 \$45.00 \$45.00 \$45.00 \$45.00 \$45.00 \$46.34 \$46.34 \$46.34 \$46.34 \$46.34 \$46.34 \$46.34 \$45.00 \$45.00 \$45.00 \$45.00 \$45.00 \$45.00	
013.084.016 013.084.019 013.084.020 013.084.021 013.084.022 013.084.023 013.084.024 013.084.025 013.084.026 013.084.027 013.084.029 013.084.031 013.084.032 013.084.033 013.084.034 013.084.033 013.084.034 013.084.035 013.084.036 013.084.037 013.084.040 013.084.043 013.084.043 013.084.043 013.084.044 013.084.045 013.084.045 013.084.047 013.084.048 013.084.049 013.084.049 013.084.049	\$46.34 \$45.00 \$46.34 \$45.00 \$45.00 \$45.00 \$45.00 \$45.00 \$45.00 \$45.00 \$46.34 \$46.34 \$46.34 \$46.34 \$45.00 \$45.00 \$45.00 \$45.00 \$45.00 \$45.00 \$45.00	
013.084.019 013.084.020 013.084.021 013.084.022 013.084.023 013.084.024 013.084.025 013.084.026 013.084.027 013.084.029 013.084.030 013.084.031 013.084.032 013.084.033 013.084.034 013.084.037 013.084.038 013.084.040 013.084.043 013.084.044 013.084.045 013.084.047 013.084.048 013.084.049 013.084.045	\$45.00 \$46.34 \$45.00 \$45.00 \$45.00 \$45.00 \$45.00 \$45.00 \$45.00 \$46.34 \$46.34 \$46.34 \$46.34 \$45.00 \$45.00 \$45.00 \$45.00 \$45.00 \$45.00	
013.084.020 013.084.021 013.084.022 013.084.023 013.084.023 013.084.024 013.084.025 013.084.026 013.084.027 013.084.029 013.084.029 013.084.030 013.084.031 013.084.032 013.084.033 013.084.034 013.084.037 013.084.038 013.084.040 013.084.043 013.084.043 013.084.044 013.084.045 013.084.045 013.084.047 013.084.048 013.084.045 013.084.045 013.084.045 013.084.045	\$46.34 \$45.00 \$45.00 \$46.34 \$45.00 \$45.00 \$45.00 \$45.00 \$46.34 \$46.34 \$46.34 \$46.34 \$45.00 \$45.00 \$45.00 \$45.00 \$45.00 \$45.00	
013.084.021 013.084.022 013.084.023 013.084.024 013.084.025 013.084.026 013.084.027 013.084.029 013.084.030 013.084.031 013.084.032 013.084.033 013.084.034 013.084.037 013.084.038 013.084.040 013.084.043 013.084.043 013.084.044 013.084.045 013.084.047 013.084.048 013.084.049 013.084.0450	\$45.00 \$45.00 \$46.34 \$45.00 \$45.00 \$45.00 \$45.00 \$46.34 \$46.34 \$46.34 \$46.34 \$45.00 \$45.00 \$45.00 \$45.00 \$45.00 \$45.00	
013.084.022 013.084.023 013.084.024 013.084.025 013.084.026 013.084.027 013.084.029 013.084.030 013.084.031 013.084.032 013.084.033 013.084.034 013.084.035 013.084.036 013.084.037 013.084.038 013.084.043 013.084.043 013.084.043 013.084.044 013.084.045 013.084.047 013.084.048 013.084.049 013.084.0450	\$45.00 \$46.34 \$45.00 \$45.00 \$45.00 \$46.34 \$46.34 \$46.34 \$46.34 \$45.00 \$45.00 \$45.00 \$45.00 \$45.00 \$45.00	
013.084.023 013.084.024 013.084.025 013.084.026 013.084.027 013.084.029 013.084.030 013.084.031 013.084.032 013.084.033 013.084.034 013.084.037 013.084.038 013.084.040 013.084.043 013.084.043 013.084.044 013.084.045 013.084.047 013.084.048 013.084.049 013.084.049	\$46.34 \$45.00 \$45.00 \$45.00 \$46.34 \$46.34 \$46.34 \$46.34 \$45.00 \$45.00 \$45.00 \$45.00 \$46.34 \$46.34	
013.084.024 013.084.025 013.084.026 013.084.027 013.084.029 013.084.030 013.084.031 013.084.032 013.084.033 013.084.034 013.084.037 013.084.040 013.084.043 013.084.043 013.084.043 013.084.044 013.084.045 013.084.047 013.084.048 013.084.049 013.084.0450	\$46.34 \$45.00 \$45.00 \$45.00 \$46.34 \$46.34 \$46.34 \$46.34 \$45.00 \$45.00 \$45.00 \$45.00 \$46.34 \$46.34	
013.084.024 013.084.025 013.084.026 013.084.027 013.084.029 013.084.030 013.084.031 013.084.032 013.084.033 013.084.034 013.084.037 013.084.040 013.084.043 013.084.043 013.084.043 013.084.044 013.084.045 013.084.047 013.084.048 013.084.049 013.084.0450	\$45.00 \$45.00 \$45.00 \$46.34 \$46.34 \$46.34 \$46.34 \$45.00 \$45.00 \$45.00 \$45.00 \$46.34 \$46.34	
013.084.026 013.084.027 013.084.029 013.084.030 013.084.031 013.084.032 013.084.033 013.084.034 013.084.037 013.084.038 013.084.040 013.084.043 013.084.043 013.084.044 013.084.045 013.084.047 013.084.048 013.084.049 013.084.050	\$45.00 \$45.00 \$46.34 \$46.34 \$46.34 \$46.34 \$45.00 \$45.00 \$45.00 \$45.00 \$46.34 \$46.34	
013.084.026 013.084.027 013.084.029 013.084.030 013.084.031 013.084.032 013.084.033 013.084.034 013.084.037 013.084.038 013.084.040 013.084.043 013.084.043 013.084.044 013.084.045 013.084.047 013.084.048 013.084.049 013.084.050	\$45.00 \$45.00 \$46.34 \$46.34 \$46.34 \$45.00 \$45.00 \$45.00 \$45.00 \$46.34 \$46.34	
013.084.029 013.084.030 013.084.031 013.084.032 013.084.033 013.084.034 013.084.037 013.084.038 013.084.038 013.084.040 013.084.043 013.084.043 013.084.043 013.084.044 013.084.045 013.084.047 013.084.048 013.084.049 013.084.050	\$45.00 \$46.34 \$46.34 \$46.34 \$45.00 \$45.00 \$45.00 \$46.34 \$46.34	
013.084.029 013.084.030 013.084.031 013.084.032 013.084.033 013.084.034 013.084.037 013.084.038 013.084.038 013.084.040 013.084.043 013.084.043 013.084.043 013.084.044 013.084.045 013.084.047 013.084.048 013.084.049 013.084.050	\$46.34 \$46.34 \$46.34 \$45.00 \$45.00 \$45.00 \$46.34 \$46.34	
013.084.030 013.084.031 013.084.032 013.084.033 013.084.033 013.084.034 013.084.037 013.084.038 013.084.040 013.084.043 013.084.043 013.084.044 013.084.045 013.084.047 013.084.048 013.084.049 013.084.050	\$46.34 \$46.34 \$45.00 \$45.00 \$45.00 \$46.34 \$46.34	
013.084.031 013.084.032 013.084.033 013.084.034 013.084.034 013.084.037 013.084.038 013.084.040 013.084.043 013.084.044 013.084.045 013.084.047 013.084.048 013.084.049 013.084.050	\$46.34 \$45.00 \$45.00 \$45.00 \$46.34 \$46.34	
013.084.032 013.084.033 013.084.034 013.084.037 013.084.038 013.084.040 013.084.043 013.084.044 013.084.045 013.084.047 013.084.048 013.084.049 013.084.050	\$45.00 \$45.00 \$45.00 \$46.34 \$46.34	
013.084.033 013.084.034 013.084.037 013.084.038 013.084.040 013.084.043 013.084.044 013.084.045 013.084.047 013.084.048 013.084.049 013.084.050	\$45.00 \$45.00 \$46.34 \$46.34	
013.084.034 013.084.037 013.084.038 013.084.040 013.084.043 013.084.043 013.084.044 013.084.045 013.084.047 013.084.048 013.084.049 013.084.050	\$45.00 \$46.34 \$46.34	
013.084.037 013.084.038 013.084.040 013.084.043 013.084.043 013.084.044 013.084.045 013.084.047 013.084.048 013.084.049 013.084.050	\$46.34 \$46.34	
013.084.038 013.084.040 013.084.043 013.084.044 013.084.045 013.084.047 013.084.048 013.084.049 013.084.050	\$46.34	
013.084.043 013.084.044 013.084.045 013.084.047 013.084.048 013.084.049 013.084.050		
013.084.043 013.084.044 013.084.045 013.084.047 013.084.048 013.084.049 013.084.050	\$45.00	
013.084.044 013.084.045 013.084.047 013.084.048 013.084.049 013.084.050	\$45.00	
013.084.045 013.084.047 013.084.048 013.084.049 013.084.050	\$46.34	
013.084.047 013.084.048 013.084.049 013.084.050	\$45.00	
013.084.048 013.084.049 013.084.050	\$45.00	
013.084.049 013.084.050	\$46.34	
013.084.050	\$46.34	
	\$45.00	
	\$45.00	
013.084.055	\$46.34	
013.084.058	\$45.00	
013.084.059	\$45.00	
013.085.001	\$45.00	
013.085.002	\$45.00	
013.085.003	\$45.00	
013.085.004	\$45.00	
013.085.005	\$45.00	
013.085.006	\$45.00	\$30.00
013.085.007	\$45.00	\$30.00
013.085.008	\$45.00	\$30.00
013.085.009	\$45.00	\$30.00
013.085.010	\$45.00	\$30.00
013.085.010		\$30.00
013.085.012	\$45.00	
013.085.012	\$45.00	
013.085.013	\$45.00	

Parcel	Water Available	Wastewater Available
013.085.018	\$45.00	
013.085.019	\$45.00	
013.085.020	\$45.00	
013.085.021	\$45.00	
013.101.006	\$46.34	\$30.90
013.101.007	\$45.00	\$30.00
013.101.018	\$47.70	\$31.80
013.101.043	\$51.74	\$34.50
013.101.046	\$46.34	\$30.90
013.101.059	\$45.00	\$30.00
013.101.060	\$45.00	\$30.00
013.101.064	\$45.00	\$30.00
013.101.066	\$45.00	\$30.00
013.101.067	\$46.34	\$30.90
013.101.068	\$45.00	\$30.00
013.101.069	\$45.00	\$30.00
013.101.070	\$45.00	\$30.00
013.101.071	\$45.00	\$30.00
013.101.073	\$45.00	\$30.00
013.101.074	\$45.00	\$30.00
013.101.081	\$45.00	\$30.00
013.101.083	\$53.10	\$35.40
013.101.084	\$45.00	\$30.00
013.111.004	\$45.00	\$30.00
013.122.005	\$45.00	
013.122.006	\$45.00	
013.124.001	\$45.00	\$30.00
013.124.002	\$45.00	\$30.00
013.124.003	\$45.00	\$30.00
013.124.004	\$45.00	\$30.00
013.124.005	\$45.00	\$30.00
013.124.006	\$45.00	\$30.00
013.124.007	\$45.00	\$30.00
013.124.008	\$45.00	\$30.00
013.124.009	\$45.00	\$30.00
013.124.010	\$45.00	\$30.00
013.124.011	\$45.00	\$30.00
013.124.012	\$45.00	\$30.00
013.124.013	\$45.00	\$30.00
013.124.014	\$45.00	\$30.00
013.124.015	\$45.00	\$30.00
013.124.016	\$45.00	\$30.00
013.124.017	\$45.00	\$30.00
013.124.018	\$45.00	\$30.00
013.124.019	\$45.00	\$30.00
013.124.020	\$45.00	\$30.00
013.124.021	\$45.00	\$30.00
013.131.034	\$45.00	
013.131.034	\$47.70	\$31.80
013.131.037	\$45.00	\$30.00
013.141.010	\$45.00	\$30.90
013.141.010	\$46.34	\$30.90
013.141.014	\$47.70	\$31.80
013.141.015	\$46.34	\$30.90
013.141.016	\$46.34	\$30.90
013.141.017	\$51.74	\$34.50
013.151.006	\$45.00	\$30.00

013.151.012 \$46.34 \$30.00 013.151.012 \$46.34 \$30.90 013.151.012 \$46.34 \$30.90 013.151.023 \$46.34 \$30.90 013.151.023 \$46.34 \$30.90 013.151.033 \$49.04 \$32.70 013.151.035 \$49.04 \$32.70 013.151.037 \$49.04 \$32.70 013.151.039 \$49.04 \$32.70 013.151.040 \$49.04 \$32.70 013.151.042 \$46.34 \$30.90 013.151.042 \$46.34 \$30.90 013.151.042 \$45.00 \$30.00 013.151.042 \$45.00 \$30.00 013.21.042 \$45.00 \$30.00 013.221.023 \$45.00 \$30.00 013.221.024 \$45.00 \$30.00 013.221.025 \$45.00 \$30.00 013.221.027 \$45.00 \$30.00 013.221.027 \$45.00 \$30.00 013.221.027 \$45.00 \$30.00 013.221.	Parcel	Water Available	Wastewater Available
013.151.021 \$46.34 \$30.90 013.151.021 \$46.34 \$30.90 013.151.023 \$46.34 \$30.90 013.151.033 \$49.04 \$32.70 013.151.035 \$49.04 \$32.70 013.151.037 \$49.04 \$32.70 013.151.038 \$47.70 \$31.80 013.151.039 \$49.04 \$32.70 013.151.042 \$46.34 \$30.90 013.151.042 \$46.34 \$30.90 013.151.042 \$46.34 \$30.90 013.151.042 \$45.00 \$30.00 013.151.042 \$45.00 \$30.00 013.151.042 \$45.00 \$30.00 013.21.042 \$45.00 \$30.00 013.221.021 \$45.00 \$30.00 013.221.022 \$45.00 \$30.00 013.221.023 \$45.00 \$30.00 013.221.024 \$45.00 \$30.00 013.221.025 \$45.00 \$30.00 013.221.027 \$46.00 \$30.00 013.221.	013.151.011	\$45.00	\$30.00
013.151.021 \$46.34 \$30.90 013.151.023 \$46.34 \$30.90 013.151.033 \$59.04 \$32.70 013.151.035 \$49.04 \$32.70 013.151.037 \$49.04 \$32.70 013.151.037 \$49.04 \$32.70 013.151.039 \$49.04 \$32.70 013.151.039 \$49.04 \$32.70 013.151.042 \$46.34 \$30.00 013.151.042 \$46.54 \$30.00 013.151.042 \$45.00 \$30.00 013.151.042 \$45.00 \$30.00 013.21.022 \$45.00 \$30.00 013.221.023 \$45.00 \$30.00 013.221.024 \$45.00 \$30.00 013.221.025 \$45.00 \$30.00 013.221.024 \$45.00 \$30.00 013.221.025 \$45.00 \$30.00 013.221.027 \$45.00 \$30.00 013.221.027 \$45.00 \$30.00 013.231.001 \$45.00 \$30.00 013.231.	013.151.012	\$46.34	\$30.90
013.151.023 \$46.34 \$30.90 013.151.034 \$50.40 \$32.70 013.151.035 \$49.04 \$32.70 013.151.035 \$49.04 \$32.70 013.151.037 \$49.04 \$32.70 013.151.038 \$47.70 \$31.80 013.151.049 \$49.04 \$32.70 013.151.042 \$46.34 \$32.70 013.151.042 \$46.54 \$30.00 013.151.042 \$45.50 \$30.00 013.151.042 \$45.00 \$30.00 013.221.002 \$45.00 \$30.00 013.221.002 \$45.00 \$30.00 013.221.016 \$47.70 \$31.80 013.221.023 \$45.00 \$30.00 013.221.024 \$45.00 \$30.00 013.221.027 \$45.00 \$30.00 013.221.027 \$45.00 \$30.00 013.221.027 \$45.00 \$30.00 013.221.027 \$45.00 \$30.00 013.221.027 \$45.00 \$30.00 013.231	013.151.019	\$46.34	\$30.90
013.151.033 \$49.04 \$32.70 013.151.033 \$49.04 \$32.70 013.151.035 \$49.04 \$32.70 013.151.037 \$49.04 \$32.70 013.151.038 \$47.70 \$31.80 013.151.040 \$49.04 \$32.70 013.151.040 \$49.04 \$32.70 013.151.041 \$45.00 \$30.00 013.151.042 \$46.34 \$30.90 013.151.047 \$45.00 \$30.00 013.151.042 \$45.00 \$30.00 013.121.022 \$45.00 \$30.00 013.221.013 \$45.00 \$30.00 013.221.014 \$45.00 \$30.00 013.221.024 \$45.00 \$30.00 013.221.025 \$45.00 \$30.00 013.221.024 \$45.00 \$30.00 013.221.025 \$45.00 \$30.00 013.221.024 \$45.00 \$30.00 013.221.025 \$45.00 \$30.00 013.221.026 \$45.00 \$30.00 013.221	013.151.021	\$46.34	\$30.90
013.151.034 \$50.40 \$330.00 013.151.035 \$49.04 \$32.70 013.151.037 \$49.04 \$32.70 013.151.038 \$47.70 \$31.80 013.151.042 \$46.34 \$30.90 013.151.042 \$46.34 \$30.90 013.151.042 \$46.34 \$30.00 013.151.047 \$45.00 \$30.00 013.151.047 \$45.00 \$30.00 013.151.047 \$45.00 \$30.00 013.161.026 \$45.00 \$30.00 013.221.002 \$45.00 \$30.00 013.221.023 \$45.00 \$30.00 013.221.024 \$45.00 \$30.00 013.221.027 \$45.00 \$30.00 013.221.029 \$45.00 \$30.00 013.221.027 \$45.00 \$30.00 013.221.029 \$45.00 \$30.00 013.221.021 \$45.00 \$30.00 013.221.022 \$45.00 \$30.00 013.221.027 \$45.00 \$30.00 013.22	013.151.023	\$46.34	\$30.90
013.151.034 \$50.40 \$330.00 013.151.035 \$49.04 \$32.70 013.151.037 \$49.04 \$32.70 013.151.038 \$47.70 \$31.80 013.151.042 \$46.34 \$30.90 013.151.042 \$46.34 \$30.90 013.151.042 \$46.34 \$30.00 013.151.047 \$45.00 \$30.00 013.151.047 \$45.00 \$30.00 013.151.047 \$45.00 \$30.00 013.161.026 \$45.00 \$30.00 013.221.002 \$45.00 \$30.00 013.221.023 \$45.00 \$30.00 013.221.024 \$45.00 \$30.00 013.221.027 \$45.00 \$30.00 013.221.029 \$45.00 \$30.00 013.221.027 \$45.00 \$30.00 013.221.029 \$45.00 \$30.00 013.221.021 \$45.00 \$30.00 013.221.022 \$45.00 \$30.00 013.221.027 \$45.00 \$30.00 013.22	013.151.033	\$49.04	\$32.70
013.151.035 \$49.04 \$32.70 013.151.037 \$49.04 \$32.70 013.151.039 \$49.04 \$32.70 013.151.040 \$49.04 \$32.70 013.151.041 \$46.34 \$30.90 013.151.042 \$46.34 \$30.90 013.151.047 \$45.00 \$30.00 013.151.047 \$45.00 \$30.00 013.151.047 \$45.00 \$30.00 013.151.047 \$45.00 \$30.00 013.121.022 \$45.00 \$30.00 013.221.023 \$45.00 \$30.00 013.221.024 \$45.00 \$30.00 013.221.025 \$45.00 \$30.00 013.221.024 \$45.00 \$30.00 013.221.025 \$45.00 \$30.00 013.221.029 \$45.00 \$30.00 013.221.029 \$45.00 \$30.00 013.221.029 \$45.00 \$30.00 013.221.029 \$45.00 \$30.00 013.231.001 \$45.00 \$30.00 013.231			
013.151.037 \$49.04 \$32.70 013.151.038 \$47.70 \$31.80 013.151.039 \$49.04 \$32.70 013.151.040 \$49.04 \$32.70 013.151.041 \$45.00 \$30.00 013.151.047 \$45.00 \$30.00 013.151.047 \$45.00 \$30.00 013.151.047 \$45.00 \$30.00 013.221.002 \$45.00 \$30.00 013.221.002 \$45.00 \$30.00 013.221.016 \$47.70 \$31.80 013.221.023 \$45.00 \$30.00 013.221.024 \$45.00 \$30.00 013.221.025 \$45.00 \$30.00 013.221.027 \$45.00 \$30.00 013.221.029 \$45.00 \$30.00 013.221.027 \$45.00 \$30.00 013.221.028 \$45.00 \$30.00 013.231.001 \$45.00 \$30.00 013.231.002 \$45.00 \$30.00 013.231.004 \$45.00 \$30.00 013.231			
013.151.038 \$47.70 \$31.80 013.151.040 \$49.04 \$32.70 013.151.042 \$46.34 \$30.90 013.151.042 \$45.00 \$30.00 013.151.047 \$45.00 \$30.00 013.151.047 \$45.00 \$30.00 013.151.047 \$45.00 \$30.00 013.151.047 \$45.00 \$30.00 013.221.002 \$45.00 \$30.00 013.221.003 \$45.00 \$30.00 013.221.016 \$47.70 \$31.80 013.221.023 \$45.00 \$30.00 013.221.024 \$45.00 \$30.00 013.221.025 \$45.00 \$30.00 013.221.027 \$45.00 \$30.00 013.221.029 \$45.00 \$30.00 013.231.002 \$45.00 \$30.00 013.231.002 \$45.00 \$30.00 013.231.004 \$45.00 \$30.00 013.231.004 \$45.00 \$30.00 013.231.004 \$45.00 \$30.00 013.231			
013.151.039 \$49.04 \$32.70 013.151.040 \$49.04 \$32.70 013.151.042 \$46.34 \$30.00 013.151.047 \$45.00 \$30.00 013.151.026 \$45.00 \$30.00 013.151.026 \$45.00 \$30.00 013.221.002 \$45.00 \$30.00 013.221.012 \$45.00 \$30.00 013.221.023 \$45.00 \$30.00 013.221.025 \$45.00 \$30.00 013.221.025 \$45.00 \$30.00 013.221.025 \$45.00 \$30.00 013.221.027 \$45.00 \$30.00 013.221.029 \$45.00 \$30.00 013.231.001 \$45.00 \$30.00 013.231.002 \$45.00 \$30.00 013.231.002 \$45.00 \$30.00 013.231.002 \$45.00 \$30.00 013.231.002 \$45.00 \$30.00 013.231.002 \$45.00 \$30.00 013.231.002 \$45.00 \$30.00 013.231			-
013.151.040 \$49.04 \$32.70 013.151.047 \$46.34 \$30.00 013.151.047 \$45.00 \$30.00 013.151.047 \$45.00 \$30.00 013.151.047 \$45.00 \$30.00 013.151.047 \$45.00 \$30.00 013.221.002 \$45.00 \$30.00 013.221.013 \$45.00 \$30.00 013.221.014 \$45.00 \$30.00 013.221.023 \$45.00 \$30.00 013.221.024 \$45.00 \$30.00 013.221.027 \$45.00 \$30.00 013.221.027 \$45.00 \$30.00 013.221.029 \$45.00 \$30.00 013.231.001 \$45.00 \$30.00 013.231.002 \$45.00 \$30.00 013.231.002 \$45.00 \$30.00 013.231.002 \$45.00 \$30.00 013.231.002 \$45.00 \$30.00 013.231.002 \$45.00 \$30.00 013.231.002 \$45.00 \$30.00 013.231			
013.151.042 \$46.34 \$30.90 013.151.047 \$45.00 \$30.00 013.151.047 \$45.00 \$30.00 013.151.015 \$45.00 \$30.00 013.221.002 \$45.00 \$30.00 013.221.013 \$45.00 \$30.00 013.221.016 \$47.70 \$31.80 013.221.023 \$45.00 \$30.00 013.221.024 \$45.00 \$30.00 013.221.025 \$45.00 \$30.00 013.221.029 \$45.00 \$30.00 013.221.029 \$45.00 \$30.00 013.221.029 \$45.00 \$30.00 013.221.030 \$45.00 \$30.00 013.231.001 \$45.00 \$30.00 013.231.002 \$45.00 \$30.00 013.231.004 \$45.00 \$30.00 013.231.007 \$45.00 \$30.00 013.231.009 \$45.00 \$30.00 013.231.001 \$45.00 \$30.00 013.231.002 \$45.00 \$30.00 013.232			
013.151.047 \$45.00 \$30.00 013.161.026 \$45.00 \$30.00 013.181.015 \$45.00 \$30.00 013.221.002 \$45.00 \$30.00 013.221.013 \$45.00 \$30.00 013.221.016 \$47.70 \$31.80 013.221.023 \$45.00 \$30.00 013.221.024 \$45.00 \$30.00 013.221.025 \$45.00 \$30.00 013.221.027 \$45.00 \$30.00 013.221.029 \$45.00 \$30.00 013.221.029 \$45.00 \$30.00 013.231.001 \$45.00 \$30.00 013.231.002 \$45.00 \$30.00 013.231.004 \$45.00 \$30.00 013.231.003 \$45.00 \$30.00 013.231.004 \$45.00 \$30.00 013.231.003 \$45.00 \$30.00 013.231.004 \$45.00 \$30.00 013.231.005 \$45.00 \$30.00 013.231.006 \$45.00 \$30.00 013.232			
013.161.026 \$45.00 \$30.00 013.221.002 \$45.00 \$30.00 013.221.009 \$45.00 \$30.00 013.221.013 \$45.00 \$30.00 013.221.023 \$45.00 \$30.00 013.221.023 \$45.00 \$30.00 013.221.023 \$45.00 \$30.00 013.221.024 \$45.00 \$30.00 013.221.027 \$45.00 \$30.00 013.221.029 \$45.00 \$30.00 013.221.027 \$45.00 \$30.00 013.221.029 \$45.00 \$30.00 013.221.020 \$45.00 \$30.00 013.231.002 \$45.00 \$30.00 013.231.002 \$45.00 \$30.00 013.231.004 \$45.00 \$30.00 013.231.005 \$45.00 \$30.00 013.231.008 \$45.00 \$30.00 013.231.009 \$45.00 \$30.00 013.231.010 \$45.00 \$30.00 013.231.02 \$45.00 \$30.00 013.231.			
013.181.015 \$45.00 \$30.00 013.221.002 \$45.00 \$30.00 013.221.003 \$45.00 \$30.00 013.221.013 \$45.00 \$30.00 013.221.016 \$47.70 \$31.80 013.221.023 \$45.00 \$30.00 013.221.024 \$45.00 \$30.00 013.221.025 \$45.00 \$30.00 013.221.027 \$45.00 \$30.00 013.221.029 \$45.00 \$30.00 013.221.020 \$45.00 \$30.00 013.221.020 \$45.00 \$30.00 013.231.001 \$45.00 \$30.00 013.231.002 \$45.00 \$30.00 013.231.002 \$45.00 \$30.00 013.231.004 \$45.00 \$30.00 013.231.005 \$45.00 \$30.00 013.231.004 \$45.00 \$30.00 013.231.001 \$45.00 \$30.00 013.231.002 \$45.00 \$30.00 013.231.001 \$45.00 \$30.00 013.232			\$30.00
013.221.002 \$45.00 \$30.00 013.221.009 \$45.00 \$30.00 013.221.013 \$45.00 \$30.00 013.221.024 \$45.00 \$30.00 013.221.024 \$45.00 \$30.00 013.221.025 \$45.00 \$30.00 013.221.027 \$45.00 \$30.00 013.221.027 \$45.00 \$30.00 013.221.029 \$45.00 \$30.00 013.221.020 \$45.00 \$30.00 013.221.027 \$45.00 \$30.00 013.221.020 \$45.00 \$30.00 013.231.001 \$45.00 \$30.00 013.231.002 \$45.00 \$30.00 013.231.004 \$45.00 \$30.00 013.231.005 \$45.00 \$30.00 013.231.010 \$45.00 \$30.00 013.231.02 \$45.00 \$30.00 013.231.011 \$45.00 \$30.00 013.232.005 \$45.00 \$30.00 013.232.006 \$45.00 \$30.00 013.233.			¢20.00
013.221.009 \$45.00 \$30.00 013.221.013 \$45.00 \$30.00 013.221.023 \$45.00 \$30.00 013.221.023 \$45.00 \$30.00 013.221.024 \$45.00 \$30.00 013.221.025 \$45.00 \$30.00 013.221.029 \$45.00 \$30.00 013.221.029 \$45.00 \$30.00 013.221.029 \$45.00 \$30.00 013.221.029 \$45.00 \$30.00 013.221.029 \$45.00 \$30.00 013.231.001 \$45.00 \$30.00 013.231.002 \$45.00 \$30.00 013.231.004 \$45.00 \$30.00 013.231.009 \$45.00 \$30.00 013.231.009 \$45.00 \$30.00 013.231.011 \$45.00 \$30.00 013.232.005 \$45.00 \$30.00 013.232.005 \$45.00 \$30.00 013.232.005 \$45.00 \$30.00 013.232.005 \$45.00 \$30.00 013.232			
013.221.013 \$45.00 \$30.00 013.221.026 \$47.70 \$31.80 013.221.023 \$45.00 \$30.00 013.221.024 \$45.00 \$30.00 013.221.027 \$45.00 \$30.00 013.221.027 \$45.00 \$30.00 013.221.029 \$45.00 \$30.00 013.221.020 \$45.00 \$30.00 013.221.030 \$45.00 \$30.00 013.231.001 \$45.00 \$30.00 013.231.002 \$45.00 \$30.00 013.231.007 \$45.00 \$30.00 013.231.008 \$45.00 \$30.00 013.231.009 \$45.00 \$30.00 013.231.009 \$45.00 \$30.00 013.231.01 \$45.00 \$30.00 013.231.02 \$45.00 \$30.00 013.231.01 \$45.00 \$30.00 013.232.004 \$45.00 \$30.00 013.232.005 \$45.00 \$30.00 013.232.005 \$45.00 \$30.00 013.232.01			
013.221.016 \$47.70 \$31.80 013.221.023 \$45.00 \$30.00 013.221.024 \$45.00 \$30.00 013.221.025 \$45.00 \$30.00 013.221.027 \$45.00 \$30.00 013.221.029 \$45.00 \$30.00 013.221.020 \$45.00 \$30.00 013.221.020 \$45.00 \$30.00 013.221.020 \$45.00 \$30.00 013.221.020 \$45.00 \$30.00 013.231.002 \$45.00 \$30.00 013.231.002 \$45.00 \$30.00 013.231.003 \$45.00 \$30.00 013.231.004 \$45.00 \$30.00 013.231.009 \$45.00 \$30.00 013.231.011 \$45.00 \$30.00 013.232.004 \$45.00 \$30.00 013.232.005 \$45.00 \$30.00 013.232.006 \$45.00 \$30.00 013.232.006 \$45.00 \$30.00 013.232.002 \$45.00 \$30.00 013.233			
013.221.023 \$45.00 \$30.00 013.221.024 \$45.00 \$30.00 013.221.027 \$45.00 \$30.00 013.221.027 \$45.00 \$30.00 013.221.029 \$45.00 \$30.00 013.221.030 \$45.00 \$30.00 013.231.001 \$45.00 \$30.00 013.231.002 \$45.00 \$30.00 013.231.004 \$45.00 \$30.00 013.231.004 \$45.00 \$30.00 013.231.008 \$45.00 \$30.00 013.231.009 \$45.00 \$30.00 013.231.009 \$45.00 \$30.00 013.231.010 \$45.00 \$30.00 013.231.010 \$45.00 \$30.00 013.231.011 \$45.00 \$30.00 013.232.005 \$45.00 \$30.00 013.232.006 \$45.00 \$30.00 013.232.012 \$47.70 \$31.80 013.232.012 \$45.00 \$30.00 013.233.011 \$45.00 \$30.00 013.233			
013.221.024 \$45.00 \$30.00 013.221.025 \$45.00 \$30.00 013.221.027 \$45.00 \$30.00 013.221.029 \$45.00 \$30.00 013.221.030 \$45.00 \$30.00 013.231.001 \$45.00 \$30.00 013.231.002 \$45.00 \$30.00 013.231.004 \$45.00 \$30.00 013.231.007 \$45.00 \$30.00 013.231.008 \$45.00 \$30.00 013.231.009 \$45.00 \$30.00 013.231.010 \$45.00 \$30.00 013.231.011 \$45.00 \$30.00 013.231.011 \$45.00 \$30.00 013.232.004 \$45.00 \$30.00 013.232.005 \$45.00 \$30.00 013.232.005 \$45.00 \$30.00 013.232.006 \$45.00 \$30.00 013.232.001 \$45.00 \$30.00 013.233.001 \$45.00 \$30.00 013.233.001 \$45.00 \$30.00 013.233			
013.221.025 \$45.00 \$30.00 013.221.027 \$45.00 \$30.00 013.221.029 \$45.00 \$30.00 013.221.030 \$45.00 \$30.00 013.221.030 \$45.00 \$30.00 013.231.001 \$45.00 \$30.00 013.231.002 \$45.00 \$30.00 013.231.004 \$45.00 \$30.00 013.231.007 \$45.00 \$30.00 013.231.008 \$45.00 \$30.00 013.231.008 \$45.00 \$30.00 013.231.01 \$45.00 \$30.00 013.231.01 \$45.00 \$30.00 013.231.01 \$45.00 \$30.00 013.232.004 \$45.00 \$30.00 013.232.005 \$45.00 \$30.00 013.232.005 \$45.00 \$30.00 013.232.006 \$45.00 \$30.00 013.232.007 \$45.00 \$30.00 013.232.002 \$45.00 \$30.00 013.233.001 \$45.00 \$30.00 013.233.00			
013.221.027 \$45.00 \$30.00 013.221.029 \$45.00 \$30.00 013.221.030 \$45.00 \$30.00 013.231.001 \$45.00 \$30.00 013.231.002 \$45.00 \$30.00 013.231.002 \$45.00 \$30.00 013.231.002 \$45.00 \$30.00 013.231.004 \$45.00 \$30.00 013.231.008 \$45.00 \$30.00 013.231.009 \$45.00 \$30.00 013.231.010 \$45.00 \$30.00 013.231.011 \$45.00 \$30.00 013.232.004 \$45.00 \$30.00 013.232.005 \$45.00 \$30.00 013.232.007 \$45.00 \$30.00 013.232.007 \$45.00 \$30.00 013.232.012 \$47.70 \$31.80 013.233.011 \$45.00 \$30.00 013.233.012 \$45.00 \$30.00 013.233.012 \$45.00 \$30.00 013.233.012 \$45.00 \$30.00 013.233	013.221.024		\$30.00
013.221.029 \$45.00 \$30.00 013.221.030 \$45.00 \$30.00 013.231.001 \$45.00 \$30.00 013.231.002 \$45.00 \$30.00 013.231.004 \$45.00 \$30.00 013.231.004 \$45.00 \$30.00 013.231.007 \$45.00 \$30.00 013.231.008 \$45.00 \$30.00 013.231.009 \$45.00 \$30.00 013.231.010 \$45.00 \$30.00 013.231.011 \$45.00 \$30.00 013.232.004 \$45.00 \$30.00 013.232.005 \$45.00 \$30.00 013.232.006 \$45.00 \$30.00 013.232.007 \$45.00 \$30.00 013.232.012 \$47.70 \$31.80 013.233.001 \$45.00 \$30.00 013.233.002 \$45.00 \$30.00 013.233.012 \$45.00 \$30.00 013.233.012 \$45.00 \$30.00 013.233.012 \$45.00 \$30.00 013.233	013.221.025		\$30.00
013.221.030 \$45.00 \$30.00 013.231.001 \$45.00 \$30.00 013.231.002 \$45.00 \$30.00 013.231.004 \$45.00 \$30.00 013.231.007 \$45.00 \$30.00 013.231.008 \$45.00 \$30.00 013.231.008 \$45.00 \$30.00 013.231.009 \$45.00 \$30.00 013.231.010 \$45.00 \$30.00 013.231.011 \$45.00 \$30.00 013.232.004 \$45.00 \$30.00 013.232.005 \$45.00 \$30.00 013.232.006 \$45.00 \$30.00 013.232.006 \$45.00 \$30.00 013.232.007 \$45.00 \$30.00 013.232.007 \$45.00 \$30.00 013.233.001 \$45.00 \$30.00 013.233.002 \$45.00 \$30.00 013.233.011 \$45.00 \$30.00 013.233.012 \$45.00 \$30.00 013.233.013 \$45.00 \$30.00 013.241	013.221.027	\$45.00	\$30.00
013.231.001 \$45.00 \$30.00 013.231.002 \$45.00 \$30.00 013.231.004 \$45.00 \$30.00 013.231.007 \$45.00 \$30.00 013.231.008 \$45.00 \$30.00 013.231.009 \$45.00 \$30.00 013.231.010 \$45.00 \$30.00 013.231.010 \$45.00 \$30.00 013.231.011 \$45.00 \$30.00 013.232.004 \$45.00 \$30.00 013.232.005 \$45.00 \$30.00 013.232.012 \$47.70 \$31.80 013.232.012 \$47.70 \$31.80 013.233.01 \$45.00 \$30.00 013.233.01 \$45.00 \$30.00 013.233.01 \$45.00 \$30.00 013.233.01 \$45.00 \$30.00 013.233.01 \$45.00 \$30.00 013.233.01 \$45.00 \$30.00 013.233.01 \$45.00 \$30.00 013.233.01 \$45.00 \$30.00 013.241.001 <td>013.221.029</td> <td>\$45.00</td> <td>\$30.00</td>	013.221.029	\$45.00	\$30.00
013.231.002 \$45.00 \$30.00 013.231.004 \$45.00 \$30.00 013.231.007 \$45.00 \$30.00 013.231.008 \$45.00 \$30.00 013.231.009 \$45.00 \$30.00 013.231.010 \$45.00 \$30.00 013.231.011 \$45.00 \$30.00 013.231.011 \$45.00 \$30.00 013.232.004 \$45.00 \$30.00 013.232.005 \$45.00 \$30.00 013.232.006 \$45.00 \$30.00 013.232.012 \$47.70 \$31.80 013.232.012 \$45.00 \$30.00 013.233.001 \$45.00 \$30.00 013.233.011 \$45.00 \$30.00 013.233.012 \$45.00 \$30.00 013.233.013 \$45.00 \$30.00 013.233.013 \$45.00 \$30.00 013.241.004 \$45.00 \$30.00 013.241.005 \$45.00 \$30.00 013.241.004 \$45.00 \$30.00 013.241	013.221.030	\$45.00	\$30.00
013.231.004 \$45.00 \$30.00 013.231.007 \$45.00 \$30.00 013.231.008 \$45.00 \$30.00 013.231.009 \$45.00 \$30.00 013.231.010 \$45.00 \$30.00 013.231.010 \$45.00 \$30.00 013.231.011 \$45.00 \$30.00 013.232.004 \$45.00 \$30.00 013.232.005 \$45.00 \$30.00 013.232.006 \$45.00 \$30.00 013.232.007 \$45.00 \$30.00 013.232.012 \$47.70 \$31.80 013.233.001 \$45.00 \$30.00 013.233.002 \$45.00 \$30.00 013.233.011 \$45.00 \$30.00 013.233.012 \$45.00 \$30.00 013.233.013 \$45.00 \$30.00 013.233.012 \$45.00 \$30.00 013.241.001 \$45.00 \$30.00 013.241.001 \$45.00 \$30.00 013.241.004 \$45.00 \$30.00 013.241	013.231.001	\$45.00	\$30.00
013.231.007 \$45.00 \$30.00 013.231.008 \$45.00 \$30.00 013.231.009 \$45.00 \$30.00 013.231.010 \$45.00 \$30.00 013.231.011 \$45.00 \$30.00 013.232.004 \$45.00 \$30.00 013.232.005 \$45.00 \$30.00 013.232.006 \$45.00 \$30.00 013.232.007 \$45.00 \$30.00 013.232.007 \$45.00 \$30.00 013.232.007 \$45.00 \$30.00 013.232.012 \$47.70 \$31.80 013.233.01 \$45.00 \$30.00 013.233.02 \$45.00 \$30.00 013.233.01 \$45.00 \$30.00 013.233.012 \$45.00 \$30.00 013.233.013 \$45.00 \$30.00 013.241.001 \$45.00 \$30.00 013.241.001 \$45.00 \$30.00 013.241.005 \$45.00 \$30.00 013.241.007 \$45.00 \$30.00 013.241.00	013.231.002	\$45.00	\$30.00
013.231.008 \$45.00 \$30.00 013.231.009 \$45.00 \$30.00 013.231.010 \$45.00 \$30.00 013.231.011 \$45.00 \$30.00 013.232.004 \$45.00 \$30.00 013.232.004 \$45.00 \$30.00 013.232.005 \$45.00 \$30.00 013.232.006 \$45.00 \$30.00 013.232.007 \$45.00 \$30.00 013.232.007 \$45.00 \$30.00 013.232.012 \$47.70 \$31.80 013.233.001 \$45.00 \$30.00 013.233.002 \$45.00 \$30.00 013.233.011 \$45.00 \$30.00 013.233.012 \$45.00 \$30.00 013.233.013 \$45.00 \$30.00 013.23.013 \$45.00 \$30.00 013.241.001 \$45.00 \$30.00 013.241.005 \$45.00 \$30.00 013.241.005 \$45.00 \$30.00 013.241.007 \$45.00 \$30.00 013.241.	013.231.004	\$45.00	\$30.00
013.231.009 \$45.00 \$30.00 013.231.010 \$45.00 \$30.00 013.231.011 \$45.00 \$30.00 013.232.004 \$45.00 \$30.00 013.232.005 \$45.00 \$30.00 013.232.006 \$45.00 \$30.00 013.232.007 \$45.00 \$30.00 013.232.012 \$47.70 \$31.80 013.233.01 \$45.00 \$30.00 013.233.01 \$45.00 \$30.00 013.233.02 \$45.00 \$30.00 013.233.01 \$45.00 \$30.00 013.233.01 \$45.00 \$30.00 013.233.01 \$45.00 \$30.00 013.233.01 \$45.00 \$30.00 013.233.012 \$45.00 \$30.00 013.241.001 \$45.00 \$30.00 013.241.002 \$45.00 \$30.00 013.241.004 \$45.00 \$30.00 013.241.005 \$45.00 \$30.00 013.241.005 \$45.00 \$30.00 013.241.005 <td>013.231.007</td> <td>\$45.00</td> <td>\$30.00</td>	013.231.007	\$45.00	\$30.00
013.231.010 \$45.00 \$30.00 013.231.011 \$45.00 \$30.00 013.232.004 \$45.00 \$30.00 013.232.005 \$45.00 \$30.00 013.232.006 \$45.00 \$30.00 013.232.007 \$45.00 \$30.00 013.232.012 \$47.70 \$31.80 013.233.001 \$45.00 \$30.00 013.233.002 \$45.00 \$30.00 013.233.002 \$45.00 \$30.00 013.233.011 \$45.00 \$30.00 013.233.012 \$45.00 \$30.00 013.23.013 \$45.00 \$30.00 013.23.012 \$45.00 \$30.00 013.23.013 \$45.00 \$30.00 013.241.001 \$45.00 \$30.00 013.241.002 \$45.00 \$30.00 013.241.005 \$45.00 \$30.00 013.241.005 \$45.00 \$30.00 013.241.005 \$45.00 \$30.00 013.241.005 \$45.00 \$30.00 013.241.00	013.231.008	\$45.00	\$30.00
013.231.010 \$45.00 \$30.00 013.231.011 \$45.00 \$30.00 013.232.004 \$45.00 \$30.00 013.232.005 \$45.00 \$30.00 013.232.006 \$45.00 \$30.00 013.232.007 \$45.00 \$30.00 013.232.012 \$47.70 \$31.80 013.233.001 \$45.00 \$30.00 013.233.002 \$45.00 \$30.00 013.233.002 \$45.00 \$30.00 013.233.011 \$45.00 \$30.00 013.233.012 \$45.00 \$30.00 013.23.013 \$45.00 \$30.00 013.23.012 \$45.00 \$30.00 013.23.013 \$45.00 \$30.00 013.241.001 \$45.00 \$30.00 013.241.002 \$45.00 \$30.00 013.241.005 \$45.00 \$30.00 013.241.005 \$45.00 \$30.00 013.241.005 \$45.00 \$30.00 013.241.005 \$45.00 \$30.00 013.241.00	013.231.009	\$45.00	\$30.00
013.231.011 \$45.00 \$30.00 013.232.004 \$45.00 \$30.00 013.232.005 \$45.00 \$30.00 013.232.006 \$45.00 \$30.00 013.232.007 \$45.00 \$30.00 013.232.012 \$47.70 \$31.80 013.233.001 \$45.00 \$30.00 013.233.002 \$45.00 \$30.00 013.233.002 \$45.00 \$30.00 013.233.011 \$45.00 \$30.00 013.233.012 \$45.00 \$30.00 013.233.013 \$45.00 \$30.00 013.233.013 \$45.00 \$30.00 013.241.001 \$45.00 \$30.00 013.241.002 \$45.00 \$30.00 013.241.004 \$45.00 \$30.00 013.241.005 \$45.00 \$30.00 013.241.006 \$45.00 \$30.00 013.241.007 \$45.00 \$30.00 013.241.006 \$45.00 \$30.00 013.241.017 \$45.00 \$30.00 013.241			
013.232.004 \$45.00 \$30.00 013.232.005 \$45.00 \$30.00 013.232.006 \$45.00 \$30.00 013.232.007 \$45.00 \$30.00 013.232.012 \$47.70 \$31.80 013.233.001 \$45.00 \$30.00 013.233.002 \$45.00 \$30.00 013.233.002 \$45.00 \$30.00 013.233.011 \$45.00 \$30.00 013.233.012 \$45.00 \$30.00 013.233.013 \$45.00 \$30.00 013.233.013 \$45.00 \$30.00 013.241.001 \$45.00 \$30.00 013.241.002 \$45.00 \$30.00 013.241.004 \$45.00 \$30.00 013.241.005 \$45.00 \$30.00 013.241.004 \$45.00 \$30.00 013.241.005 \$45.00 \$30.00 013.241.007 \$45.00 \$30.00 013.241.007 \$45.00 \$30.00 013.241.014 \$45.00 \$30.00 013.241			\$30.00
013.232.005\$45.00\$30.00013.232.006\$45.00\$30.00013.232.007\$45.00\$30.00013.232.012\$47.70\$31.80013.233.001\$45.00\$30.00013.233.002\$45.00\$30.00013.233.011\$45.00\$30.00013.233.012\$45.00\$30.00013.233.013\$45.00\$30.00013.23.013\$45.00\$30.00013.241.001\$45.00\$30.00013.241.005\$45.00\$30.00013.241.007\$45.00\$30.00013.241.017\$45.00\$30.00013.241.018\$45.00\$30.00013.241.022\$47.70\$31.80			
013.232.006\$45.00\$30.00013.232.007\$45.00\$30.00013.232.012\$47.70\$31.80013.233.001\$45.00\$30.00013.233.002\$45.00\$30.00013.233.005\$45.00\$30.00013.233.011\$45.00\$30.00013.233.012\$45.00\$30.00013.233.013\$45.00\$30.00013.241.001\$45.00\$30.00013.241.002\$45.00\$30.00013.241.003\$45.00\$30.00013.241.004\$45.00\$30.00013.241.005\$45.00\$30.00013.241.007\$45.00\$30.00013.241.017\$45.00\$30.00013.241.017\$45.00\$30.00013.241.014\$45.00\$30.00013.241.017\$45.00\$30.00013.241.018\$45.00\$30.00013.241.018\$45.00\$30.00013.241.022\$47.70\$31.80			
013.232.007\$45.00\$30.00013.232.012\$47.70\$31.80013.233.001\$45.00\$30.00013.233.002\$45.00\$30.00013.233.005\$45.00\$30.00013.233.011\$45.00\$30.00013.233.012\$45.00\$30.00013.233.013\$45.00\$30.00013.241.001\$45.00\$30.00013.241.002\$45.00\$30.00013.241.005\$45.00\$30.00013.241.006\$45.00\$30.00013.241.007\$45.00\$30.00013.241.017\$45.00\$30.00013.241.018\$45.00\$30.00013.241.018\$45.00\$30.00013.241.022\$47.70\$31.80			
013.232.012\$47.70\$31.80013.233.001\$45.00\$30.00013.233.002\$45.00\$30.00013.233.011\$45.00\$30.00013.233.012\$45.00\$30.00013.233.013\$45.00\$30.00013.241.001\$45.00\$30.00013.241.003\$45.00\$30.00013.241.005\$45.00\$30.00013.241.007\$45.00\$30.00013.241.017\$45.00\$30.00013.241.017\$45.00\$30.00013.241.017\$45.00\$30.00013.241.017\$45.00\$30.00013.241.017\$45.00\$30.00013.241.017\$45.00\$30.00013.241.017\$45.00\$30.00013.241.017\$45.00\$30.00013.241.017\$45.00\$30.00013.241.018\$45.00\$30.00013.241.022\$47.70\$31.80			
013.233.001\$45.00\$30.00013.233.002\$45.00\$30.00013.233.005\$45.00\$30.00013.233.011\$45.00\$30.00013.233.012\$45.00\$30.00013.233.013\$45.00\$30.00013.241.001\$45.00\$30.00013.241.002\$45.00\$30.00013.241.003\$45.00\$30.00013.241.004\$45.00\$30.00013.241.005\$45.00\$30.00013.241.006\$45.00\$30.00013.241.017\$45.00\$30.00013.241.017\$45.00\$30.00013.241.017\$45.00\$30.00013.241.017\$45.00\$30.00013.241.017\$45.00\$30.00013.241.017\$45.00\$30.00013.241.017\$45.00\$30.00013.241.018\$45.00\$30.00013.241.022\$47.70\$31.80			
013.233.002\$45.00\$30.00013.233.005\$45.00\$30.00013.233.011\$45.00\$30.00013.233.012\$45.00\$30.00013.233.013\$45.00\$30.00013.241.001\$45.00\$30.00013.241.002\$45.00\$30.00013.241.003\$45.00\$30.00013.241.004\$45.00\$30.00013.241.005\$45.00\$30.00013.241.006\$45.00\$30.00013.241.007\$45.00\$30.00013.241.017\$45.00\$30.00013.241.014\$45.00\$30.00013.241.017\$45.00\$30.00013.241.018\$45.00\$30.00013.241.022\$47.70\$31.80			
013.233.005\$45.00\$30.00013.233.011\$45.00\$30.00013.233.012\$45.00\$30.00013.233.013\$45.00\$30.00013.241.001\$45.00\$30.00013.241.002\$45.00\$30.00013.241.003\$45.00\$30.00013.241.004\$45.00\$30.00013.241.005\$45.00\$30.00013.241.006\$45.00\$30.00013.241.017\$45.00\$30.00013.241.014\$45.00\$30.00013.241.014\$45.00\$30.00013.241.017\$45.00\$30.00013.241.018\$45.00\$30.00013.241.022\$47.70\$31.80			
013.233.011\$45.00\$30.00013.233.012\$45.00\$30.00013.233.013\$45.00\$30.00013.241.001\$45.00\$30.00013.241.002\$45.00\$30.00013.241.003\$45.00\$30.00013.241.004\$45.00\$30.00013.241.005\$45.00\$30.00013.241.006\$45.00\$30.00013.241.007\$45.00\$30.00013.241.014\$45.00\$30.00013.241.014\$45.00\$30.00013.241.014\$45.00\$30.00013.241.017\$45.00\$30.00013.241.018\$45.00\$30.00013.241.022\$47.70\$31.80			
013.233.012\$45.00\$30.00013.233.013\$45.00\$30.00013.241.001\$45.00\$30.00013.241.002\$45.00\$30.00013.241.003\$45.00\$30.00013.241.004\$45.00\$30.00013.241.005\$45.00\$30.00013.241.006\$45.00\$30.00013.241.007\$45.00\$30.00013.241.017\$45.00\$30.00013.241.014\$45.00\$30.00013.241.017\$45.00\$30.00013.241.018\$45.00\$30.00013.241.022\$47.70\$31.80			
013.233.013\$45.00\$30.00013.241.001\$45.00\$30.00013.241.002\$45.00\$30.00013.241.003\$45.00\$30.00013.241.004\$45.00\$30.00013.241.005\$45.00\$30.00013.241.006\$45.00\$30.00013.241.007\$45.00\$30.00013.241.017\$45.00\$30.00013.241.014\$45.00\$30.00013.241.017\$45.00\$30.00013.241.018\$45.00\$30.00013.241.022\$47.70\$31.80			
013.241.001\$45.00\$30.00013.241.002\$45.00\$30.00013.241.003\$45.00\$30.00013.241.004\$45.00\$30.00013.241.005\$45.00\$30.00013.241.006\$45.00\$30.00013.241.007\$45.00\$30.00013.241.017\$45.00\$30.00013.241.014\$45.00\$30.00013.241.017\$45.00\$30.00013.241.018\$45.00\$30.00013.241.022\$47.70\$31.80			
013.241.002\$45.00\$30.00013.241.003\$45.00\$30.00013.241.004\$45.00\$30.00013.241.005\$45.00\$30.00013.241.006\$45.00\$30.00013.241.007\$45.00\$30.00013.241.017\$45.00\$30.00013.241.014\$45.00\$30.00013.241.017\$45.00\$30.00013.241.018\$45.00\$30.00013.241.022\$47.70\$31.80			
013.241.003\$45.00\$30.00013.241.004\$45.00\$30.00013.241.005\$45.00\$30.00013.241.006\$45.00\$30.00013.241.007\$45.00\$30.00013.241.014\$45.00\$30.00013.241.017\$45.00\$30.00013.241.018\$45.00\$30.00013.241.022\$47.70\$31.80			
013.241.004\$45.00\$30.00013.241.005\$45.00\$30.00013.241.006\$45.00\$30.00013.241.007\$45.00\$30.00013.241.014\$45.00\$30.00013.241.017\$45.00\$30.00013.241.018\$45.00\$30.00013.241.022\$47.70\$31.80			
013.241.005\$45.00\$30.00013.241.006\$45.00\$30.00013.241.007\$45.00\$30.00013.241.014\$45.00\$30.00013.241.017\$45.00\$30.00013.241.018\$45.00\$30.00013.241.022\$47.70\$31.80			
013.241.006\$45.00\$30.00013.241.007\$45.00\$30.00013.241.014\$45.00\$30.00013.241.017\$45.00\$30.00013.241.018\$45.00\$30.00013.241.022\$47.70\$31.80			
013.241.007\$45.00\$30.00013.241.014\$45.00\$30.00013.241.017\$45.00\$30.00013.241.018\$45.00\$30.00013.241.022\$47.70\$31.80			
013.241.014\$45.00\$30.00013.241.017\$45.00\$30.00013.241.018\$45.00\$30.00013.241.022\$47.70\$31.80			
013.241.017\$45.00\$30.00013.241.018\$45.00\$30.00013.241.022\$47.70\$31.80	013.241.007	\$45.00	\$30.00
013.241.018 \$45.00 \$30.00 013.241.022 \$47.70 \$31.80	013.241.014	\$45.00	\$30.00
013.241.022 \$47.70 \$31.80	013.241.017	\$45.00	\$30.00
013.241.022 \$47.70 \$31.80	013.241.018	\$45.00	\$30.00
013.241.026 \$46.34 \$30.90	013.241.026	\$46.34	\$30.90

Parcel	Water Available	Wastewater Available
013.241.027	\$45.00	\$30.00
013.241.028	\$45.00	\$30.00
013.241.029	\$45.00	\$30.00
013.242.001	\$45.00	\$30.00
013.242.002	\$45.00	\$30.00
013.242.003	\$45.00	\$30.00
013.242.004	\$45.00	\$30.00
013.242.005	\$45.00	\$30.00
013.242.008	\$45.00	\$30.00
013.242.011	\$45.00	\$30.00
013.242.016	\$45.00	\$30.00
013.242.022	\$45.00	\$30.00
013.242.025	\$45.00	\$30.00
013.242.025	\$45.00	\$30.00
013.242.027	\$45.00	\$30.00
013.242.029		
	\$45.00	\$30.00
013.242.033	\$45.00	\$30.00
013.242.034	\$45.00	\$30.00
013.251.004	\$45.00	\$30.00
013.251.007	\$46.34	\$30.90
013.251.008	\$47.70	\$31.80
013.251.009	\$45.00	\$30.00
013.251.010	\$45.00	\$30.00
013.251.011	\$45.00	\$30.00
013.261.001	\$45.00	\$30.00
013.261.003	\$45.00	\$30.00
013.261.012	\$45.00	\$30.00
013.261.013	\$45.00	\$30.00
013.261.014	\$45.00	\$30.00
013.261.015	\$45.00	\$30.00
013.261.020	\$45.00	\$30.00
013.261.021	\$45.00	\$30.00
013.261.022	\$45.00	\$30.00
013.261.023	\$45.00	\$30.00
013.261.024	\$45.00	\$30.00
013.261.025	\$46.34	\$30.90
013.261.025	\$45.00	\$30.00
013.262.001	\$45.00	\$30.00
013.262.002	\$45.00	\$30.00
013.262.003	\$45.00	\$30.00
013.262.006	\$45.00	\$30.00
013.262.008	\$45.00	\$30.00
013.262.014	\$45.00	\$30.00
013.262.016	\$45.00	\$30.00
013.263.001	\$45.00	\$30.00
013.263.002	\$45.00	\$30.00
013.263.003	\$45.00	\$30.00
013.263.004	\$45.00	\$30.00
013.263.005	\$45.00	\$30.00
013.263.006	\$45.00	\$30.00
013.263.007	\$45.00	\$30.00
013.263.009	\$45.00	\$30.00
013.263.010	\$45.00	\$30.00
013.263.011	\$45.00	\$30.00
013.264.004	\$45.00	\$30.00
013.264.006	\$45.00	\$30.00
013.264.007	\$45.00	\$30.00
013.207.007		

Parcel	Water Available	Wastewater Available
013.264.008	\$45.00	\$30.00
013.264.017	\$45.00	\$30.00
013.264.018	\$45.00	\$30.00
013.264.019	\$45.00	\$30.00
013.265.019	\$45.00	\$30.00
013.265.021	\$45.00	\$30.00
013.265.022	\$45.00	\$30.00
013.265.023	\$45.00	\$30.00
013.291.006	\$45.00	\$30.00
013.292.007	\$45.00	\$30.00
013.292.008	\$45.00	\$30.00
013.292.010	\$45.00	\$30.00
013.292.011	\$45.00	\$30.00
013.292.017	\$45.00	\$30.00
013.292.020	\$46.34	\$30.90
013.292.023	\$45.00	\$30.00
013.293.001	\$45.00	\$30.00
013.293.002	\$45.00	\$30.00
013.293.002	\$45.00	\$30.00
013.293.003	\$45.00	\$30.00
013.293.004	\$45.00	\$30.00
	\$45.00	
013.293.006		\$30.00
013.293.009	\$45.00	\$30.00
013.293.011	\$45.00	\$30.00
013.293.012	\$45.00	\$30.00
013.294.001	\$45.00	\$30.00
013.294.006	\$45.00	\$30.00
013.294.010	\$45.00	\$30.00
013.294.016	\$45.00	\$30.00
013.294.017	\$45.00	\$30.00
013.294.018	\$45.00	\$30.00
013.294.021	\$45.00	\$30.00
013.294.026	\$45.00	\$30.00
013.294.027	\$45.00	\$30.00
013.294.028	\$45.00	\$30.00
013.294.029	\$45.00	\$30.00
013.294.030	\$45.00	\$30.00
013.294.034	\$45.00	\$30.00
013.294.035	\$45.00	\$30.00
013.294.042	\$45.00	\$30.00
013.294.043	\$45.00	\$30.00
013.295.003	\$45.00	\$30.00
013.301.001	\$45.00	\$30.00
013.301.002	\$45.00	\$30.00
013.301.003	\$45.00	\$30.00
013.301.004	\$45.00	\$30.00
013.301.006	\$45.00	\$30.00
013.301.007	\$45.00	\$30.00
013.301.008	\$45.00	\$30.00
013.301.010	\$45.00	\$30.00
013.301.014	\$45.00	\$30.00
013.301.014	\$45.00	\$30.00
013.301.017	\$45.00	\$30.00
013.301.020	\$45.00	\$30.00
013.301.021	\$45.00	\$30.00
013.301.022	\$45.00	\$30.00
013.301.023	\$45.00	\$30.00

Parcel	Water Available	Wastewater Available
013.301.024	\$45.00	\$30.00
013.301.026	\$45.00	\$30.00
013.301.027	\$45.00	\$30.00
013.301.028	\$45.00	\$30.00
013.301.029	\$45.00	\$30.00
013.301.030	\$45.00	\$30.00
013.301.031	\$45.00	\$30.00
013.301.035	\$45.00	\$30.00
013.301.036	\$45.00	\$30.00
013.301.037	\$45.00	\$30.00
013.301.038	\$45.00	\$30.00
013.301.039	\$45.00	\$30.00
013.301.040	\$45.00	\$30.00
013.301.041	\$45.00	\$30.00
013.301.042	\$45.00	\$30.00
013.301.045	\$45.00	\$30.00
013.301.048	\$45.00	\$30.00
013.301.049	\$45.00	\$30.00
013.301.050	\$45.00	\$30.00
013.301.051	\$45.00	\$30.00
013.311.002	\$45.00	\$30.00
013.311.003	\$45.00	\$30.00
013.311.004	\$45.00	\$30.00
013.311.005	\$45.00	\$30.00
013.311.006	\$45.00	\$30.00
	\$45.00	
013.311.007		\$30.00
013.311.009	\$45.00	\$30.00
013.311.010	\$45.00	\$30.00
013.311.012	\$45.00	\$30.00
013.311.013	\$45.00	\$30.00
013.311.014	\$45.00	\$30.00
013.311.015	\$45.00	\$30.00
013.311.016	\$45.00	\$30.00
013.311.017	\$45.00	\$30.00
013.311.018	\$45.00	\$30.00
013.311.019	\$45.00	\$30.00
013.311.020	\$45.00	\$30.00
013.311.021	\$45.00	\$30.00
013.312.001	\$45.00	\$30.00
013.312.002	\$45.00	\$30.00
013.312.003	\$45.00	\$30.00
013.312.004	\$45.00	\$30.00
013.312.005	\$45.00	\$30.00
013.312.006	\$45.00	\$30.00
013.312.007	\$45.00	\$30.00
013.312.008	\$45.00	\$30.00
013.312.009	\$45.00	\$30.00
013.312.010	\$45.00	\$30.00
013.312.011	\$45.00	\$30.00
013.312.012	\$45.00	\$30.00
013.312.013	\$45.00	\$30.00
013.312.013	\$45.00	\$30.00
013.312.014	\$45.00	\$30.00
		\$30.00
013.312.016	\$45.00	
013.312.017	\$45.00	\$30.00

Parcel	Water Available	Wastewater Available
013.313.002	\$45.00	\$30.00
013.313.003	\$45.00	\$30.00
013.313.006	\$45.00	\$30.00
013.313.007	\$45.00	\$30.00
013.313.008	\$45.00	\$30.00
013.313.009	\$45.00	\$30.00
013.313.010	\$45.00	\$30.00
013.313.011	\$45.00	\$30.00
013.313.012	\$45.00	\$30.00
013.313.015	\$45.00	\$30.00
013.321.002	\$45.00	\$30.00
013.321.002	\$45.00	\$30.00
013.321.004	\$45.00	\$30.00
013.321.004	\$45.00	\$30.00
013.321.006	\$45.00	\$30.00
013.321.007	\$45.00	\$30.00
013.321.013	\$45.00	\$30.00
013.321.014	\$45.00	\$30.00
013.322.001	\$45.00	\$30.00
013.322.002	\$45.00	\$30.00
013.322.003	\$45.00	\$30.00
013.322.004	\$45.00	\$30.00
013.322.005	\$45.00	\$30.00
013.322.006	\$45.00	\$30.00
013.322.007	\$45.00	\$30.00
013.322.008	\$45.00	\$30.00
013.322.009	\$45.00	\$30.00
013.323.001	\$45.00	\$30.00
013.323.002	\$45.00	\$30.00
013.323.003	\$45.00	\$30.00
013.323.004	\$45.00	\$30.00
013.323.004	\$45.00	\$30.00
013.323.006	\$45.00	\$30.00
013.323.007	\$45.00	\$30.00
013.323.008	\$45.00	\$30.00
013.323.010	\$45.00	\$30.00
013.324.001	\$45.00	\$30.00
013.324.002	\$45.00	\$30.00
013.324.003	\$45.00	\$30.00
013.324.004	\$45.00	\$30.00
013.324.005	\$45.00	\$30.00
013.324.006	\$45.00	\$30.00
013.324.007	\$45.00	\$30.00
013.324.008	\$45.00	\$30.00
013.324.013	\$45.00	\$30.00
013.324.014	\$45.00	\$30.00
013.324.015	\$45.00	\$30.00
013.324.017	\$45.00	\$30.00
013.324.017	\$45.00	\$30.00
013.324.021	\$45.00	\$30.00
013.325.001	\$45.00	\$30.00
013.325.002	\$45.00	\$30.00
013.325.003	\$45.00	\$30.00
013.325.004	\$45.00	\$30.00
013.325.005	\$45.00	\$30.00
013.325.006	\$45.00	\$30.00
013.325.007	\$45.00	\$30.00

Parcel	Water Available	Wastewater Available
013.325.008	\$45.00	\$30.00
013.325.009	\$45.00	\$30.00
013.325.010	\$45.00	\$30.00
013.325.011	\$45.00	\$30.00
013.331.001	\$46.34	\$30.00
013.331.002	\$46.34	
013.331.003	\$46.34	
013.331.004	\$45.00	
013.331.005	\$46.34	
013.331.006	\$45.00	
013.331.008	\$45.00	
013.331.009	\$45.00	
013.331.014	\$46.34	
013.331.014	\$45.00	
013.331.016	\$45.00	
013.331.017	\$45.00	
013.331.018	\$45.00	
013.331.023	\$45.00	
013.331.024	\$45.00	
013.331.025	\$45.00	
013.331.026	\$45.00	
013.331.027	\$45.00	
013.331.028	\$45.00	
013.331.035	\$45.00	
013.331.036	\$45.00	
013.331.037	\$45.00	
013.331.039	\$45.00	
013.331.040	\$45.00	
013.331.041	\$45.00	
013.331.042	\$46.34	
013.331.043	\$45.00	
013.331.044	\$45.00	
013.331.045	\$45.00	
013.331.045	\$45.00	
013.331.040		
	\$45.00	
013.331.048	\$45.00	
013.331.049	\$45.00	
013.331.050	\$46.34	
013.331.051	\$46.34	
013.341.001	\$45.00	\$30.00
013.341.002	\$45.00	\$30.00
013.341.003	\$45.00	\$30.00
013.341.004	\$45.00	\$30.00
013.341.005	\$45.00	\$30.00
013.341.006	\$45.00	\$30.00
013.341.007	\$45.00	\$30.00
013.341.010	\$45.00	\$30.00
013.341.012	\$45.00	\$30.00
013.341.013	\$45.00	\$30.00
013.341.014	\$45.00	\$30.00
013.341.015	\$45.00	\$30.00
013.341.016	\$45.00	\$30.00
013.341.017	\$45.00	\$30.00
013.341.017	\$45.00	\$30.00
013.341.018	\$45.00	\$30.00
013.341.020	\$45.00	\$30.00
013.341.021	\$45.00	\$30.00

Parcel	Water Available	Wastewater Available
013.341.024	\$45.00	\$30.00
013.341.027	\$45.00	\$30.00
013.341.028	\$45.00	\$30.00
013.341.029	\$45.00	\$30.00
013.351.001	\$45.00	\$30.00
013.351.004	\$45.00	\$30.00
013.351.006	\$45.00	\$30.00
013.351.007	\$45.00	\$30.00
013.351.008	\$45.00	\$30.00
013.351.009	\$45.00	\$30.00
013.351.011	\$45.00	\$30.00
013.351.012	\$45.00	\$30.00
013.351.013	\$45.00	\$30.00
013.351.015	\$45.00	\$30.00
013.351.016	\$45.00	\$30.00
013.351.017	\$45.00	\$30.00
013.351.037	\$45.00	\$30.00
013.351.037	\$45.00	\$30.00
	\$45.00	
013.351.040	\$45.00	\$30.00
013.351.041		\$30.00
013.351.042	\$45.00	\$30.00
013.351.044	\$45.00	\$30.00
013.351.045	\$45.00	\$30.00
013.351.047	\$45.00	\$30.00
013.351.048	\$45.00	\$30.00
013.351.049	\$45.00	\$30.00
013.351.050	\$45.00	\$30.00
013.351.051	\$45.00	\$30.00
013.351.053	\$45.00	\$30.00
013.351.054	\$45.00	\$30.00
013.361.021	\$45.00	\$30.00
013.361.022	\$45.00	\$30.00
013.361.023	\$45.00	\$30.00
013.361.024	\$45.00	\$30.00
013.361.025	\$45.00	\$30.00
013.361.026	\$45.00	\$30.00
013.361.027	\$45.00	\$30.00
013.361.028	\$45.00	\$30.00
013.361.029	\$45.00	\$30.00
013.361.030	\$45.00	\$30.00
013.361.031	\$45.00	\$30.00
013.361.032	\$45.00	\$30.00
013.361.033	\$45.00	\$30.00
013.361.034	\$45.00	\$30.00
013.361.035	\$45.00	\$30.00
013.361.036	\$45.00	\$30.00
013.371.001	\$45.00	\$30.00
013.371.002	\$45.00	\$30.00
013.371.002	\$45.00	\$30.00
013.371.003	\$45.00	\$30.00
013.371.004	\$45.00	\$30.00
013.371.005	\$45.00	\$30.00
013.371.007	\$45.00	\$30.00
013.371.008	\$45.00	\$30.00
013.371.009	\$45.00	\$30.00
013.371.010	\$45.00	\$30.00
013.371.011	\$45.00	\$30.00

Parcel	Water Available	Wastewater Available
013.371.012	\$45.00	\$30.00
013.371.013	\$45.00	\$30.00
013.371.014	\$45.00	\$30.00
013.371.015	\$45.00	\$30.00
013.371.016	\$45.00	\$30.00
013.371.017	\$45.00	\$30.00
013.371.018	\$45.00	\$30.00
013.371.019	\$45.00	\$30.00
013.371.020	\$45.00	\$30.00
013.371.022	\$45.00	\$30.00
013.371.023	\$45.00	\$30.00
013.371.026	\$45.00	\$30.00
013.371.027	\$45.00	\$30.00
013.371.028	\$45.00	\$30.00
013.371.029	\$45.00	\$30.00
013.371.035	\$45.00	\$30.00
013.371.036	\$45.00	\$30.00
013.381.002	\$47.70	\$31.80
013.381.002	\$47.70	\$31.80
013.381.004	\$46.34	\$30.90
022.012.001	\$45.00	\$30.00
022.012.015	\$45.00	\$30.00
022.012.013	\$45.00	\$30.00
022.012.010	\$45.00	\$30.00
022.012.028	\$45.00	\$30.00
022.012.029	\$45.00	\$30.00
022.012.029	\$45.00	\$30.00
022.012.030	\$45.00	\$30.00
022.012.031	\$45.00	\$30.00
022.013.019	\$45.00	\$30.00
022.013.040	\$45.00	\$30.00
022.013.045	\$45.00	\$30.00
022.013.048	\$45.00	\$30.00
022.013.048	\$45.00	\$30.00
022.013.049	\$45.00	
		\$30.00
022.013.053	\$45.00	\$30.00
022.013.055	\$45.00	\$30.00
022.013.056	\$45.00	\$30.00
022.013.057	\$45.00	
022.013.058	\$45.00	\$30.00
022.014.001	\$45.00	\$30.00
022.014.004	\$45.00	\$30.00
022.014.007	\$45.00	\$30.00
022.014.008	\$45.00	\$30.00
022.014.021	\$45.00	\$30.00
022.014.036	\$45.00	\$30.00
022.014.037	\$45.00	\$30.00
022.014.038	\$45.00	\$30.00
022.014.039	\$45.00	\$30.00
022.014.040	\$45.00	\$30.00
022.014.043	\$45.00	\$30.00
022.014.045	\$45.00	\$30.00
022.014.046	\$45.00	\$30.00
022.021.009	\$45.00	\$30.00
022.021.017	\$45.00	\$30.00
022.021.019	\$45.00	\$30.00
022.021.020	\$45.00	\$30.00

022.021.021	\$45.00	620.00
		\$30.00
022.021.022	\$45.00	\$30.00
022.021.023	\$45.00	\$30.00
022.021.024	\$45.00	\$30.00
022.021.025	\$45.00	\$30.00
022.022.002	\$45.00	\$30.00
022.022.003	\$45.00	\$30.00
022.022.006	\$45.00	\$30.00
022.022.011	\$45.00	\$30.00
022.022.013	\$45.00	\$30.00
022.022.019	\$45.00	\$30.00
022.022.020	\$45.00	\$30.00
022.022.025	\$45.00	\$30.00
022.022.026	\$45.00	\$30.00
022.022.027	\$45.00	\$30.00
022.022.032	\$45.00	\$30.00
022.022.033	\$45.00	\$30.00
022.022.038	\$45.00	\$30.00
022.022.039	\$45.00	\$30.00
022.022.040	\$45.00	\$30.00
022.022.040	\$45.00	\$30.00
022.022.041	\$45.00	\$30.00
022.022.043	\$45.00	\$30.00
022.023.004	\$45.00	\$30.00
022.023.005	\$45.00	\$30.00
022.023.005	\$45.00	\$30.00
022.023.000	\$45.00	\$30.00
022.023.011	\$45.00	\$30.00
022.023.013	\$45.00	\$30.00
022.023.014	\$45.00	\$30.00
022.023.019	\$45.00	\$30.00
022.023.020	\$45.00	\$30.00
022.023.021	\$45.00	\$30.00
022.023.022	\$45.00	\$30.00
022.023.026	\$45.00	
		\$30.00
022.023.030	\$45.00	\$30.00
022.023.031	\$45.00	\$30.00
022.023.032	\$45.00	\$30.00
022.024.006	\$45.00	
022.024.026	\$45.00	\$30.00
022.024.027	\$45.00	\$30.00
022.024.036	\$45.00	\$30.00
022.024.037	\$45.00	\$30.00
022.024.041	\$45.00	\$30.00
022.024.042	\$45.00	\$30.00
022.024.045	\$45.00	\$30.00
022.024.047	\$45.00	\$30.00
022.024.048	\$45.00	\$30.00
022.024.049	\$45.00	\$30.00
022.026.037	\$45.00	\$30.00
022.026.040	\$45.00	\$30.00
022.026.043	\$45.00	\$30.00
022.026.044	\$45.00	\$30.00
022.026.045	\$45.00	\$30.00
022.031.007	\$45.00	\$30.00
022.031.008	\$45.00	\$30.00
022.031.016	\$45.00	\$30.00

Parcel	Water Available	Wastewater Available
022.031.018	\$45.00	\$30.00
022.031.022	\$45.00	\$30.00
022.031.024	\$45.00	\$30.00
022.031.025	\$45.00	\$30.00
022.031.026	\$45.00	\$30.00
022.032.001	\$45.00	\$30.00
022.032.002	\$45.00	\$30.00
022.032.015	\$45.00	\$30.00
022.032.016	\$45.00	\$30.00
022.032.025	\$45.00	\$30.00
022.032.027	\$45.00	\$30.00
022.032.033	\$45.00	\$30.00
022.032.034	\$45.00	\$30.00
022.032.034	\$45.00	\$30.00
	-	
022.032.039	\$45.00	\$30.00
022.032.041	\$45.00	\$30.00
022.032.042	\$45.00	\$30.00
022.032.043	\$45.00	\$30.00
022.033.004	\$45.00	\$30.00
022.033.009	\$45.00	\$30.00
022.033.010	\$45.00	\$30.00
022.033.013	\$45.00	\$30.00
022.033.016	\$45.00	\$30.00
022.033.017	\$45.00	\$30.00
022.033.018	\$45.00	\$30.00
022.033.019	\$45.00	\$30.00
022.033.029	\$45.00	\$30.00
022.033.030	\$45.00	\$30.00
022.033.032	\$45.00	\$30.00
022.033.033	\$45.00	\$30.00
022.033.035	\$45.00	\$30.00
022.033.037	\$45.00	\$30.00
022.033.039	\$45.00	\$30.00
022.033.041	\$45.00	\$30.00
022.033.042	\$45.00	\$30.00
022.034.001	\$45.00	\$30.00
022.034.002	\$45.00	\$30.00
022.034.003	\$45.00	\$30.00
022.034.004	\$45.00	\$30.00
022.034.009	\$45.00	\$30.00
022.034.013	\$45.00	\$30.00
022.034.021	\$45.00	\$30.00
022.034.023	\$45.00	\$30.00
022.034.025	\$45.00	\$30.00
022.034.027	\$45.00	\$30.00
022.034.029	\$45.00	\$30.00
022.034.030	\$45.00	\$30.00
022.035.005	\$45.00	\$30.00
022.035.011	\$45.00	\$30.00
022.035.011	\$45.00	\$30.00
022.035.018	\$45.00	\$30.00
022.035.022	\$45.00	\$30.00
022.035.023	\$45.00	\$30.00
022.035.025	\$45.00	\$30.00
022.035.026	\$45.00	\$30.00
022.035.027	\$45.00	\$30.00
022.041.001	\$45.00	\$30.00

Parcel	Water Available	Wastewater Available
022.041.009	\$45.00	\$30.00
022.041.010	\$45.00	\$30.00
022.041.011	\$45.00	\$30.00
022.041.013	\$45.00	\$30.00
022.041.015	\$45.00	\$30.00
022.041.016	\$45.00	\$30.00
022.041.017	\$45.00	\$30.00
022.041.018	\$45.00	\$30.00
022.042.009	\$45.00	\$30.00
022.042.010	\$45.00	\$30.00
022.042.031	\$45.00	\$30.00
022.042.037	\$45.00	\$30.00
022.042.038	\$45.00	\$30.00
022.042.039	\$45.00	\$30.00
022.042.040	\$45.00	\$30.00
	\$45.00	
022.042.041		\$30.00
022.042.042	\$45.00	\$30.00
022.042.043	\$45.00	\$30.00
022.042.045	\$45.00	\$30.00
022.042.046	\$45.00	\$30.00
022.042.050	\$45.00	\$30.00
022.042.051	\$45.00	\$30.00
022.042.053	\$45.00	\$30.00
022.042.054	\$45.00	\$30.00
022.043.002	\$45.00	\$30.00
022.043.003	\$45.00	\$30.00
022.043.010	\$45.00	\$30.00
022.043.013	\$45.00	\$30.00
022.043.014	\$45.00	\$30.00
022.043.015	\$45.00	\$30.00
022.043.016	\$45.00	\$30.00
022.044.008	\$45.00	\$30.00
022.044.009	\$45.00	\$30.00
022.044.013	\$45.00	\$30.00
022.044.014	\$45.00	\$30.00
022.044.026	\$45.00	\$30.00
022.044.029	\$45.00	\$30.00
022.044.025	\$45.00	\$30.00
022.044.030	\$45.00	\$30.00
022.044.033	\$45.00	\$30.00
022.044.037	\$45.00	\$30.00
022.044.038	\$45.00	\$30.00
022.044.039	\$45.00	\$30.00
022.044.040	\$45.00	\$30.00
022.044.041	\$45.00	\$30.00
022.044.044	\$45.00	\$30.00
022.045.001	\$45.00	\$30.00
022.045.003	\$45.00	\$30.00
022.045.006	\$45.00	\$30.00
022.045.007	\$45.00	\$30.00
022.045.009	\$45.00	\$30.00
022.045.010	\$45.00	\$30.00
022.045.019	\$45.00	\$30.00
022.045.020	\$45.00	\$30.00
022.045.024	\$45.00	\$30.00
022.045.024	\$45.00	\$30.00
022.045.027	\$45.00	\$30.00
022.043.027	Ş43.UU	ο υ. υυ

Parcel	Water Available	Wastewater Available
022.045.028	\$45.00	\$30.00
022.045.029	\$45.00	\$30.00
022.046.003	\$45.00	\$30.00
022.046.004	\$45.00	\$30.00
022.047.005	\$45.00	\$30.00
022.048.004	\$45.00	\$30.00
022.048.008	\$45.00	\$30.00
022.048.009	\$45.00	\$30.00
022.052.001	\$45.00	\$30.00
022.052.008	\$45.00	\$30.00
022.052.012	\$45.00	\$30.00
022.052.021	\$45.00	\$30.00
022.052.021	\$45.00	\$30.00
022.052.023	\$45.00	\$30.00
022.052.024	\$45.00	\$30.00
022.052.038	\$45.00	\$30.00
022.052.039	\$45.00	\$30.00
022.052.045	\$45.00	\$30.00
022.052.047	\$45.00	\$30.00
022.052.049	\$45.00	\$30.00
022.052.052	\$45.00	\$30.00
022.052.053	\$45.00	\$30.00
022.053.013	\$45.00	\$30.00
022.053.034	\$45.00	\$30.00
022.053.037	\$45.00	\$30.00
022.053.041	\$45.00	\$30.00
022.053.043	\$45.00	\$30.00
022.053.044	\$45.00	\$30.00
022.053.045	\$45.00	\$30.00
022.053.051	\$45.00	\$30.00
022.053.052	\$45.00	\$30.00
022.053.053	\$45.00	\$30.00
022.053.054	\$45.00	\$30.00
022.061.007	\$45.00	\$30.00
022.071.044	\$45.00	\$30.00
022.071.044	\$45.00	\$30.00
022.071.070	\$45.00	\$30.00
022.071.077	\$45.00	\$30.00
022.071.080	\$45.00	\$30.00
022.071.086	\$45.00	\$30.00
022.071.087	\$45.00	\$30.00
022.071.088	\$45.00	\$30.00
022.071.089	\$45.00	\$30.00
022.072.035	\$45.00	\$30.00
022.072.037	\$45.00	\$30.00
022.083.001	\$45.00	\$30.00
022.083.002	\$45.00	\$30.00
022.083.003	\$45.00	\$30.00
022.083.007	\$45.00	\$30.00
022.083.009	\$45.00	\$30.00
022.083.010	\$45.00	\$30.00
022.083.011	\$45.00	\$30.00
022.083.012	\$45.00	\$30.00
022.083.012	\$45.00	\$30.00
022.083.014	\$45.00	\$30.00
022.083.016	\$45.00	\$30.00
022.083.017	\$45.00	\$30.00

Parcel	Water Available	Wastewater Available
022.083.018	\$45.00	\$30.00
022.083.019	\$45.00	\$30.00
022.083.020	\$45.00	\$30.00
022.083.021	\$45.00	\$30.00
022.083.022	\$45.00	\$30.00
022.083.023	\$45.00	\$30.00
022.083.026	\$45.00	\$30.00
022.083.027	\$45.00	\$30.00
022.083.028	\$45.00	\$30.00
022.083.029	\$45.00	\$30.00
022.083.032	\$45.00	\$30.00
022.083.032	\$45.00	\$30.00
022.083.035	\$45.00	\$30.00
022.083.035	\$45.00	
		\$30.00
022.083.041	\$45.00	\$30.00
022.083.042	\$45.00	\$30.00
022.083.043	\$45.00	\$30.00
022.083.044	\$45.00	\$30.00
022.083.046	\$45.00	\$30.00
022.083.047	\$45.00	\$30.00
022.083.048	\$45.00	\$30.00
022.083.049	\$45.00	\$30.00
022.083.052	\$45.00	\$30.00
022.083.053	\$45.00	\$30.00
022.083.054	\$45.00	\$30.00
022.083.056	\$45.00	\$30.00
022.083.057	\$45.00	\$30.00
022.083.058	\$45.00	\$30.00
022.083.061	\$45.00	\$30.00
022.083.064	\$45.00	\$30.00
022.084.001	\$45.00	\$30.00
022.084.002	\$45.00	\$30.00
022.084.005	\$45.00	\$30.00
022.084.005	\$45.00	\$30.00
022.084.007	\$45.00	\$30.00
	\$45.00	\$30.00
022.084.009		
022.084.010	\$45.00	\$30.00
022.084.011	\$45.00	\$30.00
022.084.012	\$45.00	\$30.00
022.084.014	\$45.00	\$30.00
022.084.022	\$45.00	\$30.00
022.084.023	\$45.00	\$30.00
022.084.024	\$45.00	\$30.00
022.084.025	\$45.00	\$30.00
022.084.026	\$45.00	\$30.00
022.084.027	\$45.00	\$30.00
022.084.028	\$45.00	\$30.00
022.084.035	\$45.00	\$30.00
022.084.036	\$45.00	\$30.00
022.084.038	\$45.00	\$30.00
022.084.039	\$45.00	\$30.00
022.084.040	\$45.00	\$30.00
022.084.043	\$45.00	\$30.00
022.084.049	\$45.00	\$30.00
022.084.050	\$45.00	\$30.00
022.084.050	\$45.00	\$30.00
022.084.054	\$45.00	\$30.00

Parcel	Water Available	Wastewater Available
022.084.057	\$45.00	\$30.00
022.084.059	\$45.00	\$30.00
022.084.060	\$45.00	\$30.00
022.084.061	\$45.00	\$30.00
022.084.064	\$45.00	\$30.00
022.084.065	\$45.00	\$30.00
022.084.066	\$45.00	\$30.00
022.091.009	\$45.00	\$30.00
022.091.022	\$45.00	\$30.00
022.091.029	\$45.00	\$30.00
022.091.033	\$45.00	\$30.00
022.091.039	\$45.00	\$30.00
022.091.041	\$45.00	\$30.00
022.091.041	\$45.00	\$30.00
	\$45.00	\$30.00
022.091.046		
022.091.050	\$45.00	\$30.00
022.091.051	\$45.00	\$30.00
022.091.055	\$45.00	\$30.00
022.091.056	\$45.00	\$30.00
022.091.057	\$45.00	\$30.00
022.091.058	\$45.00	\$30.00
022.091.059	\$45.00	\$30.00
022.093.001	\$45.00	\$30.00
022.093.002	\$45.00	\$30.00
022.093.003	\$45.00	\$30.00
022.093.008	\$45.00	\$30.00
022.093.010	\$45.00	\$30.00
022.093.017	\$45.00	\$30.00
022.093.020	\$45.00	\$30.00
022.093.021	\$45.00	\$30.00
022.093.022	\$45.00	\$30.00
022.093.022	\$45.00	\$30.00
022.093.020	\$45.00	\$30.00
	\$45.00	
022.093.033		\$30.00
022.093.037	\$45.00	\$30.00
022.093.040	\$45.00	\$30.00
022.093.041	\$45.00	\$30.00
022.093.044	\$45.00	\$30.00
022.093.045	\$45.00	\$30.00
022.093.053	\$45.00	\$30.00
022.093.054	\$45.00	\$30.00
022.101.001	\$45.00	\$30.00
022.121.004	\$45.00	\$30.00
022.121.008	\$45.00	\$30.00
022.121.009	\$45.00	\$30.00
022.121.010	\$45.00	\$30.00
022.121.016	\$45.00	\$30.00
022.121.017	\$45.00	\$30.00
022.121.018	\$45.00	\$30.00
022.121.020	\$45.00	\$30.00
022.121.020	\$45.00	\$30.00
022.121.022	\$45.00	\$30.00
022.122.004	\$45.00	\$30.00
022.122.005	\$45.00	\$30.00
022.122.006	\$45.00	\$30.00
022.122.011	\$45.00	\$30.00
022.122.012	\$45.00	\$30.00

Parcel	Water Available	Wastewater Available
022.122.013	\$45.00	\$30.00
022.122.014	\$45.00	\$30.00
022.122.031	\$45.00	\$30.00
022.122.033	\$45.00	\$30.00
022.122.034	\$45.00	\$30.00
022.122.035	\$45.00	\$30.00
022.122.038	\$45.00	\$30.00
022.123.003	\$45.00	\$30.00
022.123.007	\$45.00	\$30.00
022.123.008	\$45.00	\$30.00
022.123.009	\$45.00	\$30.00
022.123.010	\$45.00	\$30.00
022.123.011	\$45.00	\$30.00
022.123.020	\$45.00	\$30.00
022.123.023	\$45.00	\$30.00
022.123.023	\$45.00	\$30.00
022.123.024	\$45.00	\$30.00
022.123.025	\$45.00	\$30.00
022.123.026	\$45.00	\$30.00
022.123.028	\$45.00	\$30.00
022.123.029	\$45.00	\$30.00
022.123.030	\$45.00	\$30.00
022.123.031	\$45.00	\$30.00
022.123.032	\$45.00	\$30.00
022.123.033	\$45.00	\$30.00
022.123.034	\$45.00	\$30.00
022.123.035	\$45.00	\$30.00
022.123.037	\$45.00	\$30.00
022.123.038	\$45.00	\$30.00
022.123.039	\$45.00	\$30.00
022.123.040	\$45.00	\$30.00
022.123.041	\$45.00	\$30.00
022.123.044	\$45.00	\$30.00
022.124.004	\$45.00	\$30.00
022.124.005	\$45.00	\$30.00
022.124.006	\$45.00	\$30.00
022.124.007	\$45.00	\$30.00
022.124.008	\$45.00	\$30.00
022.124.009	\$45.00	\$30.00
022.124.031	\$45.00	\$30.00
022.124.034	\$45.00	\$30.00
022.124.035	\$45.00	\$30.00
022.124.036	\$45.00	\$30.00
022.124.037	\$45.00	\$30.00
022.125.001	\$45.00	\$30.00
022.126.001	\$45.00	\$30.00
022.126.003	\$45.00	\$30.00
022.126.037	\$45.00	\$30.00
022.126.039	\$45.00	\$30.00
022.126.041	\$45.00	\$30.00
022.131.004	\$45.00	\$30.00
022.131.004	\$45.00	\$30.00
022.131.000	\$45.00	\$30.00
022.131.014	\$45.00	\$30.00
022.131.021	\$45.00	\$30.00
022.131.023	\$45.00	\$30.00
022.131.026	\$45.00	\$30.00

Parcel	Water Available	Wastewater Available
022.131.027	\$45.00	\$30.00
022.131.034	\$45.00	\$30.00
022.131.036	\$45.00	\$30.00
022.131.038	\$45.00	\$30.00
022.131.048	\$45.00	\$30.00
022.131.050	\$45.00	\$30.00
022.131.059	\$45.00	\$30.00
022.141.011	\$45.00	\$30.00
022.141.016	\$45.00	\$30.00
022.141.017	\$45.00	\$30.00
022.141.018	\$45.00	\$30.00
022.141.026	\$45.00	\$30.00
022.141.028	\$45.00	\$30.00
022.141.028	\$45.00	\$30.00
022.141.033	\$45.00	\$30.00
022.141.034	\$45.00	\$30.00
022.141.035	\$45.00	\$30.00
022.141.036	\$45.00	\$30.00
022.141.038	\$45.00	\$30.00
022.141.039	\$45.00	\$30.00
022.141.045	\$45.00	\$30.00
022.141.046	\$45.00	\$30.00
022.151.024	\$45.00	\$30.00
022.151.053	\$45.00	\$30.00
022.151.054	\$45.00	\$30.00
022.151.061	\$45.00	\$30.00
022.151.067	\$45.00	\$30.00
022.151.069	\$45.00	\$30.00
022.151.076	\$45.00	\$30.00
022.151.077	\$45.00	\$30.00
022.151.078	\$45.00	\$30.00
022.151.081	\$45.00	\$30.00
022.151.082	\$45.00	\$30.00
022.151.082	\$45.00	\$30.00
022.151.084	\$45.00	
		\$30.00
022.151.086	\$45.00	\$30.00
022.151.087	\$45.00	\$30.00
022.151.088	\$45.00	\$30.00
022.161.006	\$45.00	\$30.00
022.161.007	\$45.00	\$30.00
022.161.008	\$45.00	\$30.00
022.161.009	\$45.00	\$30.00
022.162.010	\$45.00	\$30.00
022.162.011	\$45.00	\$30.00
022.162.012	\$45.00	\$30.00
022.162.013	\$45.00	\$30.00
022.162.017	\$45.00	\$30.00
022.162.018	\$45.00	\$30.00
022.162.019	\$45.00	\$30.00
022.163.002	\$45.00	\$30.00
022.163.004	\$45.00	\$30.00
022.163.004	\$45.00	\$30.00
022.163.006	\$45.00	\$30.00
022.163.007	\$45.00	\$30.00
022.163.009	\$45.00	\$30.00
022.163.010	\$45.00	\$30.00
022.171.001	\$45.00	\$30.00

Parcel	Water Available	Wastewater Available
022.171.002	\$45.00	\$30.00
022.171.003	\$45.00	\$30.00
022.171.004	\$45.00	\$30.00
022.171.005	\$45.00	\$30.00
022.171.006	\$45.00	\$30.00
022.171.017	\$45.00	\$30.00
022.171.024	\$45.00	\$30.00
022.171.028	\$45.00	\$30.00
022.171.031	\$45.00	\$30.00
022.171.034	\$45.00	\$30.00
022.171.035	\$45.00	\$30.00
022.171.036	\$45.00	\$30.00
022.171.040	\$45.00	\$30.00
022.171.040	\$45.00	\$30.00
022.171.041	\$45.00	\$30.00
022.171.048	\$45.00	\$30.00
022.171.049	\$45.00	\$30.00
022.171.052	\$45.00	\$30.00
022.171.053	\$45.00	\$30.00
022.171.054	\$45.00	\$30.00
022.171.055	\$45.00	\$30.00
022.171.056	\$45.00	\$30.00
022.171.057	\$45.00	\$30.00
022.172.002	\$45.00	\$30.00
022.172.004	\$45.00	\$30.00
022.172.005	\$45.00	\$30.00
022.172.018	\$45.00	\$30.00
022.172.021	\$45.00	\$30.00
022.172.022	\$45.00	\$30.00
022.172.023	\$45.00	\$30.00
022.172.025	\$45.00	\$30.00
022.172.029	\$45.00	\$30.00
022.172.030	\$45.00	\$30.00
022.172.031	\$45.00	\$30.00
022.172.033	\$45.00	\$30.00
022.172.036	\$45.00	\$30.00
022.172.039	\$45.00	\$30.00
022.172.035	\$45.00	\$30.00
022.172.044	\$45.00	\$30.00
022.172.049	\$45.00	\$30.00
022.172.050	\$45.00	\$30.00
022.172.052	\$45.00	\$30.00
022.172.053	\$45.00	\$30.00
022.172.054	\$45.00	\$30.00
022.172.055	\$45.00	\$30.00
022.172.057	\$45.00	\$30.00
022.172.059	\$45.00	\$30.00
022.172.060	\$45.00	\$30.00
022.172.061	\$45.00	\$30.00
022.181.003	\$45.00	\$30.00
022.181.006	\$45.00	\$30.00
022.181.007	\$45.00	\$30.00
022.181.010	\$45.00	\$30.00
022.181.011	\$45.00	\$30.00
022.181.014	\$45.00	\$30.00
022.181.015	\$45.00	\$30.00
022.181.015	\$45.00	\$30.00
022.101.010	242.00	

Parcel	Water Available	Wastewater Available
022.181.017	\$45.00	\$30.00
022.181.018	\$45.00	\$30.00
022.181.026	\$45.00	\$30.00
022.181.033	\$45.00	\$30.00
022.181.034	\$45.00	\$30.00
022.181.035	\$45.00	\$30.00
022.181.042	\$45.00	\$30.00
022.181.047	\$45.00	\$30.00
022.181.049	\$45.00	\$30.00
022.181.052	\$45.00	\$30.00
022.181.053	\$45.00	\$30.00
022.181.054	\$45.00	\$30.00
022.181.055	\$45.00	\$30.00
022.181.055	\$45.00	\$30.00
022.181.056	\$45.00	\$30.00
022.181.059	\$45.00	\$30.00
022.181.061	\$45.00	\$30.00
022.181.062	\$45.00	\$30.00
022.181.063	\$45.00	\$30.00
022.181.064	\$45.00	\$30.00
022.181.065	\$45.00	\$30.00
022.182.011	\$45.00	\$30.00
022.182.012	\$45.00	\$30.00
022.182.013	\$45.00	\$30.00
022.182.014	\$45.00	\$30.00
022.182.015	\$45.00	\$30.00
022.182.016	\$45.00	\$30.00
022.182.017	\$45.00	\$30.00
022.182.020	\$45.00	\$30.00
022.182.021	\$45.00	\$30.00
022.182.022	\$45.00	\$30.00
022.182.025	\$45.00	\$30.00
022.182.026	\$45.00	\$30.00
022.182.029	\$45.00	\$30.00
022.182.037	\$45.00	\$30.00
022.182.038	\$45.00	\$30.00
022.182.039	\$45.00	\$30.00
022.182.042	\$45.00	\$30.00
022.182.043	\$45.00	\$30.00
022.182.043	\$45.00	\$30.00
022.182.047	\$45.00	\$30.00
022.182.048	\$45.00	\$30.00
022.182.051	\$45.00	\$30.00
022.182.057	\$45.00	\$30.00
022.182.058	\$45.00	\$30.00
022.182.061	\$45.00	\$30.00
022.182.063	\$45.00	\$30.00
022.182.064	\$45.00	\$30.00
022.182.065	\$45.00	\$30.00
022.182.066	\$45.00	\$30.00
022.182.068	\$45.00	\$30.00
	φ.0100	
022.182.069	\$45.00	\$30.00
022.182.069 022.182.070		\$30.00 \$30.00
	\$45.00	
022.182.070	\$45.00 \$45.00	\$30.00
022.182.070 022.182.071	\$45.00 \$45.00 \$45.00	\$30.00 \$30.00

Parcel	Water Available	Wastewater Available
022.191.020	\$45.00	\$30.00
022.191.024	\$45.00	\$30.00
022.191.027	\$45.00	\$30.00
022.191.029	\$45.00	\$30.00
022.191.030	\$45.00	\$30.00
022.191.034	\$45.00	\$35.00
022.192.003	\$45.00	\$30.00
022.192.007	\$45.00	\$30.00
022.192.014	\$45.00	\$30.00
022.192.019	\$45.00	\$30.00
022.192.029	\$45.00	\$30.00
022.192.023	\$45.00	\$30.00
	\$45.00	
022.192.036		\$30.00
022.192.037	\$45.00	\$30.00
022.192.039	\$45.00	\$30.00
022.192.041	\$45.00	\$30.00
022.192.043	\$45.00	\$30.00
022.192.045	\$45.00	\$30.00
022.192.048	\$45.00	\$30.00
022.192.049	\$45.00	\$30.00
022.193.004	\$45.00	\$30.00
022.193.011	\$45.00	\$30.00
022.193.013	\$45.00	\$30.00
022.193.014	\$45.00	\$30.00
022.193.019	\$45.00	\$30.00
022.193.015	\$45.00	\$30.00
022.193.026	\$45.00	\$30.00
022.193.027	\$45.00	\$30.00
022.193.028	\$45.00	\$30.00
022.193.029	\$45.00	\$30.00
022.193.030	\$45.00	\$30.00
022.193.031	\$45.00	\$30.00
022.193.036	\$45.00	\$30.00
022.193.037	\$45.00	\$30.00
022.201.004	\$45.00	\$30.00
022.201.006	\$45.00	\$30.00
022.201.007	\$45.00	\$30.00
022.201.010	\$45.00	\$30.00
022.201.016	\$45.00	\$30.00
022.201.010	\$45.00	\$30.00
022.201.020	\$45.00	\$30.00
022.201.021	\$45.00	\$30.00
022.201.026	\$45.00	\$30.00
022.201.032	\$45.00	\$30.00
022.201.035	\$45.00	\$30.00
022.201.049	\$45.00	\$30.00
022.201.050	\$45.00	\$30.00
022.201.051	\$45.00	\$30.00
022.201.053	\$45.00	\$30.00
022.201.055	\$45.00	\$30.00
022.201.056	\$45.00	\$30.00
022.201.050	\$45.00	\$30.00
022.201.064	\$45.00	\$30.00
022.201.068	\$45.00	\$30.00
022.201.069	\$45.00	\$30.00
022.201.070	\$45.00	\$30.00
022.201.071	\$45.00	\$30.00

Parcel	Water Available	Wastewater Available
022.201.072	\$45.00	\$30.00
022.201.073	\$45.00	\$30.00
022.201.074	\$45.00	\$30.00
022.201.076	\$45.00	\$30.00
022.202.006	\$45.00	\$30.00
022.202.009	\$45.00	\$30.00
022.202.010	\$45.00	\$30.00
022.202.014	\$45.00	\$30.00
022.202.016	\$45.00	\$30.00
022.202.023	\$45.00	\$30.00
022.202.026	\$45.00	\$30.00
022.202.027	\$45.00	\$30.00
022.212.001	\$45.00	\$30.00
022.212.019	\$45.00	\$30.00
022.212.020	\$45.00	\$30.00
022.212.025	\$45.00	\$30.00
022.212.025	\$45.00	\$30.00
022.212.028	\$45.00	\$30.00
022.212.029	\$45.00	
022.212.032	\$45.00	\$30.00
		\$30.00
022.212.034	\$45.00	\$30.00
022.212.044	\$45.00	\$30.00
022.212.046	\$45.00	\$30.00
022.212.047	\$45.00	\$30.00
022.212.051	\$45.00	\$30.00
022.222.005	\$45.00	\$30.00
022.222.013	\$45.00	\$30.00
022.222.022	\$45.00	\$30.00
022.222.023	\$45.00	\$30.00
022.222.026	\$45.00	\$30.00
022.222.027	\$45.00	\$30.00
022.223.001	\$45.00	\$30.00
022.223.002	\$45.00	\$30.00
022.223.003	\$45.00	\$30.00
022.223.008	\$45.00	\$30.00
022.223.009	\$45.00	\$30.00
022.223.010	\$45.00	\$30.00
022.224.007	\$45.00	\$30.00
022.224.010	\$45.00	\$30.00
022.224.011	\$45.00	\$30.00
022.224.012	\$45.00	\$30.00
022.224.013	\$45.00	\$30.00
022.225.013	\$45.00	\$30.00
022.226.012	\$45.00	\$30.00
022.226.013	\$45.00	\$30.00
022.226.013	\$45.00	\$30.00
022.226.019	\$45.00	\$30.00
022.226.021	\$45.00	\$30.00
022.226.021	\$45.00	\$30.00
022.226.022	\$45.00	\$30.00
	•	
022.227.004	\$45.00	\$30.00
022.227.006	\$45.00	\$30.00
022.227.016	\$45.00	\$30.00
022.227.019	\$45.00	\$30.00
022.227.023	\$45.00	\$30.00
022.227.024	\$45.00	\$30.00
022.227.025	\$45.00	\$30.00

022.227.026 \$45.00 \$30.00 022.231.003 \$45.00 \$30.00 022.231.005 \$45.00 \$30.00 022.231.005 \$45.00 \$30.00 022.231.007 \$45.00 \$30.00 022.231.014 \$45.00 \$30.00 022.231.014 \$45.00 \$30.00 022.231.021 \$45.00 \$30.00 022.231.021 \$45.00 \$30.00 022.231.021 \$45.00 \$30.00 022.231.021 \$45.00 \$30.00 022.231.030 \$45.00 \$30.00 022.231.031 \$45.00 \$30.00 022.231.033 \$45.00 \$30.00 022.231.034 \$45.00 \$30.00 022.231.039 \$45.00 \$30.00 022.231.041 \$45.00 \$30.00 022.231.041 \$45.00 \$30.00 022.231.041 \$45.00 \$30.00 022.232.011 \$45.00 \$30.00 022.232.012 \$45.00 \$30.00 022.232	Parcel	Water Available	Wastewater Available
022.231.003 \$45.00 \$30.00 022.231.005 \$45.00 \$30.00 022.231.007 \$45.00 \$30.00 022.231.014 \$45.00 \$30.00 022.231.014 \$45.00 \$30.00 022.231.021 \$45.00 \$30.00 022.231.021 \$45.00 \$30.00 022.231.022 \$45.00 \$30.00 022.231.029 \$45.00 \$30.00 022.231.030 \$45.00 \$30.00 022.231.031 \$45.00 \$30.00 022.231.033 \$45.00 \$30.00 022.231.034 \$45.00 \$30.00 022.231.039 \$45.00 \$30.00 022.231.040 \$45.00 \$30.00 022.231.041 \$45.00 \$30.00 022.231.042 \$45.00 \$30.00 022.231.042 \$45.00 \$30.00 022.231.042 \$45.00 \$30.00 022.231.042 \$45.00 \$30.00 022.232.011 \$45.00 \$30.00 022.232	022.227.026	\$45.00	\$30.00
022.231.005 \$45.00 \$30.00 022.231.007 \$45.00 \$30.00 022.231.014 \$45.00 \$30.00 022.231.018 \$45.00 \$30.00 022.231.027 \$45.00 \$30.00 022.231.027 \$45.00 \$30.00 022.231.029 \$45.00 \$30.00 022.231.021 \$45.00 \$30.00 022.231.031 \$45.00 \$30.00 022.231.033 \$45.00 \$30.00 022.231.034 \$45.00 \$30.00 022.231.038 \$45.00 \$30.00 022.231.038 \$45.00 \$30.00 022.231.039 \$45.00 \$30.00 022.231.041 \$45.00 \$30.00 022.231.042 \$45.00 \$30.00 022.232.010 \$45.00 \$30.00 022.232.010 \$45.00 \$30.00 022.232.011 \$45.00 \$30.00 022.232.012 \$45.00 \$30.00 022.232.013 \$45.00 \$30.00 022.232	022.227.028	\$45.00	\$30.00
022.231.006 \$45.00 \$30.00 022.231.014 \$45.00 \$30.00 022.231.018 \$45.00 \$30.00 022.231.021 \$45.00 \$30.00 022.231.027 \$45.00 \$30.00 022.231.027 \$45.00 \$30.00 022.231.029 \$45.00 \$30.00 022.231.031 \$45.00 \$30.00 022.231.032 \$45.00 \$30.00 022.231.033 \$45.00 \$30.00 022.231.034 \$45.00 \$30.00 022.231.037 \$45.00 \$30.00 022.231.038 \$45.00 \$30.00 022.231.040 \$45.00 \$30.00 022.231.041 \$45.00 \$30.00 022.231.041 \$45.00 \$30.00 022.232.011 \$45.00 \$30.00 022.232.012 \$45.00 \$30.00 022.232.013 \$45.00 \$30.00 022.232.014 \$45.00 \$30.00 022.232.013 \$45.00 \$30.00 022.232	022.231.003	\$45.00	\$30.00
022231.007 \$45.00 \$30.00 022231.018 \$45.00 \$30.00 022231.021 \$45.00 \$30.00 022231.021 \$45.00 \$30.00 022231.027 \$45.00 \$30.00 022231.029 \$45.00 \$30.00 022231.030 \$45.00 \$30.00 022231.031 \$45.00 \$30.00 022231.034 \$45.00 \$30.00 022231.035 \$45.00 \$30.00 022231.039 \$45.00 \$30.00 022231.039 \$45.00 \$30.00 022231.040 \$45.00 \$30.00 022231.041 \$45.00 \$30.00 022232.007 \$45.00 \$30.00 022232.011 \$45.00 \$30.00 022232.012 \$45.00 \$30.00 022232.013 \$45.00 \$30.00 022232.014 \$45.00 \$30.00 022232.015 \$45.00 \$30.00 022232.014 \$45.00 \$30.00 022232.025	022.231.005	\$45.00	\$30.00
022.231.014 \$45.00 \$30.00 022.231.021 \$45.00 \$30.00 022.231.027 \$45.00 \$30.00 022.231.027 \$45.00 \$30.00 022.231.029 \$45.00 \$30.00 022.231.030 \$45.00 \$30.00 022.231.031 \$45.00 \$30.00 022.231.035 \$45.00 \$30.00 022.231.035 \$45.00 \$30.00 022.231.035 \$45.00 \$30.00 022.231.039 \$45.00 \$30.00 022.231.041 \$45.00 \$30.00 022.231.042 \$45.00 \$30.00 022.231.042 \$45.00 \$30.00 022.231.041 \$45.00 \$30.00 022.232.012 \$45.00 \$30.00 022.232.013 \$45.00 \$30.00 022.232.012 \$45.00 \$30.00 022.232.013 \$45.00 \$30.00 022.232.014 \$45.00 \$30.00 022.232.015 \$45.00 \$30.00 022.232	022.231.006	\$45.00	\$30.00
022.231.018 \$45.00 \$30.00 022.231.021 \$45.00 \$30.00 022.231.029 \$45.00 \$30.00 022.231.030 \$45.00 \$30.00 022.231.031 \$45.00 \$30.00 022.231.031 \$45.00 \$30.00 022.231.031 \$45.00 \$30.00 022.231.035 \$45.00 \$30.00 022.231.037 \$45.00 \$30.00 022.231.039 \$45.00 \$30.00 022.231.040 \$45.00 \$30.00 022.231.041 \$45.00 \$30.00 022.231.042 \$45.00 \$30.00 022.232.011 \$45.00 \$30.00 022.232.012 \$45.00 \$30.00 022.232.011 \$45.00 \$30.00 022.232.012 \$45.00 \$30.00 022.232.013 \$45.00 \$30.00 022.232.014 \$45.00 \$30.00 022.232.015 \$45.00 \$30.00 022.232.029 \$45.00 \$30.00 022.232	022.231.007	\$45.00	\$30.00
022.231.021 \$45.00 \$30.00 022.231.027 \$45.00 \$30.00 022.231.027 \$45.00 \$30.00 022.231.030 \$45.00 \$30.00 022.231.031 \$45.00 \$30.00 022.231.034 \$45.00 \$30.00 022.231.034 \$45.00 \$30.00 022.231.035 \$45.00 \$30.00 022.231.038 \$45.00 \$30.00 022.231.039 \$45.00 \$30.00 022.231.040 \$45.00 \$30.00 022.231.041 \$45.00 \$30.00 022.232.014 \$45.00 \$30.00 022.232.010 \$45.00 \$30.00 022.232.012 \$45.00 \$30.00 022.232.012 \$45.00 \$30.00 022.232.012 \$45.00 \$30.00 022.232.013 \$45.00 \$30.00 022.232.014 \$45.00 \$30.00 022.232.015 \$45.00 \$30.00 022.232.025 \$45.00 \$30.00 022.232	022.231.014	\$45.00	\$30.00
022.231.027 \$45.00 \$30.00 022.231.029 \$45.00 \$30.00 022.231.030 \$45.00 \$30.00 022.231.031 \$45.00 \$30.00 022.231.032 \$45.00 \$30.00 022.231.033 \$45.00 \$30.00 022.231.035 \$45.00 \$30.00 022.231.037 \$45.00 \$30.00 022.231.038 \$45.00 \$30.00 022.231.040 \$45.00 \$30.00 022.231.041 \$45.00 \$30.00 022.231.042 \$45.00 \$30.00 022.231.042 \$45.00 \$30.00 022.232.007 \$45.00 \$30.00 022.232.011 \$45.00 \$30.00 022.232.012 \$45.00 \$30.00 022.232.013 \$45.00 \$30.00 022.232.014 \$45.00 \$30.00 022.232.015 \$45.00 \$30.00 022.232.025 \$45.00 \$30.00 022.232.031 \$45.00 \$30.00 022.232	022.231.018	\$45.00	\$30.00
022.231.029 \$45.00 \$30.00 022.231.030 \$45.00 \$30.00 022.231.031 \$45.00 \$30.00 022.231.033 \$45.00 \$30.00 022.231.034 \$45.00 \$30.00 022.231.035 \$45.00 \$30.00 022.231.038 \$45.00 \$30.00 022.231.039 \$45.00 \$30.00 022.231.040 \$45.00 \$30.00 022.231.041 \$45.00 \$30.00 022.231.042 \$45.00 \$30.00 022.232.017 \$45.00 \$30.00 022.232.010 \$45.00 \$30.00 022.232.012 \$45.00 \$30.00 022.232.013 \$45.00 \$30.00 022.232.014 \$45.00 \$30.00 022.232.015 \$45.00 \$30.00 022.232.025 \$45.00 \$30.00 022.232.031 \$45.00 \$30.00 022.232.044 \$45.00 \$30.00 022.232.034 \$45.00 \$30.00 022.232	022.231.021	\$45.00	\$30.00
022.231.030 \$45.00 \$30.00 022.231.031 \$45.00 \$30.00 022.231.034 \$45.00 \$30.00 022.231.035 \$45.00 \$30.00 022.231.037 \$45.00 \$30.00 022.231.038 \$45.00 \$30.00 022.231.039 \$45.00 \$30.00 022.231.040 \$45.00 \$30.00 022.231.041 \$45.00 \$30.00 022.231.042 \$45.00 \$30.00 022.232.01 \$45.00 \$30.00 022.232.01 \$45.00 \$30.00 022.232.01 \$45.00 \$30.00 022.232.01 \$45.00 \$30.00 022.232.013 \$45.00 \$30.00 022.232.013 \$45.00 \$30.00 022.232.013 \$45.00 \$30.00 022.232.013 \$45.00 \$30.00 022.232.013 \$45.00 \$30.00 022.232.014 \$45.00 \$30.00 022.232.025 \$45.00 \$30.00 022.232.034	022.231.027	\$45.00	\$30.00
022.231.030 \$45.00 \$30.00 022.231.031 \$45.00 \$30.00 022.231.034 \$45.00 \$30.00 022.231.035 \$45.00 \$30.00 022.231.037 \$45.00 \$30.00 022.231.038 \$45.00 \$30.00 022.231.039 \$45.00 \$30.00 022.231.040 \$45.00 \$30.00 022.231.041 \$45.00 \$30.00 022.231.042 \$45.00 \$30.00 022.232.01 \$45.00 \$30.00 022.232.01 \$45.00 \$30.00 022.232.01 \$45.00 \$30.00 022.232.01 \$45.00 \$30.00 022.232.013 \$45.00 \$30.00 022.232.013 \$45.00 \$30.00 022.232.013 \$45.00 \$30.00 022.232.013 \$45.00 \$30.00 022.232.013 \$45.00 \$30.00 022.232.014 \$45.00 \$30.00 022.232.025 \$45.00 \$30.00 022.232.034	022.231.029	\$45.00	\$30.00
022.231.031 \$45.00 \$30.00 022.231.034 \$45.00 \$30.00 022.231.035 \$45.00 \$30.00 022.231.037 \$45.00 \$30.00 022.231.038 \$45.00 \$30.00 022.231.038 \$45.00 \$30.00 022.231.040 \$45.00 \$30.00 022.231.041 \$45.00 \$30.00 022.231.042 \$45.00 \$30.00 022.232.001 \$45.00 \$30.00 022.232.010 \$45.00 \$30.00 022.232.011 \$45.00 \$30.00 022.232.012 \$45.00 \$30.00 022.232.013 \$45.00 \$30.00 022.232.014 \$45.00 \$30.00 022.232.025 \$45.00 \$30.00 022.232.031 \$45.00 \$30.00 022.232.031 \$45.00 \$30.00 022.232.034 \$45.00 \$30.00 022.232.034 \$45.00 \$30.00 022.232.034 \$45.00 \$30.00 022.232	022.231.030		
022.231.034 \$45.00 \$30.00 022.231.035 \$45.00 \$30.00 022.231.037 \$45.00 \$30.00 022.231.038 \$45.00 \$30.00 022.231.039 \$45.00 \$30.00 022.231.040 \$45.00 \$30.00 022.231.041 \$45.00 \$30.00 022.231.042 \$45.00 \$30.00 022.232.001 \$45.00 \$30.00 022.232.011 \$45.00 \$30.00 022.232.012 \$45.00 \$30.00 022.232.013 \$45.00 \$30.00 022.232.014 \$45.00 \$30.00 022.232.015 \$45.00 \$30.00 022.232.016 \$45.00 \$30.00 022.232.017 \$45.00 \$30.00 022.232.018 \$45.00 \$30.00 022.232.019 \$45.00 \$30.00 022.232.029 \$45.00 \$30.00 022.232.036 \$45.00 \$30.00 022.232.036 \$45.00 \$30.00 022.232	022.231.031		
022.231.035 \$45.00 \$30.00 022.231.037 \$45.00 \$30.00 022.231.038 \$45.00 \$30.00 022.231.039 \$45.00 \$30.00 022.231.040 \$45.00 \$30.00 022.231.041 \$45.00 \$30.00 022.231.042 \$45.00 \$30.00 022.232.011 \$45.00 \$30.00 022.232.010 \$45.00 \$30.00 022.232.011 \$45.00 \$30.00 022.232.012 \$45.00 \$30.00 022.232.013 \$45.00 \$30.00 022.232.014 \$45.00 \$30.00 022.232.015 \$45.00 \$30.00 022.232.029 \$45.00 \$30.00 022.232.031 \$45.00 \$30.00 022.232.031 \$45.00 \$30.00 022.232.031 \$45.00 \$30.00 022.232.031 \$45.00 \$30.00 022.232.031 \$45.00 \$30.00 022.232.031 \$45.00 \$30.00 022.232	022.231.034		
022.231.037 \$45.00 \$30.00 022.231.038 \$45.00 \$30.00 022.231.039 \$45.00 \$30.00 022.231.040 \$45.00 \$30.00 022.231.041 \$45.00 \$30.00 022.231.042 \$45.00 \$30.00 022.231.042 \$45.00 \$30.00 022.232.011 \$45.00 \$30.00 022.232.012 \$45.00 \$30.00 022.232.012 \$45.00 \$30.00 022.232.012 \$45.00 \$30.00 022.232.013 \$45.00 \$30.00 022.232.014 \$45.00 \$30.00 022.232.015 \$45.00 \$30.00 022.232.025 \$45.00 \$30.00 022.232.031 \$45.00 \$30.00 022.232.032 \$45.00 \$30.00 022.232.034 \$45.00 \$30.00 022.232.042 \$45.00 \$30.00 022.232.042 \$45.00 \$30.00 022.232.042 \$45.00 \$30.00 022.232			
022.231.038 \$45.00 \$30.00 022.231.040 \$45.00 \$30.00 022.231.041 \$45.00 \$30.00 022.231.041 \$45.00 \$30.00 022.231.042 \$45.00 \$30.00 022.232.001 \$45.00 \$30.00 022.232.010 \$45.00 \$30.00 022.232.010 \$45.00 \$30.00 022.232.010 \$45.00 \$30.00 022.232.011 \$45.00 \$30.00 022.232.012 \$45.00 \$30.00 022.232.013 \$45.00 \$30.00 022.232.014 \$45.00 \$30.00 022.232.025 \$45.00 \$30.00 022.232.031 \$45.00 \$30.00 022.232.032 \$45.00 \$30.00 022.232.034 \$45.00 \$30.00 022.232.035 \$45.00 \$30.00 022.232.042 \$45.00 \$30.00 022.232.036 \$45.00 \$30.00 022.232.042 \$45.00 \$30.00 022.23.			
022.231.039 \$45.00 \$30.00 022.231.040 \$45.00 \$30.00 022.231.041 \$45.00 \$30.00 022.232.001 \$45.00 \$30.00 022.232.001 \$45.00 \$30.00 022.232.001 \$45.00 \$30.00 022.232.010 \$45.00 \$30.00 022.32.011 \$45.00 \$30.00 022.32.012 \$45.00 \$30.00 022.32.013 \$45.00 \$30.00 022.32.014 \$45.00 \$30.00 022.32.015 \$45.00 \$30.00 022.32.029 \$45.00 \$30.00 022.32.029 \$45.00 \$30.00 022.32.029 \$45.00 \$30.00 022.232.031 \$45.00 \$30.00 022.232.032 \$45.00 \$30.00 022.232.034 \$45.00 \$30.00 022.232.040 \$45.00 \$30.00 022.232.041 \$45.00 \$30.00 022.232.042 \$45.00 \$30.00 022.232.043 <td></td> <td></td> <td></td>			
022.231.040 \$45.00 \$30.00 022.231.041 \$45.00 \$30.00 022.231.042 \$45.00 \$30.00 022.232.001 \$45.00 \$30.00 022.232.010 \$45.00 \$30.00 022.232.011 \$45.00 \$30.00 022.232.012 \$45.00 \$30.00 022.232.013 \$45.00 \$30.00 022.232.012 \$45.00 \$30.00 022.232.013 \$45.00 \$30.00 022.232.014 \$45.00 \$30.00 022.232.015 \$45.00 \$30.00 022.232.025 \$45.00 \$30.00 022.232.025 \$45.00 \$30.00 022.232.031 \$45.00 \$30.00 022.232.032 \$45.00 \$30.00 022.232.034 \$45.00 \$30.00 022.232.037 \$45.00 \$30.00 022.232.042 \$45.00 \$30.00 022.232.043 \$45.00 \$30.00 022.232.044 \$45.00 \$30.00 022.230			
022.231.041 \$45.00 \$30.00 022.231.042 \$45.00 \$30.00 022.232.001 \$45.00 \$30.00 022.232.007 \$45.00 \$30.00 022.232.010 \$45.00 \$30.00 022.232.011 \$45.00 \$30.00 022.232.012 \$45.00 \$30.00 022.232.013 \$45.00 \$30.00 022.232.014 \$45.00 \$30.00 022.232.015 \$45.00 \$30.00 022.232.029 \$45.00 \$30.00 022.232.029 \$45.00 \$30.00 022.232.029 \$45.00 \$30.00 022.232.031 \$45.00 \$30.00 022.232.032 \$45.00 \$30.00 022.232.031 \$45.00 \$30.00 022.232.032 \$45.00 \$30.00 022.232.037 \$45.00 \$30.00 022.232.042 \$45.00 \$30.00 022.232.043 \$45.00 \$30.00 022.232.044 \$45.00 \$30.00 022.233			
022.231.042 \$45.00 \$30.00 022.232.001 \$45.00 \$30.00 022.232.010 \$45.00 \$30.00 022.232.010 \$45.00 \$30.00 022.232.011 \$45.00 \$30.00 022.232.012 \$45.00 \$30.00 022.232.013 \$45.00 \$30.00 022.232.014 \$45.00 \$30.00 022.232.015 \$45.00 \$30.00 022.232.015 \$45.00 \$30.00 022.232.025 \$45.00 \$30.00 022.232.034 \$45.00 \$30.00 022.232.034 \$45.00 \$30.00 022.232.034 \$45.00 \$30.00 022.232.042 \$45.00 \$30.00 022.232.042 \$45.00 \$30.00 022.232.042 \$45.00 \$30.00 022.232.043 \$45.00 \$30.00 022.232.044 \$45.00 \$30.00 022.232.044 \$45.00 \$30.00 022.233.002 \$45.00 \$30.00 022.233			
022.232.001 \$45.00 \$30.00 022.232.010 \$45.00 \$30.00 022.232.011 \$45.00 \$30.00 022.232.012 \$45.00 \$30.00 022.232.013 \$45.00 \$30.00 022.232.014 \$45.00 \$30.00 022.232.015 \$45.00 \$30.00 022.232.015 \$45.00 \$30.00 022.232.029 \$45.00 \$30.00 022.232.029 \$45.00 \$30.00 022.232.031 \$45.00 \$30.00 022.232.032 \$45.00 \$30.00 022.232.037 \$45.00 \$30.00 022.232.040 \$45.00 \$30.00 022.232.041 \$45.00 \$30.00 022.232.042 \$45.00 \$30.00 022.232.043 \$45.00 \$30.00 022.232.044 \$45.00 \$30.00 022.233.001 \$45.00 \$30.00 022.233.002 \$45.00 \$30.00 022.233.014 \$45.00 \$30.00 022.233			
022.232.007 \$45.00 \$30.00 022.232.010 \$45.00 \$30.00 022.232.011 \$45.00 \$30.00 022.232.012 \$45.00 \$30.00 022.232.013 \$45.00 \$30.00 022.232.014 \$45.00 \$30.00 022.232.015 \$45.00 \$30.00 022.232.029 \$45.00 \$30.00 022.232.029 \$45.00 \$30.00 022.232.031 \$45.00 \$30.00 022.232.032 \$45.00 \$30.00 022.232.031 \$45.00 \$30.00 022.232.034 \$45.00 \$30.00 022.232.040 \$45.00 \$30.00 022.232.040 \$45.00 \$30.00 022.232.041 \$45.00 \$30.00 022.232.042 \$45.00 \$30.00 022.232.043 \$45.00 \$30.00 022.232.044 \$45.00 \$30.00 022.233.001 \$45.00 \$30.00 022.233.002 \$45.00 \$30.00 022.233			
022.232.010 \$45.00 \$30.00 022.232.011 \$45.00 \$30.00 022.232.012 \$45.00 \$30.00 022.232.013 \$45.00 \$30.00 022.232.014 \$45.00 \$30.00 022.232.014 \$45.00 \$30.00 022.232.015 \$45.00 \$30.00 022.232.025 \$45.00 \$30.00 022.232.031 \$45.00 \$30.00 022.232.034 \$45.00 \$30.00 022.232.034 \$45.00 \$30.00 022.232.036 \$45.00 \$30.00 022.232.037 \$45.00 \$30.00 022.232.043 \$45.00 \$30.00 022.232.044 \$45.00 \$30.00 022.232.044 \$45.00 \$30.00 022.232.044 \$45.00 \$30.00 022.233.001 \$45.00 \$30.00 022.233.002 \$45.00 \$30.00 022.233.013 \$45.00 \$30.00 022.233.025 \$45.00 \$30.00 022.233			
022.232.011 \$45.00 \$30.00 022.232.012 \$45.00 \$30.00 022.232.013 \$45.00 \$30.00 022.232.014 \$45.00 \$30.00 022.232.015 \$45.00 \$30.00 022.232.015 \$45.00 \$30.00 022.232.025 \$45.00 \$30.00 022.232.029 \$45.00 \$30.00 022.232.031 \$45.00 \$30.00 022.232.036 \$45.00 \$30.00 022.232.037 \$45.00 \$30.00 022.232.040 \$45.00 \$30.00 022.232.040 \$45.00 \$30.00 022.232.042 \$45.00 \$30.00 022.232.043 \$45.00 \$30.00 022.232.044 \$45.00 \$30.00 022.233.001 \$45.00 \$30.00 022.233.002 \$45.00 \$30.00 022.233.001 \$45.00 \$30.00 022.233.002 \$45.00 \$30.00 022.233.013 \$45.00 \$30.00 022.233			
022.232.012 \$45.00 \$30.00 022.232.013 \$45.00 \$30.00 022.232.014 \$45.00 \$30.00 022.232.015 \$45.00 \$30.00 022.232.025 \$45.00 \$30.00 022.232.029 \$45.00 \$30.00 022.232.029 \$45.00 \$30.00 022.232.031 \$45.00 \$30.00 022.232.034 \$45.00 \$30.00 022.232.037 \$45.00 \$30.00 022.232.042 \$45.00 \$30.00 022.232.042 \$45.00 \$30.00 022.232.042 \$45.00 \$30.00 022.232.042 \$45.00 \$30.00 022.232.042 \$45.00 \$30.00 022.232.044 \$45.00 \$30.00 022.233.01 \$45.00 \$30.00 022.233.02 \$45.00 \$30.00 022.233.01 \$45.00 \$30.00 022.233.02 \$45.00 \$30.00 022.233.02 \$45.00 \$30.00 022.233.025<			
022.232.013 \$45.00 \$30.00 022.232.014 \$45.00 \$30.00 022.232.015 \$45.00 \$30.00 022.232.025 \$45.00 \$30.00 022.232.029 \$45.00 \$30.00 022.232.031 \$45.00 \$30.00 022.232.034 \$45.00 \$30.00 022.232.034 \$45.00 \$30.00 022.232.036 \$45.00 \$30.00 022.232.037 \$45.00 \$30.00 022.232.040 \$45.00 \$30.00 022.232.042 \$45.00 \$30.00 022.232.044 \$45.00 \$30.00 022.232.044 \$45.00 \$30.00 022.232.046 \$45.00 \$30.00 022.233.001 \$45.00 \$30.00 022.233.002 \$45.00 \$30.00 022.233.002 \$45.00 \$30.00 022.233.013 \$45.00 \$30.00 022.233.025 \$45.00 \$30.00 022.233.026 \$45.00 \$30.00 022.233			
022.232.014 \$45.00 \$30.00 022.232.015 \$45.00 \$30.00 022.232.025 \$45.00 \$30.00 022.232.029 \$45.00 \$30.00 022.232.031 \$45.00 \$30.00 022.232.034 \$45.00 \$30.00 022.232.036 \$45.00 \$30.00 022.232.036 \$45.00 \$30.00 022.232.040 \$45.00 \$30.00 022.232.040 \$45.00 \$30.00 022.232.041 \$45.00 \$30.00 022.232.042 \$45.00 \$30.00 022.232.044 \$45.00 \$30.00 022.232.044 \$45.00 \$30.00 022.233.001 \$45.00 \$30.00 022.233.013 \$45.00 \$30.00 022.233.025 \$45.00 \$30.00 022.233.026 \$45.00 \$30.00 022.233.025 \$45.00 \$30.00 022.233.026 \$45.00 \$30.00 022.233.032 \$45.00 \$30.00 022.233			
022.232.015 \$45.00 \$30.00 022.232.025 \$45.00 \$30.00 022.232.029 \$45.00 \$30.00 022.232.031 \$45.00 \$30.00 022.232.034 \$45.00 \$30.00 022.232.036 \$45.00 \$30.00 022.232.036 \$45.00 \$30.00 022.232.040 \$45.00 \$30.00 022.232.042 \$45.00 \$30.00 022.232.042 \$45.00 \$30.00 022.232.043 \$45.00 \$30.00 022.232.044 \$45.00 \$30.00 022.232.044 \$45.00 \$30.00 022.233.001 \$45.00 \$30.00 022.233.011 \$45.00 \$30.00 022.233.012 \$45.00 \$30.00 022.233.013 \$45.00 \$30.00 022.233.014 \$45.00 \$30.00 022.233.025 \$45.00 \$30.00 022.233.032 \$45.00 \$30.00 022.233.033 \$45.00 \$30.00 022.233			
022.232.025 \$45.00 \$30.00 022.232.029 \$45.00 \$30.00 022.232.031 \$45.00 \$30.00 022.232.034 \$45.00 \$30.00 022.232.036 \$45.00 \$30.00 022.232.037 \$45.00 \$30.00 022.232.040 \$45.00 \$30.00 022.232.042 \$45.00 \$30.00 022.232.042 \$45.00 \$30.00 022.232.043 \$45.00 \$30.00 022.232.044 \$45.00 \$30.00 022.232.044 \$45.00 \$30.00 022.233.01 \$45.00 \$30.00 022.233.01 \$45.00 \$30.00 022.233.01 \$45.00 \$30.00 022.233.01 \$45.00 \$30.00 022.233.025 \$45.00 \$30.00 022.233.014 \$45.00 \$30.00 022.233.025 \$45.00 \$30.00 022.233.032 \$45.00 \$30.00 022.233.033 \$45.00 \$30.00 022.233.033			
022.232.029 \$45.00 \$30.00 022.232.031 \$45.00 \$30.00 022.232.034 \$45.00 \$30.00 022.232.036 \$45.00 \$30.00 022.232.037 \$45.00 \$30.00 022.232.040 \$45.00 \$30.00 022.232.042 \$45.00 \$30.00 022.232.043 \$45.00 \$30.00 022.232.044 \$45.00 \$30.00 022.232.046 \$45.00 \$30.00 022.233.001 \$45.00 \$30.00 022.233.002 \$45.00 \$30.00 022.233.001 \$45.00 \$30.00 022.233.002 \$45.00 \$30.00 022.233.003 \$45.00 \$30.00 022.233.013 \$45.00 \$30.00 022.233.025 \$45.00 \$30.00 022.233.026 \$45.00 \$30.00 022.233.032 \$45.00 \$30.00 022.233.033 \$45.00 \$30.00 022.233.034 \$45.00 \$30.00 022.233			
022.232.031 \$45.00 \$30.00 022.232.034 \$45.00 \$30.00 022.232.036 \$45.00 \$30.00 022.232.037 \$45.00 \$30.00 022.232.040 \$45.00 \$30.00 022.232.042 \$45.00 \$30.00 022.232.043 \$45.00 \$30.00 022.232.044 \$45.00 \$30.00 022.232.044 \$45.00 \$30.00 022.233.01 \$45.00 \$30.00 022.233.02 \$45.00 \$30.00 022.233.01 \$45.00 \$30.00 022.233.02 \$45.00 \$30.00 022.233.01 \$45.00 \$30.00 022.233.02 \$45.00 \$30.00 022.233.02 \$45.00 \$30.00 022.233.03 \$45.00 \$30.00 022.233.025 \$45.00 \$30.00 022.233.032 \$45.00 \$30.00 022.233.033 \$45.00 \$30.00 022.233.034 \$45.00 \$30.00 022.233.041 <td></td> <td></td> <td></td>			
022.232.034 \$45.00 \$30.00 022.232.036 \$45.00 \$30.00 022.232.037 \$45.00 \$30.00 022.232.040 \$45.00 \$30.00 022.232.042 \$45.00 \$30.00 022.232.042 \$45.00 \$30.00 022.232.043 \$45.00 \$30.00 022.232.044 \$45.00 \$30.00 022.232.046 \$45.00 \$30.00 022.233.001 \$45.00 \$30.00 022.233.002 \$45.00 \$30.00 022.233.003 \$45.00 \$30.00 022.233.013 \$45.00 \$30.00 022.233.025 \$45.00 \$30.00 022.233.026 \$45.00 \$30.00 022.233.026 \$45.00 \$30.00 022.233.032 \$45.00 \$30.00 022.233.032 \$45.00 \$30.00 022.233.033 \$45.00 \$30.00 022.233.034 \$45.00 \$30.00 022.233.041 \$45.00 \$30.00 022.23.			
022.232.036\$45.00\$30.00022.232.037\$45.00\$30.00022.232.040\$45.00\$30.00022.232.042\$45.00\$30.00022.232.043\$45.00\$30.00022.232.044\$45.00\$30.00022.232.046\$45.00\$30.00022.233.001\$45.00\$30.00022.233.002\$45.00\$30.00022.233.009\$45.00\$30.00022.233.013\$45.00\$30.00022.233.025\$45.00\$30.00022.233.026\$45.00\$30.00022.233.032\$45.00\$30.00022.233.033\$45.00\$30.00022.233.034\$45.00\$30.00022.233.041\$45.00\$30.00022.233.042\$45.00\$30.00022.233.041\$45.00\$30.00022.233.042\$45.00\$30.00022.233.041\$45.00\$30.00022.233.042\$45.00\$30.00022.233.041\$45.00\$30.00022.233.042\$45.00\$30.00022.233.042\$45.00\$30.00022.241.008\$45.00\$30.00022.241.009\$45.00\$30.00022.241.009\$45.00\$30.00022.241.009\$45.00\$30.00022.241.009\$45.00\$30.00022.241.009\$45.00\$30.00022.241.009\$45.00\$30.00022.241.009\$45.00\$30.00022.241.009\$45.00\$30.00			
022.232.037 \$45.00 \$30.00 022.232.040 \$45.00 \$30.00 022.232.042 \$45.00 \$30.00 022.232.043 \$45.00 \$30.00 022.232.044 \$45.00 \$30.00 022.232.044 \$45.00 \$30.00 022.232.046 \$45.00 \$30.00 022.233.001 \$45.00 \$30.00 022.233.002 \$45.00 \$30.00 022.233.002 \$45.00 \$30.00 022.233.013 \$45.00 \$30.00 022.233.025 \$45.00 \$30.00 022.233.026 \$45.00 \$30.00 022.233.029 \$45.00 \$30.00 022.233.032 \$45.00 \$30.00 022.233.032 \$45.00 \$30.00 022.233.033 \$45.00 \$30.00 022.233.034 \$45.00 \$30.00 022.233.041 \$45.00 \$30.00 022.233.042 \$45.00 \$30.00 022.233.042 \$45.00 \$30.00 022.233			
022.232.040\$45.00\$30.00022.232.042\$45.00\$30.00022.232.043\$45.00\$30.00022.232.044\$45.00\$30.00022.232.046\$45.00\$30.00022.233.001\$45.00\$30.00022.233.002\$45.00\$30.00022.233.009\$45.00\$30.00022.233.013\$45.00\$30.00022.233.025\$45.00\$30.00022.233.026\$45.00\$30.00022.233.033\$45.00\$30.00022.233.034\$45.00\$30.00022.233.041\$45.00\$30.00022.233.042\$45.00\$30.00022.233.042\$45.00\$30.00022.233.041\$45.00\$30.00022.233.042\$45.00\$30.00022.233.041\$45.00\$30.00022.233.041\$45.00\$30.00022.233.042\$45.00\$30.00022.233.041\$45.00\$30.00022.233.041\$45.00\$30.00022.233.041\$45.00\$30.00022.233.042\$45.00\$30.00022.241.008\$45.00\$30.00022.241.009\$45.00\$30.00022.241.009\$45.00\$30.00022.241.009\$45.00\$30.00022.241.009\$45.00\$30.00022.241.009\$45.00\$30.00022.241.009\$45.00\$30.00			
022.232.042\$45.00\$30.00022.232.043\$45.00\$30.00022.232.044\$45.00\$30.00022.232.046\$45.00\$30.00022.233.001\$45.00\$30.00022.233.002\$45.00\$30.00022.233.009\$45.00\$30.00022.233.013\$45.00\$30.00022.233.014\$45.00\$30.00022.233.025\$45.00\$30.00022.233.026\$45.00\$30.00022.233.032\$45.00\$30.00022.233.033\$45.00\$30.00022.233.034\$45.00\$30.00022.233.034\$45.00\$30.00022.233.041\$45.00\$30.00022.233.042\$45.00\$30.00022.233.042\$45.00\$30.00022.233.041\$45.00\$30.00022.233.042\$45.00\$30.00022.233.042\$45.00\$30.00022.233.042\$45.00\$30.00022.233.042\$45.00\$30.00022.233.042\$45.00\$30.00022.241.008\$45.00\$30.00022.241.009\$45.00\$30.00022.241.009\$45.00\$30.00022.241.009\$45.00\$30.00022.241.009\$45.00\$30.00022.241.009\$45.00\$30.00022.241.009\$45.00\$30.00022.241.009\$45.00\$30.00022.241.009\$45.00\$30.00022.241.009\$45.00\$30.00			
022.232.043\$45.00\$30.00022.232.044\$45.00\$30.00022.232.046\$45.00\$30.00022.233.001\$45.00\$30.00022.233.002\$45.00\$30.00022.233.003\$45.00\$30.00022.233.013\$45.00\$30.00022.233.014\$45.00\$30.00022.233.025\$45.00\$30.00022.233.026\$45.00\$30.00022.233.032\$45.00\$30.00022.233.033\$45.00\$30.00022.233.034\$45.00\$30.00022.233.038\$45.00\$30.00022.233.041\$45.00\$30.00022.233.042\$45.00\$30.00022.233.044\$45.00\$30.00022.233.041\$45.00\$30.00022.233.042\$45.00\$30.00022.233.042\$45.00\$30.00022.233.042\$45.00\$30.00022.233.042\$45.00\$30.00022.233.042\$45.00\$30.00022.233.042\$45.00\$30.00022.241.008\$45.00\$30.00022.241.009\$45.00\$30.00022.241.009\$45.00\$30.00022.241.009\$45.00\$30.00022.241.009\$45.00\$30.00022.241.009\$45.00\$30.00022.241.009\$45.00\$30.00022.241.009\$45.00\$30.00022.241.009\$45.00\$30.00022.241.009\$45.00\$30.00			
022.232.044\$45.00\$30.00022.232.046\$45.00\$30.00022.233.001\$45.00\$30.00022.233.002\$45.00\$30.00022.233.013\$45.00\$30.00022.233.014\$45.00\$30.00022.233.025\$45.00\$30.00022.233.026\$45.00\$30.00022.233.029\$45.00\$30.00022.233.032\$45.00\$30.00022.233.033\$45.00\$30.00022.233.034\$45.00\$30.00022.233.041\$45.00\$30.00022.233.042\$45.00\$30.00022.233.042\$45.00\$30.00022.233.042\$45.00\$30.00022.233.042\$45.00\$30.00022.233.042\$45.00\$30.00022.241.008\$45.00\$30.00022.241.009\$45.00\$30.00		· · · · · · · · · · · · · · · · · · ·	
022.232.046\$45.00\$30.00022.233.001\$45.00\$30.00022.233.002\$45.00\$30.00022.233.009\$45.00\$30.00022.233.013\$45.00\$30.00022.233.014\$45.00\$30.00022.233.025\$45.00\$30.00022.233.026\$45.00\$30.00022.233.029\$45.00\$30.00022.233.032\$45.00\$30.00022.233.033\$45.00\$30.00022.233.034\$45.00\$30.00022.233.041\$45.00\$30.00022.233.042\$45.00\$30.00022.233.042\$45.00\$30.00022.233.042\$45.00\$30.00022.233.042\$45.00\$30.00022.233.042\$45.00\$30.00022.233.042\$45.00\$30.00022.241.008\$45.00\$30.00022.241.009\$45.00\$30.00			
022.233.001\$45.00\$30.00022.233.002\$45.00\$30.00022.233.009\$45.00\$30.00022.233.013\$45.00\$30.00022.233.014\$45.00\$30.00022.233.025\$45.00\$30.00022.233.026\$45.00\$30.00022.233.029\$45.00\$30.00022.233.032\$45.00\$30.00022.233.033\$45.00\$30.00022.233.034\$45.00\$30.00022.233.041\$45.00\$30.00022.233.042\$45.00\$30.00022.233.042\$45.00\$30.00022.233.042\$45.00\$30.00022.233.042\$45.00\$30.00022.233.042\$45.00\$30.00022.233.042\$45.00\$30.00022.241.008\$45.00\$30.00022.241.009\$45.00\$30.00			
022.233.002\$45.00\$30.00022.233.009\$45.00\$30.00022.233.013\$45.00\$30.00022.233.014\$45.00\$30.00022.233.025\$45.00\$30.00022.233.026\$45.00\$30.00022.233.029\$45.00\$30.00022.233.032\$45.00\$30.00022.233.033\$45.00\$30.00022.233.034\$45.00\$30.00022.233.041\$45.00\$30.00022.233.042\$45.00\$30.00022.233.042\$45.00\$30.00022.233.042\$45.00\$30.00022.233.042\$45.00\$30.00022.233.042\$45.00\$30.00022.233.042\$45.00\$30.00022.233.042\$45.00\$30.00022.241.008\$45.00\$30.00022.241.009\$45.00\$30.00			
022.233.009\$45.00\$30.00022.233.013\$45.00\$30.00022.233.014\$45.00\$30.00022.233.025\$45.00\$30.00022.233.026\$45.00\$30.00022.233.029\$45.00\$30.00022.233.032\$45.00\$30.00022.233.033\$45.00\$30.00022.233.034\$45.00\$30.00022.233.041\$45.00\$30.00022.233.042\$45.00\$30.00022.233.042\$45.00\$30.00022.233.042\$45.00\$30.00022.241.008\$45.00\$30.00022.241.009\$45.00\$30.00			
022.233.013\$45.00\$30.00022.233.014\$45.00\$30.00022.233.025\$45.00\$30.00022.233.026\$45.00\$30.00022.233.029\$45.00\$30.00022.233.032\$45.00\$30.00022.233.033\$45.00\$30.00022.233.034\$45.00\$30.00022.233.041\$45.00\$30.00022.233.042\$45.00\$30.00022.233.042\$45.00\$30.00022.241.008\$45.00\$30.00022.241.009\$45.00\$30.00			
022.233.014\$45.00\$30.00022.233.025\$45.00\$30.00022.233.026\$45.00\$30.00022.233.029\$45.00\$30.00022.233.032\$45.00\$30.00022.233.033\$45.00\$30.00022.233.034\$45.00\$30.00022.233.041\$45.00\$30.00022.233.042\$45.00\$30.00022.233.042\$45.00\$30.00022.233.042\$45.00\$30.00022.241.008\$45.00\$30.00022.241.009\$45.00\$30.00			
022.233.025 \$45.00 \$30.00 022.233.026 \$45.00 \$30.00 022.233.029 \$45.00 \$30.00 022.233.032 \$45.00 \$30.00 022.233.033 \$45.00 \$30.00 022.233.034 \$45.00 \$30.00 022.233.038 \$45.00 \$30.00 022.233.041 \$45.00 \$30.00 022.233.042 \$45.00 \$30.00 022.233.042 \$45.00 \$30.00 022.233.042 \$45.00 \$30.00 022.233.042 \$45.00 \$30.00 022.241.008 \$45.00 \$30.00			
022.233.026\$45.00\$30.00022.233.029\$45.00\$30.00022.233.032\$45.00\$30.00022.233.033\$45.00\$30.00022.233.034\$45.00\$30.00022.233.038\$45.00\$30.00022.233.041\$45.00\$30.00022.233.042\$45.00\$30.00022.233.042\$45.00\$30.00022.233.042\$45.00\$30.00022.241.008\$45.00\$30.00022.241.009\$45.00\$30.00			
022.233.029\$45.00\$30.00022.233.032\$45.00\$30.00022.233.033\$45.00\$30.00022.233.034\$45.00\$30.00022.233.038\$45.00\$30.00022.233.041\$45.00\$30.00022.233.042\$45.00\$30.00022.233.042\$45.00\$30.00022.233.042\$45.00\$30.00022.241.008\$45.00\$30.00022.241.009\$45.00\$30.00			
022.233.032\$45.00\$30.00022.233.033\$45.00\$30.00022.233.034\$45.00\$30.00022.233.038\$45.00\$30.00022.233.041\$45.00\$30.00022.233.042\$45.00\$30.00022.241.008\$45.00\$30.00022.241.009\$45.00\$30.00			
022.233.033\$45.00\$30.00022.233.034\$45.00\$30.00022.233.038\$45.00\$30.00022.233.041\$45.00\$30.00022.233.042\$45.00\$30.00022.241.008\$45.00\$30.00022.241.009\$45.00\$30.00			
022.233.034\$45.00\$30.00022.233.038\$45.00\$30.00022.233.041\$45.00\$30.00022.233.042\$45.00\$30.00022.241.008\$45.00\$30.00022.241.009\$45.00\$30.00			
022.233.038\$45.00\$30.00022.233.041\$45.00\$30.00022.233.042\$45.00\$30.00022.241.008\$45.00\$30.00022.241.009\$45.00\$30.00			
022.233.041 \$45.00 \$30.00 022.233.042 \$45.00 \$30.00 022.241.008 \$45.00 \$30.00 022.241.009 \$45.00 \$30.00			
022.233.042 \$45.00 \$30.00 022.241.008 \$45.00 \$30.00 022.241.009 \$45.00 \$30.00			
022.241.008\$45.00\$30.00022.241.009\$45.00\$30.00			
022.241.009 \$45.00 \$30.00			
022.241.010 \$45.00 \$30.00	022.241.010	\$45.00	\$30.00

Parcel	Water Available	Wastewater Available
022.241.016	\$45.00	\$30.00
022.241.019	\$45.00	\$30.00
022.241.020	\$45.00	\$30.00
022.241.024	\$45.00	\$30.00
022.241.028	\$45.00	\$30.00
022.241.029	\$45.00	\$30.00
022.241.033	\$45.00	\$30.00
022.241.037	\$45.00	\$30.00
022.241.040	\$45.00	\$30.00
022.241.041	\$45.00	\$30.00
022.241.043	\$45.00	\$30.00
022.242.001	\$45.00	\$30.00
022.242.002	\$45.00	\$30.00
022.242.008	\$45.00	\$30.00
022.242.024	\$45.00	\$30.00
022.242.024	\$45.00	\$30.00
022.242.028	\$45.00	\$30.00
022.242.029	\$45.00	\$30.00
022.242.030	\$45.00	
022.242.033	\$45.00	\$30.00
		\$30.00
022.242.036	\$45.00	\$30.00
022.242.037	\$45.00	\$30.00
022.243.001	\$45.00	\$30.00
022.243.004	\$45.00	\$30.00
022.243.010	\$45.00	\$30.00
022.243.011	\$45.00	\$30.00
022.243.015	\$45.00	\$30.00
022.243.016	\$45.00	\$30.00
022.243.017	\$45.00	\$30.00
022.243.018	\$45.00	\$30.00
022.243.023	\$45.00	\$30.00
022.243.024	\$45.00	\$30.00
022.243.025	\$45.00	\$30.00
022.243.026	\$45.00	\$30.00
022.243.027	\$45.00	\$30.00
022.243.028	\$45.00	\$30.00
022.251.018	\$45.00	\$30.00
022.251.019	\$45.00	\$30.00
022.251.020	\$45.00	\$30.00
022.261.008	\$45.00	\$30.00
022.261.021	\$45.00	\$30.00
022.261.033	\$45.00	\$30.00
022.261.035	\$45.00	\$30.00
022.261.036	\$45.00	\$30.00
022.261.052	\$45.00	\$30.00
022.261.053	\$45.00	\$30.00
022.261.064	\$45.00	\$30.00
022.261.065	\$45.00	\$30.00
022.261.065	\$45.00	\$30.00
022.261.069	\$45.00	\$30.00
022.271.002	\$45.00	\$30.00
022.271.002	\$45.00	\$30.00
022.271.007	\$45.00	\$30.00
022.271.025	\$45.00	\$30.00
022.271.026	\$45.00	\$30.00
022.271.033	\$45.00	\$30.00
022.271.038	\$45.00	\$30.00

Parcel	Water Available	Wastewater Available
022.271.039	\$45.00	\$30.00
022.271.053	\$45.00	\$30.00
022.271.054	\$45.00	\$30.00
022.271.055	\$45.00	\$30.00
022.282.001	\$45.00	\$30.00
022.282.004	\$45.00	\$30.00
022.282.009	\$45.00	\$30.00
022.282.012	\$45.00	\$30.00
022.282.013	\$45.00	\$30.00
022.282.014	\$45.00	\$30.00
022.283.005	\$45.00	\$30.00
022.283.006	\$45.00	\$30.00
022.283.011	\$45.00	\$30.00
022.283.012	\$45.00	\$30.00
022.283.012	\$45.00	\$30.00
022.283.014	\$45.00	\$30.00
022.283.015	\$45.00	\$30.00
022.283.016	\$45.00	\$30.00
022.283.017	\$45.00	\$30.00
022.291.003	\$45.00	\$30.00
022.291.007	\$45.00	\$30.00
022.291.010	\$45.00	\$30.00
022.291.012	\$45.00	\$30.00
022.291.013	\$45.00	\$30.00
022.291.015	\$45.00	\$30.00
022.291.018	\$45.00	\$30.00
022.291.026	\$45.00	\$30.00
022.291.030	\$45.00	\$30.00
022.291.031	\$45.00	\$30.00
022.291.033	\$45.00	\$30.00
022.291.034	\$45.00	\$30.00
022.291.035	\$45.00	\$30.00
022.291.036	\$45.00	\$30.00
022.292.003	\$45.00	\$30.00
022.292.004	\$45.00	\$30.00
022.292.008	\$45.00	\$30.00
022.292.012	\$45.00	\$30.00
022.292.012	\$45.00	\$30.00
022.292.013	\$45.00	\$30.00
022.292.021	\$45.00	\$30.00
022.292.021	\$45.00	\$30.00
022.292.022		\$30.00
	\$45.00	
022.292.024	\$45.00	\$30.00
022.292.025	\$45.00	\$30.00
022.292.026	\$45.00	\$30.00
022.292.028	\$45.00	\$30.00
022.292.029	\$45.00	\$30.00
022.292.030	\$45.00	\$30.00
022.301.015	\$45.00	\$30.00
022.301.017	\$45.00	\$30.00
022.301.022	\$45.00	\$30.00
022.301.025	\$45.00	\$30.00
022.301.026	\$45.00	\$30.00
022.302.001	\$45.00	\$30.00
022.302.006	\$45.00	\$30.00
022.302.010	\$45.00	\$30.00
022.302.011	\$45.00	\$30.00
01210021011	φ 10100	900.00

Parcel	Water Available	Wastewater Available
022.302.012	\$45.00	\$30.00
022.302.015	\$45.00	\$30.00
022.302.016	\$45.00	\$30.00
022.302.017	\$45.00	\$30.00
022.302.018	\$45.00	\$30.00
022.302.019	\$45.00	\$30.00
022.303.005	\$45.00	\$30.00
022.303.012	\$45.00	\$30.00
022.303.014	\$45.00	\$30.00
022.303.015	\$45.00	\$30.00
022.303.019	\$45.00	\$30.00
022.303.020	\$45.00	\$30.00
022.303.021	\$45.00	\$30.00
022.303.021	\$45.00	\$30.00
022.311.001	\$45.00	\$30.00
022.311.010	\$45.00	\$30.00
022.311.012	\$45.00	\$30.00
022.311.013	\$45.00	\$30.00
022.311.016	\$45.00	\$30.00
022.311.021	\$45.00	\$30.00
022.311.024	\$45.00	\$30.00
022.311.026	\$45.00	\$30.00
022.311.027	\$45.00	\$30.00
022.311.028	\$45.00	\$30.00
022.311.030	\$45.00	\$30.00
022.311.031	\$45.00	\$30.00
022.312.006	\$45.00	\$30.00
022.312.018	\$45.00	\$30.00
022.312.022	\$45.00	\$30.00
022.312.022	\$45.00	\$30.00
022.312.025	\$45.00	\$30.00
022.312.020	\$45.00	\$30.00
022.312.030	\$45.00	\$30.00
022.312.031	\$45.00	\$30.00
022.312.032	\$45.00	\$30.00
022.312.034	\$45.00	\$30.00
022.312.037	\$45.00	\$30.00
022.313.014	\$45.00	\$30.00
022.313.016	\$45.00	\$30.00
022.313.024	\$45.00	\$30.00
022.313.025	\$45.00	\$30.00
022.313.028	\$45.00	\$30.00
022.313.029	\$45.00	\$30.00
022.313.031	\$45.00	\$30.00
022.313.032	\$45.00	\$30.00
022.313.037	\$45.00	\$30.00
022.321.009	\$45.00	\$30.00
022.321.011	\$45.00	\$30.00
022.321.011	\$45.00	\$30.00
022.321.012	\$45.00	\$30.00
022.321.024	\$45.00	\$30.00
022.321.026	\$45.00	\$30.00
022.321.028	\$45.00	\$30.00
022.321.030	\$45.00	\$30.00
022.321.032	\$45.00	\$30.00
022.321.033	\$45.00	\$30.00
022.321.034	\$45.00	\$30.00

Parcel	Water Available	Wastewater Available
022.322.005	\$45.00	\$30.00
022.322.009	\$45.00	\$30.00
022.322.010	\$45.00	\$30.00
022.322.011	\$45.00	\$30.00
022.322.017	\$45.00	\$30.00
022.322.019	\$45.00	\$30.00
022.322.021	\$45.00	\$30.00
022.322.022	\$45.00	\$30.00
022.322.023	\$45.00	\$30.00
022.322.024	\$45.00	\$30.00
022.322.025	\$45.00	\$30.00
022.322.027	\$45.00	\$30.00
022.323.009	\$45.00	\$30.00
022.323.025	\$45.00	\$30.00
022.323.028	\$45.00	\$30.00
022.323.029	\$45.00	\$30.00
022.323.029	\$45.00	\$30.00
022.323.031	\$45.00	\$30.00
	\$45.00	
022.323.035		\$30.00
022.323.037	\$45.00	\$30.00
022.323.043	\$45.00	\$30.00
022.323.045	\$45.00	\$30.00
022.323.046	\$45.00	\$30.00
022.331.017	\$45.00	\$30.00
022.331.021	\$45.00	\$30.00
022.331.040	\$45.00	\$30.00
022.331.042	\$45.00	\$30.00
022.331.043	\$45.00	\$30.00
022.331.044	\$45.00	\$30.00
022.331.045	\$45.00	\$30.00
022.331.049	\$45.00	\$30.00
022.331.052	\$45.00	\$30.00
022.331.053	\$45.00	\$30.00
022.331.054	\$45.00	\$30.00
022.331.055	\$45.00	\$30.00
022.332.005	\$45.00	\$30.00
022.332.012	\$45.00	\$30.00
022.332.014	\$45.00	\$30.00
022.332.017	\$45.00	\$30.00
022.332.018	\$45.00	\$30.00
022.332.019	\$45.00	\$30.00
022.332.020	\$45.00	\$30.00
022.332.021	\$45.00	\$30.00
022.332.024	\$45.00	\$30.00
022.332.025	\$45.00	\$30.00
022.332.026	\$45.00	\$30.00
022.332.027	\$45.00	\$30.00
022.332.028	\$45.00	\$30.00
022.332.029	\$45.00	\$30.00
022.333.002	\$45.00	\$30.00
022.333.003	\$45.00	\$30.00
022.333.009	\$45.00	\$30.00
022.333.011	\$45.00	\$30.00
022.333.011	\$45.00	\$30.00
022.333.012	\$45.00	\$30.00
022.333.014	\$45.00	\$30.00
022.333.016	\$45.00	\$30.00

Parcel	Water Available	Wastewater Available
022.333.017	\$45.00	\$30.00
022.341.005	\$45.00	\$30.00
022.341.016	\$45.00	\$30.00
022.341.026	\$45.00	\$30.00
022.341.029	\$45.00	\$30.00
022.341.032	\$45.00	\$30.00
022.341.033	\$45.00	\$30.00
022.341.034	\$45.00	
022.341.036	\$45.00	\$30.00
022.341.038	\$45.00	\$30.00
022.341.039	\$45.00	\$30.00
022.341.042	\$45.00	\$30.00
022.342.004	\$45.00	\$30.00
022.342.004	\$45.00	\$30.00
022.342.007	\$45.00	\$30.00
022.342.015	\$45.00	\$30.00
022.342.017	\$45.00	\$30.00
022.342.020	\$45.00	\$30.00
022.342.023	\$45.00	\$30.00
022.342.024	\$45.00	\$30.00
022.342.027	\$45.00	\$30.00
022.342.029	\$45.00	\$30.00
022.342.030	\$45.00	\$30.00
022.342.032	\$45.00	\$30.00
022.342.033	\$45.00	\$30.00
022.343.008	\$45.00	\$30.00
022.343.009	\$45.00	\$30.00
022.343.012	\$45.00	\$30.00
022.343.014	\$45.00	\$30.00
022.343.016	\$45.00	\$30.00
022.343.022	\$45.00	\$30.00
022.343.022	\$45.00	\$30.00
022.343.023	\$45.00	\$30.00
	\$45.00	
022.343.027		\$30.00
022.343.028	\$45.00	\$30.00
022.343.031	\$45.00	\$30.00
022.343.039	\$45.00	\$30.00
022.343.042	\$45.00	\$30.00
022.343.043	\$45.00	\$30.00
022.351.004	\$45.00	\$30.00
022.351.005	\$45.00	\$30.00
022.351.006	\$45.00	\$30.00
022.351.007	\$45.00	\$30.00
022.351.010	\$45.00	\$30.00
022.351.011	\$45.00	\$30.00
022.351.013	\$45.00	\$30.00
022.351.014	\$45.00	\$30.00
022.351.015	\$45.00	\$30.00
022.351.016	\$45.00	\$30.00
022.352.003	\$45.00	\$30.00
022.352.003	\$45.00	\$30.00
022.352.008	\$45.00	\$30.00
022.352.009	\$45.00	\$30.00
022.352.010	\$45.00	\$30.00
022.352.012	\$45.00	\$30.00
022.352.013	\$45.00	\$30.00
022.352.014	\$45.00	\$30.00

Parcel	Water Available	Wastewater Available
022.352.015	\$45.00	\$30.00
022.352.016	\$45.00	\$30.00
022.352.022	\$45.00	\$30.00
022.352.023	\$45.00	\$30.00
022.353.003	\$45.00	\$30.00
022.353.004	\$45.00	\$30.00
022.353.009	\$45.00	\$30.00
022.353.010	\$45.00	\$30.00
022.353.011	\$45.00	\$30.00
022.353.012	\$45.00	\$30.00
022.353.013	\$45.00	\$30.00
022.353.015	\$45.00	\$30.00
022.354.001	\$45.00	\$30.00
022.361.011	\$45.00	\$30.00
022.361.012	\$45.00	\$30.00
022.361.017	\$45.00	\$30.00
022.361.018	\$45.00	\$30.00
022.361.019	\$45.00	\$30.00
022.361.025	\$45.00	\$30.00
022.361.028	\$45.00	\$30.00
022.361.045	\$45.00	\$30.00
022.361.052	\$45.00	\$30.00
022.361.056	\$45.00	\$30.00
022.361.058	\$45.00	\$30.00
022.361.071	\$45.00	\$30.00
022.371.003	\$45.00	\$30.00
022.371.004	\$45.00	\$30.00
022.371.006	\$45.00	\$30.00
022.371.007	\$45.00	\$30.00
022.371.008	\$45.00	\$30.00
022.371.009	\$45.00	\$30.00
022.371.009	\$45.00	\$30.00
022.381.001	\$45.00	\$30.00
022.381.002	\$45.00	\$30.00
022.381.004	\$45.00	\$30.00
022.381.005	\$45.00	\$30.00
022.381.006	\$45.00	\$30.00
022.381.007	\$45.00	\$30.00
022.381.008	\$45.00	\$30.00
022.381.011	\$45.00	\$30.00
022.381.012	\$45.00	\$30.00
023.011.010	\$45.00	\$30.00
023.011.012	\$45.00	\$30.00
023.011.015	\$45.00	\$30.00
023.012.002	\$45.00	\$30.00
023.012.003	\$45.00	\$30.00
023.012.009	\$45.00	\$30.00
023.012.010	\$45.00	\$30.00
023.012.016	\$45.00	\$30.00
023.012.010	\$45.00	\$30.00
023.012.021	\$45.00	\$30.00
023.012.023	\$45.00	\$30.00
023.012.028	\$45.00	\$30.00
023.012.029	\$45.00	\$30.00
023.013.005	\$45.00	\$30.00
023.013.009	\$45.00	\$30.00
		\$30.00

Parcel	Water Available	Wastewater Available
023.013.022	\$45.00	\$30.00
023.013.024	\$45.00	\$30.00
023.013.026	\$45.00	\$30.00
023.014.021	\$45.00	\$30.00
023.014.022	\$45.00	\$30.00
023.014.023	\$45.00	\$30.00
023.014.026	\$45.00	\$30.00
023.014.027	\$45.00	\$30.00
023.014.028	\$45.00	\$30.00
023.014.029	\$45.00	\$30.00
023.015.006	\$45.00	\$30.00
023.015.009	\$45.00	\$30.00
023.015.010	\$45.00	\$30.00
023.015.010	\$45.00	\$30.00
023.015.011	\$45.00	\$30.00
023.015.013	\$45.00	\$30.00
023.015.015	\$45.00	\$30.00
023.015.016	\$45.00	\$30.00
023.015.023	\$45.00	\$30.00
023.015.024	\$45.00	\$30.00
023.016.001	\$45.00	\$30.00
023.016.004	\$45.00	\$30.00
023.016.009	\$45.00	\$30.00
023.016.014	\$45.00	\$30.00
023.016.015	\$45.00	\$30.00
023.016.018	\$45.00	\$30.00
023.016.022	\$45.00	\$30.00
023.016.025	\$45.00	\$30.00
023.016.028	\$45.00	\$30.00
023.016.035	\$45.00	\$30.00
023.016.039	\$45.00	\$30.00
023.016.046	\$45.00	\$30.00
023.016.047	\$45.00	\$30.00
023.017.006	\$45.00	\$30.00
023.017.007	\$45.00	\$30.00
023.017.008	\$45.00	\$30.00
023.017.008		
	\$45.00	\$30.00
023.017.012	\$45.00	\$30.00
023.017.013	\$45.00	\$30.00
023.017.025	\$45.00	\$30.00
023.017.030	\$45.00	\$30.00
023.017.031	\$45.00	\$30.00
023.017.033	\$45.00	\$30.00
023.017.037	\$45.00	\$30.00
023.017.038	\$45.00	\$30.00
023.017.043	\$45.00	\$30.00
023.017.045	\$45.00	\$30.00
023.017.046	\$45.00	\$30.00
023.018.001	\$45.00	\$30.00
023.018.004	\$45.00	\$30.00
023.018.007	\$45.00	\$30.00
023.018.010	\$45.00	\$30.00
023.018.011	\$45.00	\$30.00
023.018.012	\$45.00	\$30.00
023.018.012	\$45.00	\$30.00
023.018.017	\$45.00	\$30.00
023.018.025	\$45.00	\$30.00

Parcel	Water Available	Wastewater Available
023.018.027	\$45.00	\$30.00
023.018.028	\$45.00	\$30.00
023.018.031	\$45.00	\$30.00
023.018.036	\$45.00	\$30.00
023.018.037	\$45.00	\$30.00
023.018.039	\$45.00	\$30.00
023.018.040	\$45.00	\$30.00
023.019.003	\$45.00	\$30.00
023.019.004	\$45.00	\$30.00
023.019.016	\$45.00	\$30.00
023.019.021	\$45.00	\$30.00
023.019.024	\$45.00	\$30.00
023.019.024	\$45.00	\$30.00
023.019.020	\$45.00	\$30.00
023.019.029	\$45.00	\$30.00
023.019.030	\$45.00	\$30.00
023.019.034	\$45.00	\$30.00
023.019.035	\$45.00	\$30.00
023.019.036	\$45.00	\$30.00
023.019.037	\$45.00	\$30.00
023.019.038	\$45.00	\$30.00
023.019.039	\$45.00	\$30.00
023.021.001	\$45.00	\$30.00
023.021.008	\$45.00	\$30.00
023.021.015	\$45.00	\$30.00
023.021.021	\$45.00	\$30.00
023.021.022	\$45.00	\$30.00
023.021.024	\$45.00	\$30.00
023.021.026	\$45.00	\$30.00
023.021.027	\$45.00	\$30.00
023.021.028	\$45.00	\$30.00
023.021.028	\$45.00	\$30.00
023.022.001	\$45.00	\$30.00
023.022.014	\$45.00	\$30.00
023.022.018	\$45.00	\$30.00
023.022.019	\$45.00	\$30.00
023.022.020	\$45.00	\$30.00
023.022.022	\$45.00	\$30.00
023.022.023	\$45.00	\$30.00
023.023.001	\$45.00	\$30.00
023.023.002	\$45.00	\$30.00
023.023.003	\$45.00	\$30.00
023.023.009	\$45.00	\$30.00
023.023.010	\$45.00	\$30.00
023.023.011	\$45.00	\$30.00
023.023.012	\$45.00	\$30.00
023.023.015	\$45.00	\$30.00
023.023.022	\$45.00	\$30.00
023.024.005	\$45.00	\$30.00
023.024.005	\$45.00	\$30.00
023.024.008	\$45.00	\$30.00
023.024.010	\$45.00	\$30.00
023.024.011	\$45.00	\$30.00
023.025.003	\$45.00	\$30.00
023.025.012	\$45.00	\$30.00
023.025.014	\$45.00	\$30.00
023.025.015	\$45.00	\$30.00

Parcel	Water Available	Wastewater Available
023.025.018	\$45.00	\$30.00
023.025.021	\$45.00	\$30.00
023.025.029	\$45.00	\$30.00
023.025.031	\$45.00	\$30.00
023.025.037	\$45.00	\$30.00
023.025.038	\$45.00	\$30.00
023.025.039	\$45.00	\$30.00
023.025.040	\$45.00	\$30.00
023.025.042	\$45.00	\$30.00
023.026.003	\$45.00	\$30.00
023.026.005	\$45.00	\$30.00
023.031.001	\$45.00	\$30.00
023.031.002	\$45.00	\$30.00
023.031.002	\$45.00	\$30.00
023.031.005	\$45.00	\$30.00
	\$45.00	
023.031.006		\$30.00
023.032.001	\$45.00	\$30.00
023.032.002	\$45.00	\$30.00
023.032.003	\$45.00	\$30.00
023.032.006	\$45.00	\$30.00
023.032.007	\$45.00	\$30.00
023.032.008	\$45.00	\$30.00
023.033.003	\$45.00	\$30.00
023.033.010	\$45.00	\$30.00
023.033.011	\$45.00	\$30.00
023.033.012	\$45.00	\$30.00
023.033.017	\$45.00	\$30.00
023.033.018	\$45.00	\$30.00
023.034.002	\$45.00	\$30.00
023.034.003	\$45.00	\$30.00
023.034.007	\$45.00	\$30.00
023.034.009	\$45.00	\$30.00
023.034.014	\$45.00	\$30.00
023.035.001	\$45.00	\$30.00
023.035.006	\$45.00	\$30.00
023.035.007	\$45.00	\$30.00
023.035.010	\$45.00	\$30.00
023.035.015	\$45.00	\$30.00
023.035.020		
	\$45.00	\$30.00
023.035.022	\$45.00	\$30.00
023.035.023	\$45.00	\$30.00
023.035.024	\$45.00	\$30.00
023.035.025	\$45.00	\$30.00
023.035.026	\$45.00	\$30.00
023.035.027	\$45.00	\$30.00
023.035.028	\$45.00	\$30.00
023.036.008	\$45.00	\$30.00
023.036.011	\$45.00	\$30.00
023.036.025	\$45.00	\$30.00
023.036.027	\$45.00	\$30.00
023.036.028	\$45.00	\$30.00
023.036.034	\$45.00	\$30.00
023.036.035	\$45.00	\$30.00
023.041.013	\$45.00	\$30.00
023.041.014	\$45.00	\$30.00
023.041.019	\$45.00	\$30.00
023.041.019	\$45.00	\$30.00
023.041.020	Ş45.UU	\$50.0U

Parcel	Water Available	Wastewater Available
023.041.029	\$45.00	\$30.00
023.041.030	\$45.00	\$30.00
023.041.031	\$45.00	\$30.00
023.041.033	\$45.00	\$30.00
023.041.036	\$45.00	\$30.00
023.041.040	\$45.00	\$30.00
023.041.041	\$45.00	\$30.00
023.041.042	\$45.00	\$30.00
023.041.043	\$45.00	\$30.00
023.041.044	\$45.00	\$30.00
023.041.045	\$45.00	\$30.00
023.041.046	\$45.00	\$30.00
023.041.047	\$45.00	\$30.00
023.042.005	\$45.00	\$30.00
	\$45.00	
023.042.011		\$30.00
023.042.014	\$45.00	\$30.00
023.042.017	\$45.00	\$30.00
023.042.019	\$45.00	\$30.00
023.042.020	\$45.00	\$30.00
023.043.001	\$45.00	\$30.00
023.043.010	\$45.00	\$30.00
023.044.001	\$45.00	\$30.00
023.044.005	\$45.00	\$30.00
023.044.006	\$45.00	\$30.00
023.044.008	\$45.00	\$30.00
023.044.009	\$45.00	\$30.00
023.044.010	\$45.00	\$30.00
023.044.011	\$45.00	\$30.00
023.044.012	\$45.00	\$30.00
023.044.014	\$45.00	\$30.00
023.044.017	\$45.00	\$30.00
023.044.019	\$45.00	\$30.00
023.045.008	\$45.00	\$30.00
	\$45.00	
023.045.020		\$30.00
023.045.021	\$45.00	\$30.00
023.045.022	\$45.00	\$30.00
023.045.023	\$45.00	\$30.00
023.045.029	\$45.00	\$30.00
023.045.031	\$45.00	\$30.00
023.045.037	\$45.00	\$30.00
023.045.038	\$45.00	\$30.00
023.045.039	\$45.00	\$30.00
023.045.040	\$45.00	\$30.00
023.045.041	\$45.00	\$30.00
023.045.042	\$45.00	\$30.00
023.046.004	\$45.00	\$30.00
023.046.010	\$45.00	\$30.00
023.046.019	\$45.00	\$30.00
023.046.020	\$45.00	\$30.00
023.046.022		\$30.00
	\$45.00	430.00
	\$45.00	00.052
023.046.027	\$45.00	\$30.00
023.046.027 023.046.029	\$45.00 \$45.00	\$30.00
023.046.027 023.046.029 023.046.031	\$45.00 \$45.00 \$45.00	\$30.00 \$30.00
023.046.027 023.046.029 023.046.031 023.046.032	\$45.00 \$45.00 \$45.00 \$45.00	\$30.00 \$30.00 \$30.00
023.046.027 023.046.029 023.046.031 023.046.032 023.046.042	\$45.00 \$45.00 \$45.00 \$45.00 \$45.00	\$30.00 \$30.00 \$30.00 \$30.00 \$30.00
023.046.027 023.046.029 023.046.031 023.046.032	\$45.00 \$45.00 \$45.00 \$45.00	\$30.00 \$30.00 \$30.00

Parcel	Water Available	Wastewater Available
023.046.045	\$45.00	\$30.00
023.047.001	\$45.00	\$30.00
023.047.005	\$45.00	\$30.00
023.047.009	\$45.00	\$30.00
023.047.016	\$45.00	\$30.00
023.047.018	\$45.00	\$30.00
023.047.024	\$45.00	\$30.00
023.047.034	\$45.00	\$30.00
023.047.035	\$45.00	\$30.00
023.047.036	\$45.00	\$30.00
023.047.037	\$45.00	\$30.00
023.048.001	\$45.00	\$30.00
023.048.002	\$45.00	\$30.00
023.048.011	\$45.00	\$30.00
023.048.011	\$45.00	\$30.00
023.048.021	\$45.00	
		\$30.00
023.048.035	\$45.00	\$30.00
023.048.044	\$45.00	\$30.00
023.048.047	\$45.00	\$30.00
023.048.053	\$45.00	\$30.00
023.048.054	\$45.00	\$30.00
023.048.055	\$45.00	\$30.00
023.048.056	\$45.00	\$30.00
023.049.003	\$45.00	\$30.00
023.049.011	\$45.00	\$30.00
023.049.013	\$45.00	\$30.00
023.049.014	\$45.00	\$30.00
023.049.015	\$45.00	\$30.00
023.049.018	\$45.00	\$30.00
023.049.020	\$45.00	\$30.00
023.049.021	\$45.00	\$30.00
023.049.022	\$45.00	\$30.00
023.049.023	\$45.00	\$30.00
023.049.024	\$45.00	\$30.00
023.049.030	\$45.00	\$30.00
023.049.031	\$45.00	\$30.00
023.049.035	\$45.00	\$30.00
023.049.037	\$45.00	\$30.00
023.049.042		
023.049.042	\$45.00	\$30.00
	\$45.00	\$30.00
023.049.046	\$45.00	\$30.00
023.051.005	\$45.00	\$30.00
023.051.006	\$45.00	\$30.00
023.051.011	\$45.00	\$30.00
023.051.014	\$45.00	\$30.00
023.051.017	\$45.00	\$30.00
023.051.018	\$45.00	\$30.00
023.051.023	\$45.00	\$30.00
023.051.027	\$45.00	\$30.00
023.051.028	\$45.00	\$30.00
023.051.032	\$45.00	\$30.00
023.051.034	\$45.00	\$30.00
023.051.037	\$45.00	\$30.00
023.051.038	\$45.00	\$30.00
023.052.001	\$45.00	\$30.00
023.052.004	\$45.00	\$30.00
023.052.005	\$45.00	\$30.00
023.032.003	2 4 3.00	\$30.00

Parcel	Water Available	Wastewater Available
023.052.012	\$45.00	\$30.00
023.052.013	\$45.00	\$30.00
023.052.014	\$45.00	\$30.00
023.052.024	\$45.00	\$30.00
023.052.025	\$45.00	\$30.00
023.052.027	\$45.00	\$30.00
023.052.028	\$45.00	\$30.00
023.052.029	\$45.00	\$30.00
023.062.001	\$45.00	\$30.00
023.062.005	\$45.00	\$30.00
023.062.011	\$45.00	\$30.00
023.062.016	\$45.00	\$30.00
023.062.018	\$45.00	\$30.00
023.062.019	\$45.00	\$30.00
023.062.013	\$45.00	\$30.00
023.062.023		
	\$45.00	\$30.00
023.062.025	\$45.00	\$30.00
023.062.026	\$45.00	\$30.00
023.062.027	\$45.00	\$30.00
023.063.001	\$45.00	\$30.00
023.063.006	\$45.00	\$30.00
023.063.016	\$45.00	\$30.00
023.063.017	\$45.00	\$30.00
023.063.018	\$45.00	\$30.00
023.063.020	\$45.00	\$30.00
023.063.021	\$45.00	\$30.00
023.063.023	\$45.00	\$30.00
023.064.008	\$45.00	\$30.00
023.064.019	\$45.00	\$30.00
023.064.021	\$45.00	\$30.00
023.064.022	\$45.00	\$30.00
023.064.023	\$45.00	\$30.00
023.064.027	\$45.00	\$30.00
023.065.001	\$45.00	\$30.00
023.065.003	\$45.00	\$30.00
023.065.004	\$45.00	\$30.00
023.065.005	\$45.00	\$30.00
023.065.006	\$45.00	\$30.00
023.065.011	\$45.00	\$30.00
023.065.014	\$45.00	\$30.00
023.065.015	\$45.00	\$30.00
023.066.001	\$45.00	\$30.00
023.066.012	\$45.00	\$30.00
023.066.023	\$45.00	\$30.00
023.066.025	\$45.00	\$30.00
023.066.026	\$45.00	\$30.00
023.067.001	\$45.00	\$30.00
023.067.002	\$45.00	\$30.00
023.067.003	\$45.00	\$30.00
023.067.004	\$45.00	\$30.00
023.067.006	\$45.00	\$30.00
023.067.007	\$45.00	\$30.00
023.067.011	\$45.00	\$30.00
023.067.015	\$45.00	\$30.00
023.067.017	\$45.00	\$30.00
023.067.019	\$45.00	\$30.00
023.067.020	\$45.00	\$30.00
023.007.020	Ş 4 3.00	\$30.00

Parcel	Water Available	Wastewater Available
023.067.022	\$45.00	\$30.00
023.067.023	\$45.00	\$30.00
023.067.024	\$45.00	\$30.00
023.068.001	\$45.00	\$30.00
023.068.002	\$45.00	\$30.00
023.068.004	\$45.00	\$30.00
023.068.008	\$45.00	\$30.00
023.068.009	\$45.00	\$30.00
023.068.010	\$45.00	\$30.00
023.068.021	\$45.00	\$30.00
023.068.024	\$45.00	\$30.00
023.068.026	\$45.00	\$30.00
023.068.027	\$45.00	\$30.00
023.068.029	\$45.00	\$30.00
023.068.031	\$45.00	\$30.00
023.071.018	\$45.00	\$30.00
023.071.019	\$45.00	\$30.00
023.071.020	\$45.00	\$30.00
023.071.020	\$45.00	\$30.00
023.071.022	\$45.00	\$30.00
023.071.025	\$45.00	\$30.00
023.072.005	\$45.00	\$30.00
023.072.010	\$45.00	\$30.00
023.072.010	\$45.00	\$30.00
023.072.023	\$45.00	\$30.00
023.072.024	\$45.00	\$30.00
023.072.025	\$45.00	\$30.00
023.073.013	\$45.00	\$30.00
023.073.029	\$45.00	\$30.00
023.073.030	\$45.00	\$30.00
023.074.026	\$45.00	\$30.00
023.074.033	\$45.00	\$30.00
023.074.034	\$45.00	\$30.00
023.074.035	\$45.00	\$30.00
023.074.038	\$45.00	\$30.00
023.074.039	\$45.00	\$30.00
023.075.005	\$45.00	\$30.00
023.075.008	\$45.00	\$30.00
023.075.012	\$45.00	\$30.00
023.075.014	\$45.00	\$30.00
023.075.021	\$45.00	\$30.00
023.075.028	\$45.00	\$30.00
023.075.029	\$45.00	\$30.00
023.075.031	\$45.00	\$30.00
023.075.032	\$45.00	\$30.00
023.075.033	\$45.00	\$30.00
023.075.035	\$45.00	\$30.00
023.075.037	\$45.00	\$30.00
023.076.003	\$45.00	\$30.00
023.076.004	\$45.00	\$30.00
023.076.010	\$45.00	\$30.00
023.076.018	\$45.00	\$30.00
023.076.019	\$45.00	\$30.00
023.076.028	\$45.00	\$30.00
023.076.030	\$45.00	\$30.00
023.076.037	\$45.00	\$30.00
023.076.038	\$45.00	\$30.00
-10.07 0.000	÷	400.00

Parcel	Water Available	Wastewater Available
023.076.039	\$45.00	\$30.00
023.081.002	\$45.00	\$30.00
023.081.003	\$45.00	\$30.00
023.081.013	\$45.00	\$30.00
023.081.014	\$45.00	\$30.00
023.081.015	\$45.00	\$30.00
023.081.016	\$45.00	\$30.00
023.081.017	\$45.00	\$30.00
023.082.002	\$45.00	\$30.00
023.082.012	\$45.00	\$30.00
023.082.014	\$45.00	\$30.00
023.082.016	\$45.00	\$30.00
023.082.021	\$45.00	\$30.00
023.082.021	\$45.00	\$30.00
023.082.022	\$45.00	\$30.00
	\$45.00	
023.083.003		\$30.00
023.083.014	\$45.00	\$30.00
023.083.016	\$45.00	\$30.00
023.083.018	\$45.00	\$30.00
023.083.019	\$45.00	\$30.00
023.083.020	\$45.00	\$30.00
023.083.021	\$45.00	\$30.00
023.084.001	\$45.00	\$30.00
023.084.003	\$45.00	\$30.00
023.084.004	\$45.00	\$30.00
023.084.005	\$45.00	\$30.00
023.084.012	\$45.00	\$30.00
023.084.014	\$45.00	\$30.00
023.084.015	\$45.00	\$30.00
023.084.016	\$45.00	\$30.00
023.085.001	\$45.00	\$30.00
023.085.002	\$45.00	\$30.00
023.085.012	\$45.00	\$30.00
023.085.013	\$45.00	\$30.00
023.085.014	\$45.00	\$30.00
023.085.015	\$45.00	\$30.00
023.085.016	\$45.00	\$30.00
023.086.030	\$45.00	\$30.00
023.086.031	\$45.00	\$30.00
023.086.034	\$45.00	\$30.00
023.086.035	\$45.00	\$30.00
023.086.039	\$45.00	\$30.00
023.086.042	\$45.00	\$30.00
023.086.043	\$45.00	\$30.00
023.086.044	\$45.00	\$30.00
023.086.045	\$45.00	\$30.00
023.086.046	\$45.00	\$30.00
023.087.006	\$45.00	\$30.00
023.087.016	\$45.00	\$30.00
023.087.037	\$45.00	\$30.00
023.087.039	\$45.00	\$30.00
023.087.042	\$45.00	\$30.00
023.087.045	\$45.00	\$30.00
023.087.047	\$45.00	\$30.00
023.087.048	\$45.00	\$30.00
023.087.049	\$45.00	\$30.00
023.088.001	\$45.00	\$30.00
023.000.001	Ş43.UU	\$50.00

Parcel	Water Available	Wastewater Available
023.088.002	\$45.00	\$30.00
023.088.005	\$45.00	\$30.00
023.088.010	\$45.00	\$30.00
023.088.027	\$45.00	\$30.00
023.088.032	\$45.00	\$30.00
023.088.033	\$45.00	\$30.00
023.088.035	\$45.00	\$30.00
023.088.041	\$45.00	\$30.00
023.088.045	\$45.00	\$30.00
023.088.048	\$45.00	\$30.00
023.089.001	\$45.00	\$30.00
023.089.002	\$45.00	\$30.00
023.089.009	\$45.00	\$30.00
023.089.010	\$45.00	\$30.00
023.089.013	\$45.00	\$30.00
023.089.014	\$45.00	\$30.00
023.089.019	\$45.00	\$30.00
023.089.019	\$45.00	\$30.00
023.089.023	\$45.00	\$30.00
023.089.030	\$45.00	\$30.00
023.089.032	\$45.00	\$30.00
023.089.035	\$45.00	\$30.00
023.089.036	\$45.00	\$30.00
023.089.037	\$45.00	\$30.00
023.090.001	\$45.00	\$30.00
023.090.004	\$45.00	\$30.00
023.090.005	\$45.00	\$30.00
023.090.006	\$45.00	\$30.00
023.090.007	\$45.00	\$30.00
023.090.008	\$45.00	\$30.00
023.090.009	\$45.00	\$30.00
023.090.010	\$45.00	\$30.00
023.090.011	\$45.00	\$30.00
023.090.012	\$45.00	\$30.00
023.090.013	\$45.00	\$30.00
023.090.014	\$45.00	\$30.00
023.090.015	\$45.00	\$30.00
023.090.016	\$45.00	\$30.00
023.091.002	\$45.00	\$30.00
023.091.003	\$45.00	\$30.00
023.091.008	\$45.00	\$30.00
023.091.024	\$45.00	\$30.00
023.091.027	\$45.00	\$30.00
023.091.028	\$45.00	\$30.00
023.091.030	\$45.00	\$30.00
023.091.032	\$45.00	\$30.00
023.091.033	\$45.00	\$30.00
023.091.036	\$45.00	\$30.00
023.091.040	\$45.00	\$30.00
023.091.041	\$45.00	\$30.00
023.092.007	\$45.00	\$30.00
023.092.010	\$45.00	\$30.00
023.092.012	\$45.00	\$30.00
023.092.012	\$45.00	\$30.00
023.092.013	\$45.00	\$30.00
023.092.014	\$45.00	\$30.00
023.092.022	\$45.00	\$30.00

023.092.023 \$45.00 \$30.00 023.092.031 \$45.00 \$30.00 023.092.032 \$45.00 \$30.00 023.092.033 \$45.00 \$30.00 023.092.033 \$45.00 \$30.00 023.092.035 \$45.00 \$30.00 023.092.037 \$45.00 \$30.00 023.092.037 \$45.00 \$30.00 023.092.030 \$45.00 \$30.00 023.092.040 \$45.00 \$30.00 023.093.002 \$45.00 \$30.00 023.093.008 \$45.00 \$30.00 023.093.010 \$45.00 \$30.00 023.093.012 \$45.00 \$30.00 023.093.012 \$45.00 \$30.00 023.093.012 \$45.00 \$30.00 023.093.019 \$45.00 \$30.00 023.093.02 \$45.00 \$30.00 023.093.03 \$45.00 \$30.00 023.093.03 \$45.00 \$30.00 023.093.03 \$45.00 \$30.00 023.093.03<	023.092.023	645.00	
023.092.031 \$45.00 \$30.00 023.092.032 \$45.00 \$30.00 023.092.033 \$45.00 \$30.00 023.092.034 \$45.00 \$30.00 023.092.035 \$45.00 \$30.00 023.092.037 \$45.00 \$30.00 023.092.039 \$45.00 \$30.00 023.092.039 \$45.00 \$30.00 023.093.002 \$45.00 \$30.00 023.093.009 \$45.00 \$30.00 023.093.009 \$45.00 \$30.00 023.093.010 \$45.00 \$30.00 023.093.011 \$45.00 \$30.00 023.093.012 \$45.00 \$30.00 023.093.020 \$45.00 \$30.00 023.093.030 \$45.00 \$30.00 023.093.031 \$45.00 \$30.00 023.093.032 \$45.00 \$30.00 023.093.033 \$45.00 \$30.00 023.093.034 \$45.00 \$30.00 023.093.035 \$45.00 \$30.00 023.093			\$30.00
023.092.032 \$45.00 \$30.00 023.092.033 \$45.00 \$30.00 023.092.034 \$45.00 \$30.00 023.092.037 \$45.00 \$30.00 023.092.037 \$45.00 \$30.00 023.092.039 \$45.00 \$30.00 023.092.040 \$45.00 \$30.00 023.093.008 \$45.00 \$30.00 023.093.009 \$45.00 \$30.00 023.093.009 \$45.00 \$30.00 023.093.012 \$45.00 \$30.00 023.093.013 \$45.00 \$30.00 023.093.014 \$45.00 \$30.00 023.093.020 \$45.00 \$30.00 023.093.021 \$45.00 \$30.00 023.093.022 \$45.00 \$30.00 023.093.032 \$45.00 \$30.00 023.093.033 \$45.00 \$30.00 023.093.035 \$45.00 \$30.00 023.093.035 \$45.00 \$30.00 023.093.035 \$45.00 \$30.00 023.094	023.092.027	\$45.00	\$30.00
023.092.033 \$45.00 \$30.00 023.092.035 \$45.00 \$30.00 023.092.037 \$45.00 \$30.00 023.092.039 \$45.00 \$30.00 023.092.039 \$45.00 \$30.00 023.092.040 \$45.00 \$30.00 023.093.002 \$45.00 \$30.00 023.093.003 \$45.00 \$30.00 023.093.004 \$45.00 \$30.00 023.093.010 \$45.00 \$30.00 023.093.012 \$45.00 \$30.00 023.093.013 \$45.00 \$30.00 023.093.020 \$45.00 \$30.00 023.093.021 \$45.00 \$30.00 023.093.022 \$45.00 \$30.00 023.093.032 \$45.00 \$30.00 023.093.032 \$45.00 \$30.00 023.093.033 \$45.00 \$30.00 023.093.034 \$45.00 \$30.00 023.093.035 \$45.00 \$30.00 023.093.036 \$45.00 \$30.00 023.094	023.092.031	\$45.00	\$30.00
023.092.034 \$45.00 \$30.00 023.092.035 \$45.00 \$30.00 023.092.039 \$45.00 \$30.00 023.092.039 \$45.00 \$30.00 023.092.039 \$45.00 \$30.00 023.093.002 \$45.00 \$30.00 023.093.008 \$45.00 \$30.00 023.093.009 \$45.00 \$30.00 023.093.012 \$45.00 \$30.00 023.093.012 \$45.00 \$30.00 023.093.013 \$45.00 \$30.00 023.093.020 \$45.00 \$30.00 023.093.021 \$45.00 \$30.00 023.093.022 \$45.00 \$30.00 023.093.032 \$45.00 \$30.00 023.093.033 \$45.00 \$30.00 023.093.032 \$45.00 \$30.00 023.093.033 \$45.00 \$30.00 023.093.037 \$45.00 \$30.00 023.093.038 \$45.00 \$30.00 023.093.039 \$45.00 \$30.00 023.094	023.092.032	\$45.00	\$30.00
023.092.035 \$45.00 \$30.00 023.092.037 \$45.00 \$30.00 023.092.039 \$45.00 \$30.00 023.092.040 \$45.00 \$30.00 023.093.002 \$45.00 \$30.00 023.093.003 \$45.00 \$30.00 023.093.009 \$45.00 \$30.00 023.093.011 \$45.00 \$30.00 023.093.012 \$45.00 \$30.00 023.093.013 \$45.00 \$30.00 023.093.019 \$45.00 \$30.00 023.093.020 \$45.00 \$30.00 023.093.021 \$45.00 \$30.00 023.093.032 \$45.00 \$30.00 023.093.033 \$45.00 \$30.00 023.093.033 \$45.00 \$30.00 023.093.037 \$45.00 \$30.00 023.093.038 \$45.00 \$30.00 023.093.039 \$45.00 \$30.00 023.093.039 \$45.00 \$30.00 023.094.002 \$45.00 \$30.00 023.094	023.092.033	\$45.00	\$30.00
023.092.035 \$45.00 \$30.00 023.092.037 \$45.00 \$30.00 023.092.039 \$45.00 \$30.00 023.092.040 \$45.00 \$30.00 023.093.002 \$45.00 \$30.00 023.093.003 \$45.00 \$30.00 023.093.009 \$45.00 \$30.00 023.093.011 \$45.00 \$30.00 023.093.012 \$45.00 \$30.00 023.093.013 \$45.00 \$30.00 023.093.019 \$45.00 \$30.00 023.093.020 \$45.00 \$30.00 023.093.021 \$45.00 \$30.00 023.093.032 \$45.00 \$30.00 023.093.033 \$45.00 \$30.00 023.093.033 \$45.00 \$30.00 023.093.037 \$45.00 \$30.00 023.093.038 \$45.00 \$30.00 023.093.039 \$45.00 \$30.00 023.093.039 \$45.00 \$30.00 023.094.002 \$45.00 \$30.00 023.094	023.092.034	\$45.00	\$30.00
023.092.037 \$45.00 \$30.00 023.092.040 \$45.00 \$30.00 023.093.002 \$45.00 \$30.00 023.093.002 \$45.00 \$30.00 023.093.009 \$45.00 \$30.00 023.093.009 \$45.00 \$30.00 023.093.010 \$45.00 \$30.00 023.093.012 \$45.00 \$30.00 023.093.013 \$45.00 \$30.00 023.093.014 \$45.00 \$30.00 023.093.020 \$45.00 \$30.00 023.093.029 \$45.00 \$30.00 023.093.030 \$45.00 \$30.00 023.093.031 \$45.00 \$30.00 023.093.032 \$45.00 \$30.00 023.093.033 \$45.00 \$30.00 023.093.034 \$45.00 \$30.00 023.093.035 \$45.00 \$30.00 023.093.036 \$45.00 \$30.00 023.093.037 \$45.00 \$30.00 023.094.002 \$45.00 \$30.00 023.094			
023.092.039 \$45.00 \$30.00 023.092.040 \$45.00 \$30.00 023.093.002 \$45.00 \$30.00 023.093.008 \$45.00 \$30.00 023.093.009 \$45.00 \$30.00 023.093.010 \$45.00 \$30.00 023.093.012 \$45.00 \$30.00 023.093.012 \$45.00 \$30.00 023.093.019 \$45.00 \$30.00 023.093.020 \$45.00 \$30.00 023.093.020 \$45.00 \$30.00 023.093.021 \$45.00 \$30.00 023.093.022 \$45.00 \$30.00 023.093.032 \$45.00 \$30.00 023.093.032 \$45.00 \$30.00 023.093.033 \$45.00 \$30.00 023.093.034 \$45.00 \$30.00 023.093.035 \$45.00 \$30.00 023.093.038 \$45.00 \$30.00 023.093.039 \$45.00 \$30.00 023.094.005 \$45.00 \$30.00 023.094			
023.092.040 \$45.00 \$30.00 023.093.002 \$45.00 \$30.00 023.093.008 \$45.00 \$30.00 023.093.009 \$45.00 \$30.00 023.093.010 \$45.00 \$30.00 023.093.012 \$45.00 \$30.00 023.093.012 \$45.00 \$30.00 023.093.012 \$45.00 \$30.00 023.093.019 \$45.00 \$30.00 023.093.020 \$45.00 \$30.00 023.093.030 \$45.00 \$30.00 023.093.031 \$45.00 \$30.00 023.093.032 \$45.00 \$30.00 023.093.033 \$45.00 \$30.00 023.093.034 \$45.00 \$30.00 023.093.035 \$45.00 \$30.00 023.093.038 \$45.00 \$30.00 023.093.039 \$45.00 \$30.00 023.093.039 \$45.00 \$30.00 023.094.002 \$45.00 \$30.00 023.094.002 \$45.00 \$30.00 023.094			
023.093.002 \$45.00 \$30.00 023.093.009 \$45.00 \$30.00 023.093.010 \$45.00 \$30.00 023.093.012 \$45.00 \$30.00 023.093.012 \$45.00 \$30.00 023.093.013 \$45.00 \$30.00 023.093.019 \$45.00 \$30.00 023.093.020 \$45.00 \$30.00 023.093.021 \$45.00 \$30.00 023.093.022 \$45.00 \$30.00 023.093.030 \$45.00 \$30.00 023.093.031 \$45.00 \$30.00 023.093.032 \$45.00 \$30.00 023.093.033 \$45.00 \$30.00 023.093.034 \$45.00 \$30.00 023.093.037 \$45.00 \$30.00 023.093.038 \$45.00 \$30.00 023.093.040 \$45.00 \$30.00 023.093.040 \$45.00 \$30.00 023.094.005 \$45.00 \$30.00 023.094.006 \$45.00 \$30.00 023.094			
023.093.008 \$45.00 \$30.00 023.093.009 \$45.00 \$30.00 023.093.012 \$45.00 \$30.00 023.093.012 \$45.00 \$30.00 023.093.012 \$45.00 \$30.00 023.093.019 \$45.00 \$30.00 023.093.020 \$45.00 \$30.00 023.093.020 \$45.00 \$30.00 023.093.030 \$45.00 \$30.00 023.093.031 \$45.00 \$30.00 023.093.032 \$45.00 \$30.00 023.093.033 \$45.00 \$30.00 023.093.033 \$45.00 \$30.00 023.093.033 \$45.00 \$30.00 023.093.033 \$45.00 \$30.00 023.093.034 \$45.00 \$30.00 023.093.040 \$45.00 \$30.00 023.094.005 \$45.00 \$30.00 023.094.005 \$45.00 \$30.00 023.094.006 \$45.00 \$30.00 023.094.017 \$45.00 \$30.00 023.094			
023.093.009 \$45.00 \$30.00 023.093.010 \$45.00 \$30.00 023.093.012 \$45.00 \$30.00 023.093.018 \$45.00 \$30.00 023.093.019 \$45.00 \$30.00 023.093.020 \$45.00 \$30.00 023.093.029 \$45.00 \$30.00 023.093.030 \$45.00 \$30.00 023.093.031 \$45.00 \$30.00 023.093.032 \$45.00 \$30.00 023.093.033 \$45.00 \$30.00 023.093.035 \$45.00 \$30.00 023.093.037 \$45.00 \$30.00 023.093.038 \$45.00 \$30.00 023.093.039 \$45.00 \$30.00 023.093.040 \$45.00 \$30.00 023.094.005 \$45.00 \$30.00 023.094.005 \$45.00 \$30.00 023.094.006 \$45.00 \$30.00 023.094.006 \$45.00 \$30.00 023.094.017 \$45.00 \$30.00 023.094			
023.093.010 \$45.00 \$30.00 023.093.012 \$45.00 \$30.00 023.093.018 \$45.00 \$30.00 023.093.019 \$45.00 \$30.00 023.093.029 \$45.00 \$30.00 023.093.029 \$45.00 \$30.00 023.093.030 \$45.00 \$30.00 023.093.031 \$45.00 \$30.00 023.093.032 \$45.00 \$30.00 023.093.033 \$45.00 \$30.00 023.093.035 \$45.00 \$30.00 023.093.037 \$45.00 \$30.00 023.093.038 \$45.00 \$30.00 023.093.039 \$45.00 \$30.00 023.093.039 \$45.00 \$30.00 023.094.002 \$45.00 \$30.00 023.094.005 \$45.00 \$30.00 023.094.017 \$45.00 \$30.00 023.094.020 \$45.00 \$30.00 023.094.026 \$45.00 \$30.00 023.094.031 \$45.00 \$30.00 023.094			
023.093.012 \$45.00 \$30.00 023.093.018 \$45.00 \$30.00 023.093.019 \$45.00 \$30.00 023.093.020 \$45.00 \$30.00 023.093.029 \$45.00 \$30.00 023.093.030 \$45.00 \$30.00 023.093.032 \$45.00 \$30.00 023.093.033 \$45.00 \$30.00 023.093.033 \$45.00 \$30.00 023.093.037 \$45.00 \$30.00 023.093.038 \$45.00 \$30.00 023.093.039 \$45.00 \$30.00 023.093.039 \$45.00 \$30.00 023.093.039 \$45.00 \$30.00 023.094.005 \$45.00 \$30.00 023.094.006 \$45.00 \$30.00 023.094.006 \$45.00 \$30.00 023.094.006 \$45.00 \$30.00 023.094.006 \$45.00 \$30.00 023.094.017 \$45.00 \$30.00 023.094.029 \$45.00 \$30.00 023.094			
023.093.018 \$45.00 \$30.00 023.093.019 \$45.00 \$30.00 023.093.020 \$45.00 \$30.00 023.093.029 \$45.00 \$30.00 023.093.030 \$45.00 \$30.00 023.093.032 \$45.00 \$30.00 023.093.033 \$45.00 \$30.00 023.093.033 \$45.00 \$30.00 023.093.037 \$45.00 \$30.00 023.093.037 \$45.00 \$30.00 023.093.039 \$45.00 \$30.00 023.093.039 \$45.00 \$30.00 023.093.040 \$45.00 \$30.00 023.094.002 \$45.00 \$30.00 023.094.005 \$45.00 \$30.00 023.094.006 \$45.00 \$30.00 023.094.017 \$45.00 \$30.00 023.094.020 \$45.00 \$30.00 023.094.020 \$45.00 \$30.00 023.094.020 \$45.00 \$30.00 023.094.020 \$45.00 \$30.00 023.094			
023.093.019 \$45.00 \$30.00 023.093.020 \$45.00 \$30.00 023.093.029 \$45.00 \$30.00 023.093.030 \$45.00 \$30.00 023.093.032 \$45.00 \$30.00 023.093.033 \$45.00 \$30.00 023.093.033 \$45.00 \$30.00 023.093.037 \$45.00 \$30.00 023.093.038 \$45.00 \$30.00 023.093.038 \$45.00 \$30.00 023.093.039 \$45.00 \$30.00 023.093.040 \$45.00 \$30.00 023.094.002 \$45.00 \$30.00 023.094.005 \$45.00 \$30.00 023.094.006 \$45.00 \$30.00 023.094.008 \$45.00 \$30.00 023.094.008 \$45.00 \$30.00 023.094.008 \$45.00 \$30.00 023.094.017 \$45.00 \$30.00 023.094.026 \$45.00 \$30.00 023.094.026 \$45.00 \$30.00 023.094			
023.093.020 \$45.00 \$30.00 023.093.029 \$45.00 \$30.00 023.093.030 \$45.00 \$30.00 023.093.032 \$45.00 \$30.00 023.093.032 \$45.00 \$30.00 023.093.032 \$45.00 \$30.00 023.093.035 \$45.00 \$30.00 023.093.037 \$45.00 \$30.00 023.093.038 \$45.00 \$30.00 023.093.039 \$45.00 \$30.00 023.093.040 \$45.00 \$30.00 023.094.005 \$45.00 \$30.00 023.094.005 \$45.00 \$30.00 023.094.006 \$45.00 \$30.00 023.094.017 \$45.00 \$30.00 023.094.020 \$45.00 \$30.00 023.094.020 \$45.00 \$30.00 023.094.020 \$45.00 \$30.00 023.094.021 \$45.00 \$30.00 023.094.022 \$45.00 \$30.00 023.094.023 \$45.00 \$30.00 023.094			
023.093.029 \$45.00 \$30.00 023.093.030 \$45.00 \$30.00 023.093.032 \$45.00 \$30.00 023.093.033 \$45.00 \$30.00 023.093.035 \$45.00 \$30.00 023.093.035 \$45.00 \$30.00 023.093.037 \$45.00 \$30.00 023.093.038 \$45.00 \$30.00 023.093.039 \$45.00 \$30.00 023.093.040 \$45.00 \$30.00 023.094.002 \$45.00 \$30.00 023.094.005 \$45.00 \$30.00 023.094.006 \$45.00 \$30.00 023.094.006 \$45.00 \$30.00 023.094.008 \$45.00 \$30.00 023.094.017 \$45.00 \$30.00 023.094.020 \$45.00 \$30.00 023.094.020 \$45.00 \$30.00 023.094.020 \$45.00 \$30.00 023.094.021 \$45.00 \$30.00 023.094.025 \$45.00 \$30.00 023.094			
023.093.030 \$45.00 \$30.00 023.093.032 \$45.00 \$30.00 023.093.033 \$45.00 \$30.00 023.093.035 \$45.00 \$30.00 023.093.037 \$45.00 \$30.00 023.093.038 \$45.00 \$30.00 023.093.039 \$45.00 \$30.00 023.093.039 \$45.00 \$30.00 023.093.040 \$45.00 \$30.00 023.094.002 \$45.00 \$30.00 023.094.005 \$45.00 \$30.00 023.094.006 \$445.00 \$30.00 023.094.006 \$445.00 \$30.00 023.094.006 \$445.00 \$30.00 023.094.017 \$45.00 \$30.00 023.094.020 \$445.00 \$30.00 023.094.020 \$445.00 \$30.00 023.094.021 \$45.00 \$30.00 023.094.023 \$445.00 \$30.00 023.094.023 \$445.00 \$30.00 023.094.031 \$45.00 \$30.00	023.093.020		
023.093.032 \$45.00 \$30.00 023.093.033 \$45.00 \$30.00 023.093.037 \$45.00 \$30.00 023.093.037 \$45.00 \$30.00 023.093.038 \$45.00 \$30.00 023.093.038 \$45.00 \$30.00 023.093.039 \$45.00 \$30.00 023.093.040 \$45.00 \$30.00 023.094.002 \$45.00 \$30.00 023.094.005 \$45.00 \$30.00 023.094.006 \$45.00 \$30.00 023.094.006 \$45.00 \$30.00 023.094.017 \$45.00 \$30.00 023.094.018 \$45.00 \$30.00 023.094.020 \$45.00 \$30.00 023.094.020 \$45.00 \$30.00 023.094.021 \$45.00 \$30.00 023.094.026 \$45.00 \$30.00 023.094.026 \$45.00 \$30.00 023.094.026 \$45.00 \$30.00 023.094.031 \$45.00 \$30.00 023.094	023.093.029		\$30.00
023.093.032 \$45.00 \$30.00 023.093.033 \$45.00 \$30.00 023.093.037 \$45.00 \$30.00 023.093.037 \$45.00 \$30.00 023.093.038 \$45.00 \$30.00 023.093.038 \$45.00 \$30.00 023.093.039 \$45.00 \$30.00 023.093.040 \$45.00 \$30.00 023.094.002 \$45.00 \$30.00 023.094.005 \$45.00 \$30.00 023.094.006 \$45.00 \$30.00 023.094.006 \$45.00 \$30.00 023.094.017 \$45.00 \$30.00 023.094.018 \$45.00 \$30.00 023.094.020 \$45.00 \$30.00 023.094.020 \$45.00 \$30.00 023.094.021 \$45.00 \$30.00 023.094.026 \$45.00 \$30.00 023.094.026 \$45.00 \$30.00 023.094.026 \$45.00 \$30.00 023.094.031 \$45.00 \$30.00 023.094	023.093.030		\$30.00
023.093.033 \$45.00 \$30.00 023.093.035 \$45.00 \$30.00 023.093.037 \$45.00 \$30.00 023.093.038 \$45.00 \$30.00 023.093.039 \$45.00 \$30.00 023.093.040 \$45.00 \$30.00 023.094.002 \$45.00 \$30.00 023.094.005 \$45.00 \$30.00 023.094.006 \$45.00 \$30.00 023.094.006 \$45.00 \$30.00 023.094.006 \$45.00 \$30.00 023.094.008 \$45.00 \$30.00 023.094.017 \$45.00 \$30.00 023.094.020 \$45.00 \$30.00 023.094.026 \$45.00 \$30.00 023.094.026 \$45.00 \$30.00 023.094.027 \$45.00 \$30.00 023.094.028 \$45.00 \$30.00 023.094.029 \$45.00 \$30.00 023.094.031 \$45.00 \$30.00 023.094.037 \$45.00 \$30.00 023.094	023.093.032		\$30.00
023.093.035 \$45.00 \$30.00 023.093.037 \$45.00 \$30.00 023.093.038 \$45.00 \$30.00 023.093.039 \$45.00 \$30.00 023.093.040 \$45.00 \$30.00 023.094.002 \$45.00 \$30.00 023.094.002 \$45.00 \$30.00 023.094.005 \$45.00 \$30.00 023.094.006 \$45.00 \$30.00 023.094.008 \$45.00 \$30.00 023.094.017 \$45.00 \$30.00 023.094.020 \$45.00 \$30.00 023.094.020 \$45.00 \$30.00 023.094.020 \$45.00 \$30.00 023.094.021 \$45.00 \$30.00 023.094.025 \$45.00 \$30.00 023.094.031 \$45.00 \$30.00 023.094.033 \$45.00 \$30.00 023.094.035 \$45.00 \$30.00 023.094.035 \$45.00 \$30.00 023.094.031 \$45.00 \$30.00 023.094	023.093.033		\$30.00
023.093.037 \$45.00 \$30.00 023.093.038 \$45.00 \$30.00 023.093.039 \$45.00 \$30.00 023.093.040 \$45.00 \$30.00 023.093.040 \$45.00 \$30.00 023.094.002 \$45.00 \$30.00 023.094.005 \$45.00 \$30.00 023.094.006 \$45.00 \$30.00 023.094.008 \$45.00 \$30.00 023.094.018 \$45.00 \$30.00 023.094.018 \$45.00 \$30.00 023.094.020 \$45.00 \$30.00 023.094.020 \$45.00 \$30.00 023.094.020 \$45.00 \$30.00 023.094.021 \$45.00 \$30.00 023.094.033 \$45.00 \$30.00 023.094.035 \$45.00 \$30.00 023.094.037 \$45.00 \$30.00 023.094.039 \$45.00 \$30.00 023.094.041 \$45.00 \$30.00 023.094.041 \$45.00 \$30.00 023.095			
023.093.038 \$45.00 \$30.00 023.093.039 \$45.00 \$30.00 023.093.040 \$45.00 \$30.00 023.094.002 \$45.00 \$30.00 023.094.005 \$45.00 \$30.00 023.094.006 \$45.00 \$30.00 023.094.006 \$45.00 \$30.00 023.094.008 \$45.00 \$30.00 023.094.017 \$45.00 \$30.00 023.094.020 \$45.00 \$30.00 023.094.020 \$45.00 \$30.00 023.094.026 \$45.00 \$30.00 023.094.029 \$45.00 \$30.00 023.094.029 \$45.00 \$30.00 023.094.029 \$45.00 \$30.00 023.094.031 \$45.00 \$30.00 023.094.032 \$45.00 \$30.00 023.094.033 \$45.00 \$30.00 023.094.034 \$45.00 \$30.00 023.094.035 \$45.00 \$30.00 023.094.041 \$45.00 \$30.00 023.095			
023.093.039 \$45.00 \$30.00 023.093.040 \$45.00 \$30.00 023.094.002 \$45.00 \$30.00 023.094.005 \$45.00 \$30.00 023.094.006 \$45.00 \$30.00 023.094.006 \$45.00 \$30.00 023.094.008 \$45.00 \$30.00 023.094.017 \$45.00 \$30.00 023.094.018 \$45.00 \$30.00 023.094.020 \$45.00 \$30.00 023.094.020 \$45.00 \$30.00 023.094.021 \$45.00 \$30.00 023.094.022 \$45.00 \$30.00 023.094.033 \$45.00 \$30.00 023.094.031 \$45.00 \$30.00 023.094.037 \$45.00 \$30.00 023.094.037 \$45.00 \$30.00 023.094.037 \$45.00 \$30.00 023.094.040 \$45.00 \$30.00 023.094.041 \$45.00 \$30.00 023.095.003 \$45.00 \$30.00 023.095			
023.093.040 \$45.00 \$30.00 023.094.002 \$45.00 \$30.00 023.094.005 \$45.00 \$30.00 023.094.006 \$45.00 \$30.00 023.094.008 \$45.00 \$30.00 023.094.017 \$45.00 \$30.00 023.094.018 \$45.00 \$30.00 023.094.018 \$45.00 \$30.00 023.094.020 \$45.00 \$30.00 023.094.026 \$45.00 \$30.00 023.094.026 \$45.00 \$30.00 023.094.026 \$45.00 \$30.00 023.094.031 \$45.00 \$30.00 023.094.032 \$45.00 \$30.00 023.094.033 \$45.00 \$30.00 023.094.037 \$45.00 \$30.00 023.094.037 \$45.00 \$30.00 023.094.040 \$45.00 \$30.00 023.094.041 \$45.00 \$30.00 023.095.003 \$45.00 \$30.00 023.095.004 \$45.00 \$30.00 023.095			
023.094.002 \$45.00 \$30.00 023.094.005 \$45.00 \$30.00 023.094.006 \$45.00 \$30.00 023.094.006 \$45.00 \$30.00 023.094.008 \$45.00 \$30.00 023.094.017 \$45.00 \$30.00 023.094.018 \$45.00 \$30.00 023.094.020 \$45.00 \$30.00 023.094.026 \$45.00 \$30.00 023.094.029 \$45.00 \$30.00 023.094.029 \$45.00 \$30.00 023.094.031 \$45.00 \$30.00 023.094.033 \$45.00 \$30.00 023.094.035 \$45.00 \$30.00 023.094.037 \$45.00 \$30.00 023.094.039 \$45.00 \$30.00 023.094.041 \$45.00 \$30.00 023.094.042 \$45.00 \$30.00 023.095.003 \$45.00 \$30.00 023.095.004 \$45.00 \$30.00 023.095.016 \$45.00 \$30.00 023.095			
023.094.005 \$45.00 \$30.00 023.094.006 \$45.00 \$30.00 023.094.008 \$45.00 \$30.00 023.094.017 \$45.00 \$30.00 023.094.017 \$45.00 \$30.00 023.094.017 \$45.00 \$30.00 023.094.020 \$45.00 \$30.00 023.094.020 \$45.00 \$30.00 023.094.029 \$45.00 \$30.00 023.094.029 \$45.00 \$30.00 023.094.031 \$45.00 \$30.00 023.094.033 \$45.00 \$30.00 023.094.033 \$45.00 \$30.00 023.094.037 \$45.00 \$30.00 023.094.037 \$45.00 \$30.00 023.094.040 \$45.00 \$30.00 023.094.041 \$45.00 \$30.00 023.094.042 \$45.00 \$30.00 023.095.004 \$45.00 \$30.00 023.095.010 \$45.00 \$30.00 023.095.025 \$45.00 \$30.00 023.095			
023.094.006 \$45.00 \$30.00 023.094.008 \$45.00 \$30.00 023.094.017 \$45.00 \$30.00 023.094.017 \$45.00 \$30.00 023.094.018 \$45.00 \$30.00 023.094.020 \$45.00 \$30.00 023.094.020 \$45.00 \$30.00 023.094.020 \$45.00 \$30.00 023.094.029 \$45.00 \$30.00 023.094.031 \$45.00 \$30.00 023.094.033 \$45.00 \$30.00 023.094.035 \$45.00 \$30.00 023.094.037 \$45.00 \$30.00 023.094.039 \$45.00 \$30.00 023.094.040 \$45.00 \$30.00 023.094.041 \$45.00 \$30.00 023.095.003 \$45.00 \$30.00 023.095.004 \$45.00 \$30.00 023.095.010 \$45.00 \$30.00 023.095.025 \$45.00 \$30.00 023.095.030 \$45.00 \$30.00 023.095			
023.094.008 \$45.00 \$30.00 023.094.017 \$45.00 \$30.00 023.094.018 \$45.00 \$30.00 023.094.020 \$45.00 \$30.00 023.094.020 \$45.00 \$30.00 023.094.026 \$45.00 \$30.00 023.094.029 \$45.00 \$30.00 023.094.031 \$45.00 \$30.00 023.094.033 \$45.00 \$30.00 023.094.035 \$45.00 \$30.00 023.094.037 \$45.00 \$30.00 023.094.037 \$45.00 \$30.00 023.094.037 \$45.00 \$30.00 023.094.040 \$45.00 \$30.00 023.094.041 \$45.00 \$30.00 023.095.003 \$45.00 \$30.00 023.095.004 \$45.00 \$30.00 023.095.016 \$45.00 \$30.00 023.095.025 \$45.00 \$30.00 023.095.025 \$45.00 \$30.00 023.095.031 \$45.00 \$30.00 023.095			
023.094.017 \$45.00 \$30.00 023.094.018 \$45.00 \$30.00 023.094.020 \$45.00 \$30.00 023.094.026 \$45.00 \$30.00 023.094.029 \$45.00 \$30.00 023.094.029 \$45.00 \$30.00 023.094.031 \$45.00 \$30.00 023.094.033 \$45.00 \$30.00 023.094.035 \$45.00 \$30.00 023.094.037 \$45.00 \$30.00 023.094.039 \$45.00 \$30.00 023.094.037 \$45.00 \$30.00 023.094.039 \$45.00 \$30.00 023.094.040 \$45.00 \$30.00 023.094.041 \$45.00 \$30.00 023.095.003 \$45.00 \$30.00 023.095.004 \$45.00 \$30.00 023.095.010 \$45.00 \$30.00 023.095.025 \$45.00 \$30.00 023.095.031 \$45.00 \$30.00 023.095.031 \$45.00 \$30.00 023.095			
023.094.018 \$45.00 \$30.00 023.094.020 \$45.00 \$30.00 023.094.026 \$45.00 \$30.00 023.094.029 \$45.00 \$30.00 023.094.029 \$45.00 \$30.00 023.094.031 \$45.00 \$30.00 023.094.033 \$45.00 \$30.00 023.094.035 \$45.00 \$30.00 023.094.037 \$45.00 \$30.00 023.094.037 \$45.00 \$30.00 023.094.039 \$45.00 \$30.00 023.094.039 \$45.00 \$30.00 023.094.040 \$45.00 \$30.00 023.094.041 \$45.00 \$30.00 023.094.042 \$45.00 \$30.00 023.095.003 \$45.00 \$30.00 023.095.004 \$45.00 \$30.00 023.095.010 \$45.00 \$30.00 023.095.025 \$45.00 \$30.00 023.095.025 \$45.00 \$30.00 023.095.031 \$45.00 \$30.00 023.095			
023.094.020 \$45.00 \$30.00 023.094.026 \$45.00 \$30.00 023.094.029 \$45.00 \$30.00 023.094.031 \$45.00 \$30.00 023.094.031 \$45.00 \$30.00 023.094.033 \$45.00 \$30.00 023.094.035 \$45.00 \$30.00 023.094.037 \$45.00 \$30.00 023.094.037 \$45.00 \$30.00 023.094.037 \$45.00 \$30.00 023.094.040 \$45.00 \$30.00 023.094.041 \$45.00 \$30.00 023.094.041 \$45.00 \$30.00 023.094.042 \$45.00 \$30.00 023.095.003 \$45.00 \$30.00 023.095.004 \$45.00 \$30.00 023.095.016 \$45.00 \$30.00 023.095.025 \$45.00 \$30.00 023.095.030 \$45.00 \$30.00 023.095.031 \$45.00 \$30.00 023.095.031 \$45.00 \$30.00 023.095			
023.094.026\$45.00\$30.00023.094.029\$45.00\$30.00023.094.031\$45.00\$30.00023.094.033\$45.00\$30.00023.094.035\$45.00\$30.00023.094.037\$45.00\$30.00023.094.039\$45.00\$30.00023.094.039\$45.00\$30.00023.094.040\$45.00\$30.00023.094.041\$45.00\$30.00023.094.042\$45.00\$30.00023.095.003\$45.00\$30.00023.095.004\$45.00\$30.00023.095.016\$45.00\$30.00023.095.025\$45.00\$30.00023.095.031\$45.00\$30.00023.095.032\$45.00\$30.00023.095.034\$45.00\$30.00023.095.035\$45.00\$30.00023.095.035\$45.00\$30.00023.095.035\$45.00\$30.00023.095.035\$45.00\$30.00023.095.035\$45.00\$30.00023.095.035\$45.00\$30.00023.095.035\$45.00\$30.00023.095.035\$45.00\$30.00023.095.035\$45.00\$30.00023.095.035\$45.00\$30.00023.095.035\$45.00\$30.00023.095.035\$45.00\$30.00023.095.035\$45.00\$30.00023.095.035\$45.00\$30.00023.095.035\$45.00\$30.00023.095.035\$45.00\$30.00023.095.035\$45.	023.094.018		\$30.00
023.094.029 \$45.00 \$30.00 023.094.031 \$45.00 \$30.00 023.094.033 \$45.00 \$30.00 023.094.035 \$45.00 \$30.00 023.094.037 \$45.00 \$30.00 023.094.037 \$45.00 \$30.00 023.094.039 \$45.00 \$30.00 023.094.040 \$45.00 \$30.00 023.094.041 \$45.00 \$30.00 023.094.042 \$45.00 \$30.00 023.094.042 \$45.00 \$30.00 023.095.003 \$45.00 \$30.00 023.095.004 \$45.00 \$30.00 023.095.016 \$45.00 \$30.00 023.095.025 \$45.00 \$30.00 023.095.030 \$45.00 \$30.00 023.095.031 \$45.00 \$30.00 023.095.031 \$45.00 \$30.00 023.095.032 \$45.00 \$30.00 023.095.034 \$45.00 \$30.00 023.095.035 \$45.00 \$30.00	023.094.020	\$45.00	\$30.00
023.094.031\$45.00\$30.00023.094.033\$45.00\$30.00023.094.035\$45.00\$30.00023.094.037\$45.00\$30.00023.094.039\$45.00\$30.00023.094.040\$45.00\$30.00023.094.041\$45.00\$30.00023.094.042\$45.00\$30.00023.094.043\$45.00\$30.00023.094.044\$45.00\$30.00023.095.003\$45.00\$30.00023.095.003\$45.00\$30.00023.095.010\$45.00\$30.00023.095.016\$45.00\$30.00023.095.025\$45.00\$30.00023.095.031\$45.00\$30.00023.095.032\$45.00\$30.00023.095.034\$45.00\$30.00023.095.035\$45.00\$30.00	023.094.026	\$45.00	\$30.00
023.094.033 \$45.00 \$30.00 023.094.035 \$45.00 \$30.00 023.094.037 \$45.00 \$30.00 023.094.039 \$45.00 \$30.00 023.094.040 \$45.00 \$30.00 023.094.040 \$45.00 \$30.00 023.094.041 \$45.00 \$30.00 023.094.042 \$45.00 \$30.00 023.095.003 \$45.00 \$30.00 023.095.004 \$45.00 \$30.00 023.095.010 \$45.00 \$30.00 023.095.016 \$45.00 \$30.00 023.095.025 \$45.00 \$30.00 023.095.029 \$45.00 \$30.00 023.095.031 \$45.00 \$30.00 023.095.032 \$45.00 \$30.00 023.095.033 \$45.00 \$30.00 023.095.034 \$45.00 \$30.00 023.095.035 \$45.00 \$30.00	023.094.029	\$45.00	\$30.00
023.094.035\$45.00\$30.00023.094.037\$45.00\$30.00023.094.039\$45.00\$30.00023.094.040\$45.00\$30.00023.094.041\$45.00\$30.00023.094.042\$45.00\$30.00023.095.003\$45.00\$30.00023.095.004\$45.00\$30.00023.095.010\$445.00\$30.00023.095.016\$45.00\$30.00023.095.025\$45.00\$30.00023.095.031\$45.00\$30.00023.095.032\$45.00\$30.00023.095.033\$45.00\$30.00023.095.031\$45.00\$30.00023.095.032\$45.00\$30.00023.095.033\$45.00\$30.00023.095.034\$45.00\$30.00023.095.035\$45.00\$30.00023.095.035\$45.00\$30.00023.095.035\$45.00\$30.00023.095.035\$45.00\$30.00023.095.035\$45.00\$30.00023.095.035\$45.00\$30.00023.095.035\$45.00\$30.00023.095.035\$45.00\$30.00023.095.035\$45.00\$30.00023.095.035\$45.00\$30.00023.095.035\$45.00\$30.00023.095.035\$45.00\$30.00023.095.035\$45.00\$30.00023.095.035\$45.00\$30.00023.095.035\$45.00\$30.00023.095.035\$45.00\$30.00	023.094.031	\$45.00	\$30.00
023.094.035\$45.00\$30.00023.094.037\$45.00\$30.00023.094.039\$45.00\$30.00023.094.040\$45.00\$30.00023.094.041\$45.00\$30.00023.094.042\$45.00\$30.00023.095.003\$45.00\$30.00023.095.004\$45.00\$30.00023.095.010\$445.00\$30.00023.095.025\$45.00\$30.00023.095.025\$45.00\$30.00023.095.031\$45.00\$30.00023.095.032\$45.00\$30.00023.095.033\$45.00\$30.00023.095.031\$45.00\$30.00023.095.032\$45.00\$30.00023.095.033\$45.00\$30.00023.095.034\$45.00\$30.00023.095.035\$45.00\$30.00023.095.035\$45.00\$30.00023.095.035\$45.00\$30.00023.095.035\$45.00\$30.00023.095.035\$45.00\$30.00023.095.035\$45.00\$30.00023.095.035\$45.00\$30.00023.095.035\$45.00\$30.00023.095.035\$45.00\$30.00023.095.035\$45.00\$30.00023.095.035\$45.00\$30.00023.095.035\$45.00\$30.00023.095.035\$45.00\$30.00023.095.035\$45.00\$30.00023.095.035\$45.00\$30.00023.095.035\$45.00\$30.00	023.094.033	\$45.00	\$30.00
023.094.037\$45.00\$30.00023.094.039\$45.00\$30.00023.094.040\$45.00\$30.00023.094.041\$45.00\$30.00023.094.042\$45.00\$30.00023.095.003\$45.00\$30.00023.095.004\$45.00\$30.00023.095.016\$45.00\$30.00023.095.025\$45.00\$30.00023.095.029\$45.00\$30.00023.095.031\$45.00\$30.00023.095.032\$45.00\$30.00023.095.033\$45.00\$30.00023.095.031\$45.00\$30.00023.095.032\$45.00\$30.00023.095.034\$45.00\$30.00023.095.035\$45.00\$30.00023.095.035\$45.00\$30.00023.095.035\$45.00\$30.00023.095.035\$45.00\$30.00023.095.035\$45.00\$30.00023.095.035\$45.00\$30.00023.095.035\$45.00\$30.00023.095.035\$45.00\$30.00023.095.035\$45.00\$30.00023.095.035\$45.00\$30.00023.095.035\$45.00\$30.00023.095.035\$45.00\$30.00023.095.035\$45.00\$30.00023.095.035\$45.00\$30.00023.095.035\$45.00\$30.00023.095.035\$45.00\$30.00			
023.094.039\$45.00\$30.00023.094.040\$45.00\$30.00023.094.041\$45.00\$30.00023.094.042\$45.00\$30.00023.095.003\$45.00\$30.00023.095.004\$45.00\$30.00023.095.016\$45.00\$30.00023.095.025\$45.00\$30.00023.095.029\$45.00\$30.00023.095.031\$45.00\$30.00023.095.032\$45.00\$30.00023.095.033\$45.00\$30.00023.095.034\$45.00\$30.00023.095.035\$45.00\$30.00023.095.035\$45.00\$30.00023.095.035\$45.00\$30.00023.095.035\$45.00\$30.00023.095.035\$45.00\$30.00023.095.035\$45.00\$30.00023.095.035\$45.00\$30.00023.095.035\$45.00\$30.00023.095.035\$45.00\$30.00023.095.035\$45.00\$30.00023.095.035\$45.00\$30.00023.095.035\$45.00\$30.00023.095.035\$45.00\$30.00023.095.035\$45.00\$30.00023.095.035\$45.00\$30.00023.095.035\$45.00\$30.00023.095.035\$45.00\$30.00023.095.035\$45.00\$30.00			
023.094.040\$45.00\$30.00023.094.041\$45.00\$30.00023.094.042\$45.00\$30.00023.095.003\$45.00\$30.00023.095.004\$45.00\$30.00023.095.010\$45.00\$30.00023.095.016\$45.00\$30.00023.095.025\$45.00\$30.00023.095.029\$45.00\$30.00023.095.031\$45.00\$30.00023.095.032\$45.00\$30.00023.095.034\$45.00\$30.00023.095.035\$45.00\$30.00023.095.035\$45.00\$30.00023.095.035\$45.00\$30.00023.095.035\$45.00\$30.00			
023.094.041 \$45.00 \$30.00 023.094.042 \$45.00 \$30.00 023.095.003 \$45.00 \$30.00 023.095.004 \$45.00 \$30.00 023.095.010 \$45.00 \$30.00 023.095.010 \$45.00 \$30.00 023.095.016 \$45.00 \$30.00 023.095.025 \$45.00 \$30.00 023.095.029 \$45.00 \$30.00 023.095.030 \$45.00 \$30.00 023.095.031 \$45.00 \$30.00 023.095.032 \$45.00 \$30.00 023.095.031 \$45.00 \$30.00 023.095.032 \$45.00 \$30.00 023.095.034 \$45.00 \$30.00 023.095.035 \$45.00 \$30.00			
023.094.042\$45.00\$30.00023.095.003\$45.00\$30.00023.095.004\$45.00\$30.00023.095.010\$45.00\$30.00023.095.016\$45.00\$30.00023.095.025\$45.00\$30.00023.095.029\$45.00\$30.00023.095.030\$45.00\$30.00023.095.031\$45.00\$30.00023.095.032\$45.00\$30.00023.095.034\$45.00\$30.00023.095.035\$45.00\$30.00			
023.095.003\$45.00\$30.00023.095.004\$45.00\$30.00023.095.010\$45.00\$30.00023.095.016\$45.00\$30.00023.095.025\$45.00\$30.00023.095.029\$45.00\$30.00023.095.031\$45.00\$30.00023.095.032\$45.00\$30.00023.095.033\$45.00\$30.00023.095.034\$45.00\$30.00023.095.035\$45.00\$30.00			
023.095.004 \$45.00 \$30.00 023.095.010 \$45.00 \$30.00 023.095.016 \$45.00 \$30.00 023.095.025 \$45.00 \$30.00 023.095.029 \$45.00 \$30.00 023.095.030 \$45.00 \$30.00 023.095.031 \$45.00 \$30.00 023.095.032 \$45.00 \$30.00 023.095.034 \$45.00 \$30.00 023.095.035 \$45.00 \$30.00			
023.095.010\$45.00\$30.00023.095.016\$45.00\$30.00023.095.025\$45.00\$30.00023.095.029\$45.00\$30.00023.095.030\$45.00\$30.00023.095.031\$45.00\$30.00023.095.032\$45.00\$30.00023.095.034\$45.00\$30.00023.095.035\$45.00\$30.00			
023.095.016\$45.00\$30.00023.095.025\$45.00\$30.00023.095.029\$45.00\$30.00023.095.030\$45.00\$30.00023.095.031\$45.00\$30.00023.095.032\$45.00\$30.00023.095.034\$45.00\$30.00023.095.035\$45.00\$30.00			
023.095.025 \$45.00 \$30.00 023.095.029 \$45.00 \$30.00 023.095.030 \$45.00 \$30.00 023.095.031 \$45.00 \$30.00 023.095.032 \$45.00 \$30.00 023.095.034 \$45.00 \$30.00 023.095.035 \$45.00 \$30.00			
023.095.029\$45.00\$30.00023.095.030\$45.00\$30.00023.095.031\$45.00\$30.00023.095.032\$45.00\$30.00023.095.034\$45.00\$30.00023.095.035\$45.00\$30.00	023.095.016		
023.095.030 \$45.00 \$30.00 023.095.031 \$45.00 \$30.00 023.095.032 \$45.00 \$30.00 023.095.034 \$45.00 \$30.00 023.095.035 \$45.00 \$30.00	023.095.025	\$45.00	\$30.00
023.095.031 \$45.00 \$30.00 023.095.032 \$45.00 \$30.00 023.095.034 \$45.00 \$30.00 023.095.035 \$45.00 \$30.00	023.095.029	\$45.00	\$30.00
023.095.032 \$45.00 \$30.00 023.095.034 \$45.00 \$30.00 023.095.035 \$45.00 \$30.00	023.095.030	\$45.00	\$30.00
023.095.032 \$45.00 \$30.00 023.095.034 \$45.00 \$30.00 023.095.035 \$45.00 \$30.00	023.095.031	\$45.00	\$30.00
023.095.034 \$45.00 \$30.00 023.095.035 \$45.00 \$30.00			
023.095.035 \$45.00 \$30.00			
\$20,00 \$30,00 \$20,00			
023.095.038 \$45.00 \$30.00			

Parcel	Water Available	Wastewater Available
023.095.039	\$45.00	\$30.00
023.095.040	\$45.00	\$30.00
023.095.041	\$45.00	\$30.00
023.096.019	\$45.00	\$30.00
023.096.025	\$45.00	\$30.00
023.096.028	\$45.00	\$30.00
023.096.031	\$45.00	\$30.00
023.096.032	\$45.00	\$30.00
023.096.034	\$45.00	\$30.00
023.096.036	\$45.00	\$30.00
023.096.037	\$45.00	\$30.00
023.096.047	\$45.00	\$30.00
023.096.048	\$45.00	\$30.00
023.101.017	\$45.00	\$30.00
023.101.018	\$45.00	\$30.00
023.101.031	\$45.00	\$30.00
023.101.033	\$45.00	\$30.00
023.101.035	\$45.00	\$30.00
023.101.038	\$45.00	\$30.00
023.101.040	\$45.00	\$30.00
023.101.042	\$45.00	\$30.00
023.101.043	\$45.00	\$30.00
023.101.045	\$45.00	\$30.00
023.102.003	\$45.00	\$30.00
023.102.004	\$45.00	\$30.00
023.102.010	\$45.00	\$30.00
023.102.011	\$45.00	\$30.00
023.102.019	\$45.00	\$30.00
023.102.020	\$45.00	\$30.00
023.102.021	\$45.00	\$30.00
023.102.022	\$45.00	\$30.00
023.102.025	\$45.00	\$30.00
023.103.005	\$45.00	\$30.00
023.103.006	\$45.00	\$30.00
023.103.009	\$45.00	\$30.00
023.103.013	\$45.00	\$30.00
	\$45.00	
023.103.015		\$30.00
023.103.016	\$45.00	\$30.00
023.104.001	\$45.00	\$30.00
023.104.005	\$45.00	\$30.00
023.104.006	\$45.00	\$30.00
023.104.008	\$45.00	\$30.00
023.104.018	\$45.00	\$30.00
023.104.019	\$45.00	\$30.00
023.105.005	\$45.00	\$30.00
023.105.006	\$45.00	\$30.00
023.105.008	\$45.00	\$30.00
023.105.009	\$45.00	\$30.00
023.105.012	\$45.00	\$30.00
023.105.013	\$45.00	\$30.00
023.105.014	\$45.00	\$30.00
023.105.020	\$45.00	\$30.00
023.105.022	\$45.00	\$30.00
023.105.022	\$45.00	\$30.00
023.105.024	\$45.00	\$30.00
023.105.028	\$45.00	\$30.00
023.106.005	\$45.00	\$30.00

Parcel	Water Available	Wastewater Available
023.106.011	\$45.00	\$30.00
023.106.020	\$45.00	\$30.00
023.106.021	\$45.00	\$30.00
023.106.023	\$45.00	\$30.00
023.106.024	\$45.00	\$30.00
023.106.025	\$45.00	\$30.00
023.107.009	\$45.00	\$30.00
023.107.026	\$45.00	\$30.00
023.107.028	\$45.00	\$30.00
023.111.004	\$45.00	\$30.00
023.111.008	\$45.00	\$30.00
023.111.012	\$45.00	\$30.00
023.111.018	\$45.00	\$30.00
023.111.023	\$45.00	\$30.00
023.111.025	\$45.00	\$30.00
023.111.027	\$45.00	\$30.00
023.111.033	\$45.00	\$30.00
023.111.034	\$45.00	\$30.00
023.112.004	\$45.00	\$30.00
023.112.007	\$45.00	\$30.00
023.112.008	\$45.00	\$30.00
023.112.009	\$45.00	\$30.00
023.112.010	\$45.00	\$30.00
023.112.012	\$45.00	\$30.00
023.112.016	\$45.00	\$30.00
023.112.020	\$45.00	\$30.00
023.112.024	\$45.00	\$30.00
023.112.028	\$45.00	\$30.00
023.112.030	\$45.00	\$30.00
023.112.031	\$45.00	\$30.00
023.112.032	\$45.00	\$30.00
023.112.033	\$45.00	\$30.00
023.113.004	\$45.00	\$30.00
023.113.013	\$45.00	\$30.00
023.113.014	\$45.00	\$30.00
023.113.020	\$45.00	\$30.00
023.113.021	\$45.00	\$30.00
023.113.026	\$45.00	\$30.00
023.113.020	\$45.00	\$30.00
023.113.028	\$45.00	\$30.00
023.113.029	\$45.00	\$30.00
023.113.030	\$45.00	\$30.00
023.113.032	\$45.00	\$30.00
023.113.033	\$45.00	\$30.00
023.114.002	\$45.00	\$30.00
023.114.005	\$45.00	\$30.00
023.114.006	\$45.00	\$30.00
023.114.010	\$45.00	\$30.00
023.114.016	\$45.00	\$30.00
023.114.018	\$45.00	\$30.00
023.114.024	\$45.00	\$30.00
023.114.032	\$45.00	\$30.00
023.114.033	\$45.00	\$30.00
023.114.035	\$45.00	\$30.00
023.115.004	\$45.00	\$30.00
023.115.021	\$45.00	\$30.00
023.115.022	\$45.00	\$30.00
023.113.022	Ş45.UU	ŞSU.UU

Parcel	Water Available	Wastewater Available
023.115.026	\$45.00	\$30.00
023.115.028	\$45.00	\$30.00
023.116.007	\$45.00	\$30.00
023.116.031	\$45.00	\$30.00
023.117.003	\$45.00	\$30.00
023.117.005	\$45.00	\$30.00
023.117.013	\$45.00	\$30.00
023.118.010	\$45.00	\$30.00
023.118.026	\$45.00	\$30.00
023.118.027	\$45.00	\$30.00
023.118.029	\$45.00	\$30.00
023.118.030	\$45.00	\$30.00
023.119.009	\$45.00	\$30.00
023.119.003	\$45.00	\$30.00
	\$45.00	\$30.00
023.119.021		
023.119.028	\$45.00	\$30.00
023.119.029	\$45.00	\$30.00
023.119.030	\$45.00	\$30.00
023.119.031	\$45.00	\$30.00
023.119.032	\$45.00	\$30.00
023.121.008	\$45.00	\$30.00
023.121.010	\$45.00	\$30.00
023.121.011	\$45.00	\$30.00
023.121.014	\$45.00	\$30.00
023.121.015	\$45.00	\$30.00
023.121.017	\$45.00	\$30.00
023.121.018	\$45.00	\$30.00
023.121.019	\$45.00	\$30.00
023.121.020	\$45.00	\$30.00
023.121.021	\$45.00	\$30.00
023.121.022	\$45.00	\$30.00
023.121.023	\$45.00	\$30.00
023.121.025	\$45.00	\$30.00
023.121.029	\$45.00	\$30.00
023.121.030	\$45.00	\$30.00
023.122.002	\$45.00	\$30.00
023.122.005	\$45.00	\$30.00
023.122.006	\$45.00	\$30.00
023.122.008	\$45.00	\$30.00
023.122.003	\$45.00	\$30.00
023.122.011	\$45.00	\$30.00
023.122.012	\$45.00	\$30.00
023.122.015	\$45.00	\$30.00
023.122.017	\$45.00	\$30.00
023.122.018	\$45.00	\$30.00
023.122.019	\$45.00	\$30.00
023.122.020	\$45.00	\$30.00
023.122.022	\$45.00	\$30.00
023.122.023	\$45.00	\$30.00
023.122.024	\$45.00	\$30.00
023.122.025	\$45.00	\$30.00
023.122.028	\$45.00	\$30.00
023.131.013	\$45.00	\$30.00
023.131.014	\$45.00	\$30.00
023.131.017	\$45.00	\$30.00
023.131.021	\$45.00	\$30.00
023.132.003	\$45.00	\$30.00

Parcel	Water Available	Wastewater Available
023.132.004	\$45.00	\$30.00
023.132.005	\$45.00	\$30.00
023.132.011	\$45.00	\$30.00
023.132.013	\$45.00	\$30.00
023.132.015	\$45.00	\$30.00
023.133.001	\$45.00	\$30.00
023.133.004	\$45.00	\$30.00
023.133.006	\$45.00	\$30.00
023.133.010	\$45.00	\$30.00
023.133.013	\$45.00	\$30.00
023.133.014	\$45.00	\$30.00
023.133.015	\$45.00	\$30.00
023.133.018	\$45.00	\$30.00
023.133.019	\$45.00	\$30.00
	\$45.00	
023.133.020		\$30.00
023.133.021	\$45.00	\$30.00
023.133.022	\$45.00	\$30.00
023.134.004	\$45.00	\$30.00
023.141.001	\$45.00	\$30.00
023.141.005	\$45.00	\$30.00
023.141.008	\$45.00	\$30.00
023.141.024	\$45.00	\$30.00
023.141.026	\$45.00	\$30.00
023.141.027	\$45.00	\$30.00
023.141.029	\$45.00	\$30.00
023.141.031	\$45.00	\$30.00
023.141.034	\$45.00	\$30.00
023.141.037	\$45.00	\$30.00
023.141.039	\$45.00	\$30.00
023.141.043	\$45.00	\$30.00
023.142.003	\$45.00	\$30.00
023.142.005	\$45.00	\$30.00
023.142.005	\$45.00	\$30.00
023.142.007	\$45.00	\$30.00
023.142.010	\$45.00	\$30.00
023.142.012	\$45.00	\$30.00
023.142.019	\$45.00	\$30.00
023.142.020	\$45.00	\$30.00
023.142.025	\$45.00	\$30.00
023.142.031	\$45.00	\$30.00
023.142.032	\$45.00	\$30.00
023.142.033	\$45.00	\$30.00
023.143.007	\$45.00	\$30.00
023.143.009	\$45.00	\$30.00
023.143.010	\$45.00	\$30.00
023.143.017	\$45.00	\$30.00
023.143.021	\$45.00	\$30.00
023.143.027	\$45.00	\$30.00
023.143.027	\$45.00	\$30.00
023.143.028	\$45.00	\$30.00
023.143.033	\$45.00	\$30.00
023.143.034	\$45.00	\$30.00
023.143.035	\$45.00	\$30.00
023.143.038	\$45.00	\$30.00
023.143.040	\$45.00	\$30.00
023.151.003	\$45.00	\$30.00
023.151.005	\$45.00	\$30.00

Parcel	Water Available	Wastewater Available
023.151.008	\$45.00	\$30.00
023.151.009	\$45.00	\$30.00
023.151.014	\$45.00	\$30.00
023.151.021	\$45.00	\$30.00
023.151.024	\$45.00	\$30.00
023.151.027	\$45.00	\$30.00
023.151.028	\$45.00	\$30.00
023.151.037	\$45.00	\$30.00
023.151.038	\$45.00	\$30.00
023.151.042	\$45.00	\$30.00
023.151.049	\$45.00	\$30.00
023.151.050	\$45.00	\$30.00
023.151.054	\$45.00	\$30.00
023.151.054	\$45.00	\$30.00
023.161.002	\$45.00	\$30.00
023.161.019	\$45.00	\$30.00
023.161.021	\$45.00	\$30.00
023.161.025	\$45.00	\$30.00
023.161.029	\$45.00	\$30.00
023.161.030	\$45.00	\$30.00
023.161.035	\$45.00	\$30.00
023.161.038	\$45.00	\$30.00
023.161.039	\$45.00	\$30.00
023.161.040	\$45.00	\$30.00
023.161.041	\$45.00	\$30.00
023.161.042	\$45.00	\$30.00
023.161.043	\$45.00	\$30.00
023.161.049	\$45.00	\$30.00
023.161.050	\$45.00	\$30.00
023.162.005	\$45.00	\$30.00
023.162.009	\$45.00	\$30.00
023.162.005	\$45.00	\$30.00
023.162.012	\$45.00	\$30.00
	\$45.00	
023.162.022	-	\$30.00
023.162.024	\$45.00	\$30.00
023.162.025	\$45.00	\$30.00
023.162.026	\$45.00	\$30.00
023.163.002	\$45.00	\$30.00
023.163.014	\$45.00	\$30.00
023.163.018	\$45.00	\$30.00
023.163.019	\$45.00	\$30.00
023.163.025	\$45.00	\$30.00
023.163.026	\$45.00	\$30.00
023.163.032	\$45.00	\$30.00
023.163.035	\$45.00	\$30.00
023.171.010	\$45.00	\$30.00
023.171.011	\$45.00	\$30.00
023.171.019	\$45.00	\$30.00
023.171.021	\$45.00	\$30.00
023.171.022	\$45.00	\$30.00
023.171.022	\$45.00	\$30.00
023.171.023		
	\$45.00	\$30.00
023.171.026	\$45.00	\$30.00
023.171.031	\$45.00	\$30.00
023.171.032	\$45.00	\$30.00
023.171.033	\$45.00	\$30.00
023.171.037	\$45.00	\$30.00

Parcel	Water Available	Wastewater Available
023.172.008	\$45.00	\$30.00
023.172.016	\$45.00	\$30.00
023.172.017	\$45.00	\$30.00
023.172.020	\$45.00	\$30.00
023.172.038	\$45.00	\$30.00
023.172.041	\$45.00	\$30.00
023.172.044	\$45.00	\$30.00
023.172.046	\$45.00	\$30.00
023.172.048	\$45.00	\$30.00
023.172.049	\$45.00	\$30.00
023.172.050	\$45.00	\$30.00
023.172.054	\$45.00	\$30.00
023.172.056	\$45.00	\$30.00
023.172.057	\$45.00	\$30.00
023.181.004	\$45.00	\$30.00
023.181.004	\$45.00	\$30.00
023.181.015	\$45.00	\$30.00
023.181.018	\$45.00	\$30.00
023.181.025	\$45.00	\$30.00
023.181.027	\$45.00	\$30.00
023.181.030	\$45.00	\$30.00
023.181.035	\$45.00	\$30.00
023.181.036	\$45.00	\$30.00
023.181.039	\$45.00	\$30.00
023.182.002	\$45.00	\$30.00
023.182.008	\$45.00	\$30.00
023.182.029	\$45.00	\$30.00
023.182.031	\$45.00	\$30.00
023.182.035	\$45.00	\$30.00
023.182.041	\$45.00	\$30.00
023.182.045	\$45.00	\$30.00
023.182.046	\$45.00	\$30.00
023.182.047	\$45.00	\$30.00
023.182.048	\$45.00	\$30.00
023.191.007	\$45.00	\$30.00
023.191.010	\$45.00	\$30.00
023.191.012	\$45.00	\$30.00
023.191.016	\$45.00	\$30.00
023.191.017	\$45.00	\$30.00
023.191.020	\$45.00	\$30.00
023.191.023	\$45.00	\$30.00
023.191.025	\$45.00	\$30.00
023.191.027	\$45.00	\$30.00
023.191.028	\$45.00	\$30.00
023.191.032	\$45.00	\$30.00
023.191.033	\$45.00	\$30.00
023.192.007	\$45.00	\$30.00
023.192.009	\$45.00	\$30.00
023.192.009	\$45.00	\$30.00
023.192.014	\$45.00	\$30.00
023.192.017	\$45.00	\$30.00
023.192.018	\$45.00	\$30.00
023.192.019	\$45.00	\$30.00
023.192.022	\$45.00	\$30.00
023.192.031	\$45.00	\$30.00
023.192.033 023.192.038	\$45.00 \$45.00	\$30.00 \$30.00

Parcel	Water Available	Wastewater Available
023.192.039	\$45.00	\$30.00
023.192.040	\$45.00	\$30.00
023.201.055	\$45.00	\$30.00
023.201.056	\$45.00	\$30.00
023.202.035	\$45.00	\$30.00
023.202.053	\$45.00	\$30.00
023.202.057	\$45.00	\$30.00
023.202.058	\$45.00	\$30.00
023.202.059	\$45.00	\$30.00
023.202.063	\$45.00	\$30.00
023.202.064	\$45.00	\$30.00
023.202.070	\$45.00	\$30.00
023.202.072	\$45.00	\$30.00
023.202.073	\$45.00	\$30.00
023.202.074	\$45.00	\$30.00
023.203.014	\$45.00	\$30.00
023.203.014	\$45.00	\$30.00
023.203.010	\$45.00	\$30.00
023.203.022	\$45.00	\$30.00
023.203.032	\$45.00 \$45.00	\$30.00
023.203.033		\$30.00
023.203.034	\$45.00	\$30.00
023.203.035	\$45.00	\$30.00
023.203.036	\$45.00	\$30.00
023.203.037	\$45.00	\$30.00
023.203.038	\$45.00	\$30.00
023.204.010	\$45.00	\$30.00
023.204.021	\$45.00	\$30.00
023.204.023	\$45.00	\$30.00
023.204.025	\$45.00	\$30.00
023.204.040	\$45.00	\$30.00
023.204.042	\$45.00	\$30.00
023.204.049	\$45.00	\$30.00
023.204.059	\$45.00	\$30.00
023.204.064	\$45.00	\$30.00
023.204.067	\$45.00	\$30.00
023.204.069	\$45.00	\$30.00
023.204.071	\$45.00	\$30.00
023.204.073	\$45.00	\$30.00
023.204.077	\$45.00	\$30.00
023.204.082	\$45.00	\$30.00
023.204.083	\$45.00	\$30.00
023.204.084	\$45.00	\$30.00
023.204.086	\$45.00	\$30.00
023.204.087	\$45.00	\$30.00
023.205.001	\$45.00	\$30.00
023.205.001	\$45.00	\$30.00
023.205.003		
023.205.006	\$45.00	\$30.00
	\$45.00	\$30.00
023.205.013	\$45.00	\$30.00
023.205.018	\$45.00	\$30.00
023.205.026	\$45.00	\$30.00
023.205.041	\$45.00	\$30.00
023.205.042	\$45.00	\$30.00
023.205.044	\$45.00	\$30.00
023.205.045	\$45.00	\$30.00
023.205.047	\$45.00	\$30.00

Parcel	Water Available	Wastewater Available
023.205.048	\$45.00	\$30.00
023.205.051	\$45.00	\$30.00
023.205.053	\$45.00	\$30.00
023.205.061	\$45.00	\$30.00
023.205.062	\$45.00	\$30.00
023.205.063	\$45.00	\$30.00
023.205.064	\$45.00	\$30.00
023.205.065	\$45.00	\$30.00
023.205.066	\$45.00	\$30.00
023.206.003	\$45.00	\$30.00
023.206.013	\$45.00	\$30.00
023.206.017	\$45.00	\$30.00
023.206.018	\$45.00	\$30.00
023.206.019	\$45.00	\$30.00
023.206.029	\$45.00	\$30.00
023.206.034	\$45.00	\$30.00
023.206.035	\$45.00	\$30.00
023.206.044	\$45.00	\$30.00
023.206.046	\$45.00	\$30.00
023.206.047	\$45.00	\$30.00
023.206.048	\$45.00	\$30.00
023.206.049	\$45.00	\$30.00
023.206.050	\$45.00	\$30.00
023.207.007	\$45.00	\$30.00
023.207.009	\$45.00	\$30.00
023.207.016	\$45.00	\$30.00
023.207.020	\$45.00	\$30.00
023.207.023	\$45.00	\$30.00
023.207.024	\$45.00	\$30.00
023.207.024	\$45.00	\$30.00
023.207.020	\$45.00	\$30.00
023.207.029	\$45.00	
		\$30.00
023.207.031	\$45.00	\$30.00
023.211.007	\$45.00	\$30.00
023.211.051	\$45.00	\$30.00
023.211.055	\$45.00	\$30.00
023.211.056	\$45.00	\$30.00
023.211.062	\$45.00	\$30.00
023.211.066	\$45.00	\$30.00
023.211.068	\$45.00	\$30.00
023.213.018	\$45.00	\$30.00
023.213.026	\$45.00	\$30.00
023.213.030	\$45.00	\$30.00
023.213.035	\$45.00	\$30.00
023.213.043	\$45.00	\$30.00
023.213.047	\$45.00	\$30.00
023.213.049	\$45.00	\$30.00
023.213.052	\$45.00	\$30.00
023.213.052	\$45.00	\$30.00
023.214.003	\$45.00	\$30.00
023.214.008	\$45.00	\$30.00
023.214.043	\$45.00	\$30.00
023.214.051	\$45.00	\$30.00
023.214.052	\$45.00	\$30.00
023.215.009	\$45.00	\$30.00
023.215.014	\$45.00	\$30.00
023.215.025	\$45.00	\$30.00

Parcel	Water Available	Wastewater Available
023.215.026	\$45.00	\$30.00
023.215.027	\$45.00	\$30.00
023.215.028	\$45.00	\$30.00
023.215.031	\$45.00	\$30.00
023.215.033	\$45.00	\$30.00
023.215.037	\$45.00	\$30.00
023.215.039	\$45.00	\$30.00
023.215.040	\$45.00	\$30.00
023.215.046	\$45.00	\$30.00
023.215.052	\$45.00	\$30.00
023.215.053	\$45.00	\$30.00
023.215.056	\$45.00	\$30.00
023.215.060	\$45.00	\$30.00
023.215.060	\$45.00	\$30.00
023.215.064	\$45.00	\$30.00
023.215.068	\$45.00	\$30.00
023.215.069	\$45.00	\$30.00
023.215.071	\$45.00	\$30.00
023.215.072	\$45.00	\$30.00
023.221.051	\$45.00	\$30.00
023.221.060	\$45.00	\$30.00
023.222.015	\$45.00	\$30.00
023.222.030	\$45.00	\$30.00
023.222.049	\$45.00	\$30.00
023.222.050	\$45.00	\$30.00
023.222.055	\$45.00	\$30.00
023.222.057	\$45.00	\$30.00
023.222.061	\$45.00	\$30.00
023.222.063	\$45.00	\$30.00
023.223.002	\$45.00	\$30.00
023.223.018	\$45.00	\$30.00
023.223.019	\$45.00	\$30.00
023.223.023	\$45.00	\$30.00
023.223.030	\$45.00	\$30.00
023.223.032	\$45.00	\$30.00
023.223.034	\$45.00	\$30.00
023.223.034	\$45.00	\$30.00
023.223.036	\$45.00	\$30.00
023.233.065	\$45.00	\$30.00
023.233.071	\$45.00	\$30.00
023.233.072	\$45.00	\$30.00
023.233.078	\$45.00	\$30.00
023.235.001	\$45.00	\$30.00
023.235.003	\$45.00	\$30.00
023.235.004	\$45.00	\$30.00
023.235.005	\$45.00	\$30.00
023.235.006	\$45.00	\$30.00
023.235.007	\$45.00	\$30.00
023.235.011	\$45.00	\$30.00
023.235.018	\$45.00	\$30.00
023.235.019	\$45.00	\$30.00
023.235.020	\$45.00	\$30.00
023.235.021	\$45.00	\$30.00
023.235.023	\$45.00	\$30.00
023.235.028	\$45.00	\$30.00
023.235.028	\$45.00	\$30.00
023.235.035	\$45.00	\$30.00
023.233.037	Ş43.UU	Ş50.00

Parcel	Water Available	Wastewater Available
023.235.040	\$45.00	\$30.00
023.235.041	\$45.00	\$30.00
023.235.042	\$45.00	\$30.00
023.235.043	\$45.00	\$30.00
023.235.046	\$45.00	\$30.00
023.243.002	\$45.00	\$30.00
023.243.009	\$45.00	\$30.00
023.243.023	\$45.00	\$30.00
023.243.027	\$45.00	\$30.00
023.243.031	\$45.00	\$30.00
023.243.042	\$45.00	\$30.00
023.243.043	\$45.00	\$30.00
023.243.044	\$45.00	\$30.00
023.244.003	\$45.00	\$30.00
023.244.004	\$45.00	\$30.00
023.244.007	\$45.00	\$30.00
023.251.003	\$45.00	\$30.00
023.251.003	\$45.00	\$30.00
023.251.004	\$45.00	\$30.00
	\$45.00	\$30.00
023.251.022	-	
023.251.040	\$45.00	\$30.00
023.251.042	\$45.00	\$30.00
023.251.050	\$45.00	\$30.00
023.251.052	\$45.00	\$30.00
023.251.057	\$45.00	\$30.00
023.251.060	\$45.00	\$30.00
023.251.061	\$45.00	\$30.00
023.251.062	\$45.00	\$30.00
023.253.011	\$45.00	\$30.00
023.253.012	\$45.00	\$30.00
023.253.015	\$45.00	\$30.00
023.253.016	\$45.00	\$30.00
023.261.004	\$45.00	\$30.00
023.261.008	\$45.00	\$30.00
023.261.009	\$45.00	\$30.00
023.261.010	\$45.00	\$30.00
023.261.013	\$45.00	\$30.00
023.261.017	\$45.00	\$30.00
023.261.018	\$45.00	\$30.00
023.261.022	\$45.00	\$30.00
023.261.027	\$45.00	\$30.00
023.261.029	\$45.00	\$30.00
023.261.036	\$45.00	\$30.00
023.261.037	\$45.00	\$30.00
023.261.037	\$45.00	\$30.00
023.261.038	\$45.00	\$30.00
023.261.041	\$45.00	\$30.00
023.261.042	\$45.00	\$30.00
023.271.009	\$45.00	\$30.00
023.271.012	\$45.00	\$30.00
023.271.016	\$45.00	\$30.00
023.271.056	\$45.00	\$30.00
023.271.057	\$45.00	\$30.00
023.272.004	\$45.00	\$30.00
023.272.011	\$45.00	\$30.00
023.272.020	\$45.00	\$30.00
023.272.024	\$45.00	\$30.00

Parcel	Water Available	Wastewater Available
023.272.027	\$45.00	\$30.00
023.272.030	\$45.00	\$30.00
023.272.036	\$45.00	\$30.00
023.272.040	\$45.00	\$30.00
023.272.041	\$45.00	\$30.00
023.272.043	\$45.00	\$30.00
023.272.044	\$45.00	\$30.00
023.272.045	\$45.00	\$30.00
023.281.002	\$45.00	\$30.00
023.281.023	\$45.00	\$30.00
023.281.025	\$45.00	\$30.00
023.281.028	\$45.00	\$30.00
023.281.030	\$45.00	\$30.00
023.281.030	\$45.00	\$30.00
023.281.031	\$45.00	\$30.00
	\$45.00	\$30.00
023.281.037		
023.281.041	\$45.00	\$30.00
023.282.063	\$45.00	\$30.00
023.282.066	\$45.00	\$30.00
023.282.067	\$45.00	\$30.00
023.282.074	\$45.00	\$30.00
023.282.075	\$45.00	\$30.00
023.291.004	\$45.00	\$30.00
023.291.013	\$45.00	\$30.00
023.291.015	\$45.00	\$30.00
023.291.019	\$45.00	\$30.00
023.291.043	\$45.00	\$30.00
023.291.044	\$45.00	\$30.00
023.291.047	\$45.00	\$30.00
023.291.048	\$45.00	\$30.00
023.291.049	\$45.00	\$30.00
023.291.050	\$45.00	\$30.00
023.291.051	\$45.00	\$30.00
023.291.055	\$45.00	\$30.00
023.291.056	\$45.00	\$30.00
023.291.058	\$45.00	\$30.00
023.291.060	\$45.00	\$30.00
023.291.061	\$45.00	\$30.00
023.291.067	\$45.00	\$30.00
023.291.068	\$45.00	\$30.00
023.292.004	\$45.00	\$30.00
023.292.008	\$45.00	\$30.00
023.292.009	\$45.00	\$30.00
023.292.017	\$45.00	\$30.00
023.292.023	\$45.00	\$30.00
023.292.025	\$45.00	\$30.00
023.292.033	\$45.00	\$30.00
023.292.035	\$45.00	\$30.00
023.292.041	\$45.00	\$30.00
023.292.046	\$45.00	\$30.00
023.292.048	\$45.00	\$30.00
023.292.049	\$45.00	\$30.00
023.292.053	\$45.00	\$30.00
023.292.054	\$45.00	\$30.00
023.292.055	\$45.00	\$30.00
023.292.056	\$45.00	\$30.00
023.292.060	\$45.00	\$30.00
-10-10-10-000	÷	400100

Parcel	Water Available	Wastewater Available
023.292.061	\$45.00	\$30.00
023.293.014	\$45.00	\$30.00
023.293.015	\$45.00	\$30.00
023.293.032	\$45.00	\$30.00
023.293.036	\$45.00	\$30.00
023.293.038	\$45.00	\$30.00
023.293.042	\$45.00	\$30.00
023.293.044	\$45.00	\$30.00
023.293.046	\$45.00	\$30.00
023.293.047	\$45.00	\$30.00
023.293.048	\$45.00	\$30.00
023.293.053	\$45.00	\$30.00
023.293.054	\$45.00	\$30.00
023.293.054	\$45.00	\$30.00
	-	
023.293.057	\$45.00	\$30.00
023.301.009	\$45.00	\$30.00
023.301.010	\$45.00	\$30.00
023.301.012	\$45.00	\$30.00
023.301.014	\$45.00	\$30.00
023.301.020	\$45.00	\$30.00
023.301.022	\$45.00	\$30.00
023.302.016	\$45.00	\$30.00
023.302.017	\$45.00	\$30.00
023.302.022	\$45.00	\$30.00
023.302.023	\$45.00	\$30.00
023.302.027	\$45.00	\$30.00
023.302.031	\$45.00	\$30.00
023.302.032	\$45.00	\$30.00
023.302.036	\$45.00	\$30.00
023.302.041	\$45.00	\$30.00
023.302.041	\$45.00	\$30.00
023.303.005	\$45.00	\$30.00
023.303.012	\$45.00	\$30.00
023.303.013	\$45.00	\$30.00
023.303.032	\$45.00	\$30.00
023.303.036	\$45.00	\$30.00
023.303.037	\$45.00	\$30.00
023.303.039	\$45.00	\$30.00
023.303.043	\$45.00	\$30.00
023.303.049	\$45.00	\$30.00
023.303.050	\$45.00	\$30.00
023.303.051	\$45.00	\$30.00
023.303.052	\$45.00	\$30.00
023.303.053	\$45.00	\$30.00
023.303.054	\$45.00	\$30.00
023.303.055	\$45.00	\$30.00
023.303.056	\$45.00	\$30.00
023.303.058	\$45.00	\$30.00
023.303.059	\$45.00	\$30.00
023.311.005	\$45.00	\$30.00
023.311.010	\$45.00	\$30.00
023.311.013	\$45.00	\$30.00
023.311.014	\$45.00	\$30.00
023.311.020	\$45.00	\$30.00
023.311.025	\$45.00	\$30.00
023.311.029	\$45.00	\$30.00
023.311.030	\$45.00	\$30.00

Parcel	Water Available	Wastewater Available
023.312.008	\$45.00	\$30.00
023.312.011	\$45.00	\$30.00
023.312.025	\$45.00	\$30.00
023.312.027	\$45.00	\$30.00
023.312.029	\$45.00	\$30.00
023.312.030	\$45.00	\$30.00
023.313.002	\$45.00	\$30.00
023.313.010	\$45.00	\$30.00
023.313.011	\$45.00	\$30.00
023.313.014	\$45.00	\$30.00
023.313.019	\$45.00	\$30.00
023.313.022	\$45.00	\$30.00
023.313.023	\$45.00	\$30.00
023.313.024	\$45.00	\$30.00
023.313.025	\$45.00	\$30.00
023.321.023	\$45.00	\$30.00
023.321.023	\$45.00	\$30.00
023.321.024	\$45.00	\$30.00
023.321.027	\$45.00	\$30.00
	\$45.00	
023.321.032		\$30.00
023.322.013	\$45.00	\$30.00
023.322.020	\$45.00	\$30.00
023.322.026	\$45.00	\$30.00
023.322.028	\$45.00	\$30.00
023.322.029	\$45.00	\$30.00
023.322.030	\$45.00	\$30.00
023.322.032	\$45.00	\$30.00
023.322.037	\$45.00	\$30.00
023.322.038	\$45.00	\$30.00
023.322.039	\$45.00	\$30.00
023.322.040	\$45.00	\$30.00
023.331.011	\$45.00	\$30.00
023.331.012	\$45.00	\$30.00
023.331.013	\$45.00	\$30.00
023.331.022	\$45.00	\$30.00
023.331.024	\$45.00	\$30.00
023.331.028	\$45.00	\$30.00
023.331.029	\$45.00	\$30.00
023.331.034	\$45.00	\$30.00
023.331.042	\$45.00	\$30.00
023.331.056	\$45.00	\$30.00
023.331.057	\$45.00	\$30.00
023.331.057	\$45.00	\$30.00
023.331.059	\$45.00	\$30.00
023.332.030	\$45.00	\$30.00
023.332.031	\$45.00	\$30.00
023.332.033	\$45.00	\$30.00
023.332.034	\$45.00	\$30.00
023.333.009	\$45.00	\$30.00
023.333.022	\$45.00	\$30.00
023.333.039	\$45.00	\$30.00
023.333.040	\$45.00	\$30.00
023.333.044	\$45.00	\$30.00
023.333.045	\$45.00	\$30.00
023.341.080	\$45.00	\$30.00
023.341.082	\$45.00	\$30.00
023.341.083	\$45.00	\$30.00

Parcel	Water Available	Wastewater Available
023.351.006	\$45.00	\$30.00
023.351.008	\$45.00	\$30.00
023.351.009	\$45.00	\$30.00
023.351.015	\$45.00	\$30.00
023.351.021	\$45.00	\$30.00
023.351.022	\$45.00	\$30.00
023.351.026	\$45.00	\$30.00
023.351.027	\$45.00	\$30.00
023.351.028	\$45.00	\$30.00
023.352.006	\$45.00	\$30.00
023.352.009	\$45.00	\$30.00
023.352.010	\$45.00	\$30.00
023.352.019	\$45.00	\$30.00
023.352.020	\$45.00	\$30.00
023.352.031	\$45.00	\$30.00
023.352.032	\$45.00	\$30.00
023.352.033	\$45.00	\$30.00
023.352.035	\$45.00	\$30.00
023.352.036	\$45.00	\$30.00
023.353.001	\$45.00	\$30.00
023.353.026	\$45.00	\$30.00
023.353.028	\$45.00	\$30.00
023.353.056	\$45.00	\$30.00
023.361.006	\$45.00	\$30.00
023.361.007	\$45.00	\$30.00
023.361.011	\$45.00	\$30.00
023.361.031	\$45.00	\$30.00
023.361.039	\$45.00	\$30.00
023.361.042	\$45.00	\$30.00
023.361.043	\$45.00	\$30.00
023.361.044	\$45.00	\$30.00
023.361.044	\$45.00	\$30.00
023.361.048	\$45.00	\$30.00
023.361.049	\$45.00	\$30.00
023.361.050	\$45.00	\$30.00
023.361.055	\$45.00	\$30.00
023.361.056	\$45.00	\$30.00
023.362.013	\$45.00	\$30.00
023.362.019	\$45.00	\$30.00
023.362.020	\$45.00	\$30.00
023.362.025	\$45.00	\$30.00
023.362.027	\$45.00	\$30.00
023.362.028	\$45.00	\$30.00
023.362.030	\$45.00	
023.362.037	\$45.00	\$30.00
023.362.038	\$45.00	\$30.00
023.362.039	\$45.00	\$30.00
023.363.007	\$45.00	\$30.00
023.363.012	\$45.00	\$30.00
023.363.012	\$45.00	\$30.00
023.363.014	\$45.00	\$30.00
023.363.019	\$45.00	\$30.00
023.363.022	\$45.00	\$30.00
023.363.026	\$45.00	\$30.00
023.363.028	\$45.00	\$30.00
023.363.029	\$45.00	\$30.00
023.363.030	\$45.00	\$30.00

Parcel	Water Available	Wastewater Available
023.364.018	\$45.00	\$30.00
023.364.019	\$45.00	\$30.00
023.364.020	\$45.00	\$30.00
023.364.024	\$45.00	\$30.00
023.364.026	\$45.00	\$30.00
023.364.027	\$45.00	\$30.00
023.364.028	\$45.00	\$30.00
023.371.006	\$45.00	\$30.00
023.371.007	\$45.00	\$30.00
023.371.010	\$45.00	\$30.00
023.371.015	\$45.00	\$30.00
023.371.018	\$45.00	\$30.00
023.371.022	\$45.00	\$30.00
023.371.023	\$45.00	\$30.00
023.372.002	\$45.00	\$30.00
	\$45.00	
023.372.003 023.372.005	\$45.00	\$30.00
		\$30.00
023.372.012	\$45.00	\$30.00
023.373.001	\$45.00	\$30.00
023.373.004	\$45.00	\$30.00
023.373.015	\$45.00	\$30.00
023.373.019	\$45.00	\$30.00
023.373.032	\$45.00	\$30.00
023.373.036	\$45.00	\$30.00
023.373.038	\$45.00	\$30.00
023.373.042	\$45.00	\$30.00
023.373.045	\$45.00	\$30.00
023.373.046	\$45.00	\$30.00
023.381.016	\$45.00	\$30.00
023.381.017	\$45.00	\$30.00
023.381.048	\$45.00	\$30.00
023.381.051	\$45.00	\$30.00
023.381.052	\$45.00	\$30.00
023.381.053	\$45.00	\$30.00
023.381.054	\$45.00	\$30.00
023.381.055	\$45.00	\$30.00
023.382.003	\$45.00	\$30.00
023.382.009	\$45.00	\$30.00
023.382.011	\$45.00	\$30.00
023.382.023	\$45.00	\$30.00
023.382.025	\$45.00	\$30.00
023.382.025	\$45.00	\$30.00
023.382.036		
	\$45.00	\$30.00
023.382.052	\$45.00	\$30.00
023.382.053	\$45.00	\$30.00
023.382.054	\$45.00	\$30.00
023.383.003	\$45.00	\$30.00
023.383.008	\$45.00	\$30.00
023.383.009	\$45.00	\$30.00
023.383.042	\$45.00	\$30.00
023.383.045	6 4 E 00	\$30.00
023.363.043	\$45.00	
023.383.046	\$45.00 \$45.00	\$30.00
		\$30.00 \$30.00
023.383.046	\$45.00	
023.383.046 023.383.051	\$45.00 \$45.00	\$30.00
023.383.046 023.383.051 023.383.055	\$45.00 \$45.00 \$45.00	\$30.00 \$30.00

Parcel	Water Available	Wastewater Available
023.391.042	\$45.00	\$30.00
023.391.059	\$45.00	\$30.00
023.391.061	\$45.00	\$30.00
023.392.010	\$45.00	\$30.00
023.392.012	\$45.00	\$30.00
023.392.019	\$45.00	\$30.00
023.392.026	\$45.00	\$30.00
023.392.029	\$45.00	\$30.00
023.401.006	\$45.00	\$30.00
023.401.009	\$45.00	\$30.00
023.401.017	\$45.00	\$30.00
023.401.018	\$45.00	\$30.00
023.401.026	\$45.00	\$30.00
023.402.021	\$45.00	\$30.00
023.402.023	\$45.00	\$30.00
023.402.024	\$45.00	\$30.00
023.403.007	\$45.00	\$30.00
023.403.007	\$45.00	\$30.00
023.403.020	\$45.00	\$30.00
023.403.031	\$45.00	\$30.00
023.403.034	\$45.00	\$30.00
023.403.036	\$45.00	\$30.00
023.403.037	\$45.00	\$30.00
023.403.041	\$45.00	\$30.00
023.403.042	\$45.00	\$30.00
023.403.044	\$45.00	\$30.00
023.403.045	\$45.00	\$30.00
023.403.046	\$45.00	\$30.00
023.411.001	\$45.00	\$30.00
023.411.010	\$45.00	\$30.00
023.411.011	\$45.00	\$30.00
023.411.012	\$45.00	\$30.00
023.411.027	\$45.00	\$30.00
023.422.001	\$45.00	\$30.00
023.422.004	\$45.00	\$30.00
023.422.005	\$45.00	\$30.00
023.422.009	\$45.00	\$30.00
023.422.012	\$45.00	\$30.00
023.422.013	\$45.00	\$30.00
023.422.022	\$45.00	\$30.00
023.422.026	\$45.00	\$30.00
023.422.027	\$45.00	\$30.00
023.422.033	\$45.00	\$30.00
023.422.033	\$45.00	\$30.00
023.422.034	\$45.00	\$30.90
023.423.025	\$45.00	\$30.90
023.423.035		
	\$45.00	\$30.00
023.424.016	\$45.00	\$30.00
023.424.021	\$45.00	\$30.00
023.424.022	\$45.00	\$30.00
023.424.024	\$45.00	\$30.00
023.424.026	\$45.00	\$30.00
023.424.027	\$45.00	\$30.00
023.425.020	\$45.00	\$30.00
023.425.026	\$45.00	\$30.00
023.425.027	\$45.00	\$30.00
023.425.031	\$45.00	\$30.00

Parcel	Water Available	Wastewater Available
023.425.033	\$45.00	\$30.00
023.425.034	\$45.00	\$30.00
023.425.035	\$45.00	\$30.00
023.425.047	\$45.00	\$30.00
023.425.049	\$45.00	\$30.00
023.425.051	\$45.00	\$30.00
023.425.053	\$45.00	\$30.00
023.425.055	\$45.00	\$30.00
023.425.056	\$45.00	\$30.00
023.425.057	\$45.00	\$30.00
023.425.058	\$45.00	\$30.00
023.425.059	\$45.00	\$30.00
023.431.003	\$61.20	\$40.80
023.432.001	\$45.00	\$30.00
023.432.001	\$45.00	
		\$30.00
023.432.003	\$45.00	\$30.00
023.432.006	\$45.00	\$30.00
023.432.007	\$45.00	\$30.00
023.432.008	\$45.00	\$30.00
023.432.012	\$45.00	\$30.00
023.432.013	\$45.00	\$30.00
023.432.014	\$45.00	\$30.00
023.432.015	\$45.00	\$30.00
023.432.018	\$45.00	\$30.00
023.432.023	\$45.00	\$30.00
023.432.024	\$45.00	\$30.00
023.441.008	\$45.00	\$30.00
023.441.009	\$50.40	\$33.60
023.451.001	\$45.00	\$30.00
023.451.002	\$45.00	\$30.00
023.451.003	\$45.00	\$30.00
023.451.004	\$45.00	\$30.00
023.451.010	\$45.00	\$30.00
023.451.014	\$45.00	\$30.00
023.451.017	\$45.00	\$30.00
023.451.018	\$45.00	\$30.00
023.451.035	\$45.00	\$30.00
023.451.037	\$45.00	\$30.00
023.451.037	\$45.00	\$30.00
023.452.003	\$45.00	\$30.00
023.452.005	\$45.00	\$30.00
023.452.005	\$45.00	\$30.00
023.452.009	\$45.00	\$30.00
023.452.010	\$45.00	\$30.00
023.452.011	\$45.00	\$30.00
023.452.012	\$45.00	\$30.00
023.452.014	\$45.00	\$30.00
023.452.019	\$45.00	\$30.00
023.452.020	\$45.00	\$30.00
023.453.005	\$45.00	\$30.00
023.453.006	\$45.00	\$30.00
023.453.006 023.453.008		\$30.00 \$30.00
	\$45.00	
023.453.008	\$45.00 \$45.00	\$30.00
023.453.008 023.461.001	\$45.00 \$45.00 \$45.00	\$30.00 \$30.00
023.453.008 023.461.001 023.461.003	\$45.00 \$45.00 \$45.00 \$45.00	\$30.00 \$30.00 \$30.00

Parcel	Water Available	Wastewater Available
023.461.014	\$45.00	\$30.00
023.461.015	\$45.00	\$30.00
023.461.016	\$45.00	\$30.00
023.461.019	\$45.00	\$30.00
023.461.022	\$45.00	\$30.00
023.461.023	\$45.00	\$30.00
023.461.025	\$45.00	\$30.00
023.461.027	\$45.00	\$30.00
023.461.032	\$45.00	\$30.00
023.461.033	\$45.00	\$30.00
023.461.034	\$45.00	\$30.00
023.461.036	\$45.00	\$30.00
023.461.037	\$45.00	\$30.00
023.462.001	\$45.00	\$30.00
	\$45.00	\$30.00
023.462.002		
023.462.003	\$45.00	\$30.00
023.462.004	\$45.00	\$30.00
023.462.005	\$45.00	\$30.00
023.462.006	\$45.00	\$30.00
023.462.010	\$45.00	\$30.00
023.462.011	\$45.00	\$30.00
023.462.014	\$45.00	\$30.00
023.462.017	\$45.00	\$30.00
023.462.018	\$45.00	\$30.00
023.462.019	\$45.00	\$30.00
023.462.020	\$45.00	\$30.00
023.462.021	\$45.00	\$30.00
023.462.024	\$45.00	\$30.00
023.462.025	\$45.00	\$30.00
023.471.002	\$45.00	\$30.00
023.471.003	\$45.00	\$30.00
023.471.004	\$45.00	\$30.00
023.471.005	\$45.00	\$30.00
023.471.006	\$45.00	\$30.00
023.471.009	\$45.00	\$30.00
023.471.010	\$45.00	\$30.00
023.471.010	\$45.00	\$30.00
023.471.012	\$45.00	\$30.00
023.471.012	\$45.00	\$30.00
023.471.014	\$45.00	\$30.00
023.471.015	\$45.00	\$30.00
023.471.016	\$45.00	\$30.00
023.471.017	\$45.00	\$30.00
023.471.019	\$45.00	\$30.00
023.471.020	\$45.00	\$30.00
023.471.021	\$45.00	\$30.00
023.471.022	\$45.00	\$30.00
023.471.023	\$45.00	\$30.00
023.471.024	\$45.00	\$30.00
023.471.028	\$45.00	\$30.00
023.471.029	\$45.00	\$30.00
023.471.030	\$45.00	\$30.00
023.471.030.002	\$45.00	\$30.00
023.471.031	\$45.00	\$30.00
023.471.036	\$45.00	\$30.00
023.471.037	\$45.00	\$30.00
023.471.037	\$45.00	\$30.00
023.471.038	Ş43.UU	3 20.00

Parcel	Water Available	Wastewater Available
023.481.002	\$45.00	\$30.00
023.481.003	\$45.00	\$30.00
023.481.004	\$45.00	\$30.00
023.481.005	\$45.00	\$30.00
023.481.006	\$45.00	\$30.00
023.481.007	\$45.00	\$30.00
023.481.008	\$45.00	\$30.00
023.481.009	\$45.00	\$30.00
023.481.011	\$45.00	\$30.00
023.481.012	\$45.00	\$30.00
023.481.013	\$45.00	\$30.00
023.481.016	\$45.00	\$30.00
023.481.010	\$45.00	\$30.00
023.481.023	\$45.00	\$30.00
023.481.024	\$45.00	\$30.00
023.481.026	\$45.00	\$30.00
023.481.027	\$45.00	\$30.00
023.481.029	\$45.00	\$30.00
023.481.030	\$45.00	\$30.00
023.482.006	\$45.00	\$30.00
023.482.011	\$45.00	\$30.00
023.482.012	\$45.00	\$30.00
023.482.013	\$45.00	\$30.00
023.482.015	\$45.00	\$30.00
023.482.016	\$45.00	\$30.00
023.482.018	\$45.00	\$30.00
023.482.020	\$45.00	\$30.00
	\$45.00	
023.482.021	the second se	\$30.00
024.011.002	\$45.00	\$30.00
024.011.015	\$45.00	\$30.00
024.011.018	\$45.00	\$30.00
024.011.032	\$45.00	\$30.00
024.011.053	\$45.00	\$30.00
024.011.054	\$45.00	\$30.00
024.011.059	\$45.00	\$30.00
024.011.063	\$45.00	\$30.00
024.011.064	\$45.00	\$30.00
024.011.065	\$45.00	\$30.00
024.011.066	\$45.00	\$30.00
024.012.007	\$45.00	\$30.00
024.012.016	\$45.00	\$30.00
024.012.017	\$45.00	\$30.00
024.012.020	\$45.00	\$30.00
024.013.008	\$45.00	\$30.00
024.013.020	\$45.00	\$30.00
024.013.024	\$45.00	\$30.00
024.013.031	\$45.00	\$30.00
024.013.033	\$45.00	\$30.00
024.013.038	\$45.00	\$30.00
024.013.044	\$45.00	\$30.00
024.013.045	\$45.00	\$30.00
024.013.046	\$45.00	\$30.00
024.013.052	\$45.00	\$30.00
024.013.053	\$45.00	\$30.00
024.021.014	\$45.00	\$30.00
024.021.014	\$45.00	\$30.00
024.021.022	\$45.00	\$30.00

Parcel	Water Available	Wastewater Available
024.021.026	\$45.00	\$30.00
024.021.028	\$45.00	\$30.00
024.021.038	\$45.00	\$30.00
024.021.046	\$45.00	\$30.00
024.021.047	\$45.00	\$30.00
024.021.048	\$45.00	\$30.00
024.021.049	\$45.00	\$30.00
024.021.050	\$45.00	\$30.00
024.021.051	\$45.00	\$30.00
024.022.007	\$45.00	\$30.00
024.022.012	\$45.00	\$30.00
024.022.013	\$45.00	\$30.00
024.022.015	\$45.00	\$30.00
024.022.029	\$45.00	\$30.00
024.022.029	\$45.00	\$30.00
024.022.031	\$45.00	\$30.00
024.022.036	\$45.00	\$30.00
024.022.041	\$45.00	\$30.00
024.022.044	\$45.00	\$30.00
024.022.050	\$45.00	\$30.00
024.022.051	\$45.00	\$30.00
024.022.052	\$45.00	\$30.00
024.022.056	\$45.00	\$30.00
024.031.022	\$45.00	\$30.00
024.031.027	\$45.00	\$30.00
024.032.001	\$45.00	\$30.00
024.032.002	\$45.00	\$30.00
024.032.004	\$45.00	\$30.00
024.032.006	\$45.00	\$30.00
024.032.008	\$45.00	\$30.00
024.032.010	\$45.00	\$30.00
024.033.007	\$45.00	\$30.00
024.033.008	\$45.00	\$30.00
024.033.013	\$45.00	\$30.00
024.033.025	\$45.00	\$30.00
024.033.030	\$45.00	\$30.00
024.033.033	\$45.00	\$30.00
024.033.035	\$45.00	\$30.00
024.033.044	\$45.00	\$30.00
024.033.046	\$45.00	\$30.00
024.034.008	\$45.00	\$30.00
024.034.023	\$45.00	\$30.00
024.034.039	\$45.00	\$30.00
024.034.046	\$45.00	\$30.00
024.034.053	\$45.00	\$30.00
024.034.054	\$45.00	\$30.00
024.034.055	\$45.00	\$30.00
024.034.057	\$45.00	\$30.00
024.041.006	\$45.00	\$30.00
024.041.009	\$45.00	\$30.00
024.041.026	\$45.00	\$30.00
024.041.027	\$45.00	\$30.00
024.041.029	\$45.00	\$30.00
024.041.030	\$45.00	\$30.00
024.041.031	\$45.00	\$30.00
024.041.032	\$45.00	\$30.00
024.041.033	\$45.00	\$30.00
024.041.033	Ş 4 3.00	\$30.00

Parcel	Water Available	Wastewater Available	
024.041.035	\$45.00	\$30.00	
024.041.036	\$45.00	\$30.00	
024.042.002	\$45.00	\$30.00	
024.042.015	\$45.00	.00 \$30.00	
024.042.026	\$45.00	\$30.00	
024.042.029	\$45.00	\$30.00	
024.042.033	\$45.00	\$30.00	
024.042.035	\$45.00	\$30.00	
024.042.038	\$45.00	\$30.00	
024.042.040	\$45.00	\$30.00	
024.042.041	\$45.00	\$30.00	
024.042.049	\$45.00	\$30.00	
024.042.050	\$45.00	\$30.00	
024.042.051	\$45.00	\$30.00	
024.043.003	\$45.00	\$30.00	
024.043.006	\$45.00	\$30.00	
024.043.000	\$45.00		
024.043.026	\$45.00	\$30.00	
		\$30.00	
024.043.028	\$45.00	\$30.00	
024.051.004	\$45.00	\$30.00	
024.051.022	\$45.00	\$30.00	
024.051.023	\$45.00	\$30.00	
024.051.029	\$45.00	\$30.00	
024.051.032	\$45.00	\$30.00	
024.051.033	\$45.00	\$30.00	
024.051.034	\$45.00	\$30.00	
024.052.001	\$45.00	\$30.00	
024.052.005	\$45.00	\$30.00	
024.052.015	\$45.00	\$30.00	
024.052.016	\$45.00	\$30.00	
024.052.017	\$45.00	\$30.00	
024.053.004	\$45.00	\$30.00	
024.053.008	\$45.00	\$30.00	
024.053.009	\$45.00	\$30.00	
024.053.012	\$45.00	\$30.00	
024.054.007	\$45.00	\$30.00	
024.054.024	\$45.00	\$30.00	
024.054.025	\$45.00	\$30.00	
024.054.027	\$45.00	\$30.00	
024.054.028	\$45.00	\$30.00	
024.054.031	\$45.00	\$30.00	
024.054.033	\$45.00	\$30.00	
024.054.034	\$45.00	\$30.00	
024.061.016	\$45.00	\$30.00	
024.061.036	\$45.00	\$30.00	
024.061.043	\$45.00	\$30.00	
024.061.048	\$45.00	\$30.00	
024.061.050	\$45.00	\$30.00	
024.061.052	\$45.00	\$30.00	
024.062.004	\$45.00	\$30.00	
024.062.004	\$45.00	\$30.00	
024.062.039	\$45.00	\$30.00	
024.062.044	\$45.00	\$30.00	
024.063.010	\$45.00	\$30.00	
024.063.013	\$45.00	\$30.00	
024.063.050	\$45.00	\$30.00	
024.063.068	\$45.00	\$30.00	

Parcel	Water Available	Wastewater Available	
024.063.071	\$45.00	\$30.00	
024.063.072	\$45.00	\$30.00	
024.063.077	\$45.00	\$30.00	
024.063.078	\$45.00	\$30.00	
024.063.079	\$45.00	\$30.00	
024.063.080	\$45.00	\$30.00	
024.063.081	\$45.00	\$30.00	
024.063.083	\$45.00	\$30.00	
024.063.084	\$45.00	\$30.00	
024.063.086	\$45.00	\$30.00	
024.071.007	\$45.00	\$30.00	
024.071.024	\$45.00	\$30.00	
024.071.025	\$45.00	\$30.00	
024.071.023	\$45.00	\$30.00	
	-		
024.071.033	\$45.00	\$30.00	
024.071.039	\$45.00	\$30.00	
024.071.043	\$45.00	\$30.00	
024.071.044	\$45.00	\$30.00	
024.071.045	\$45.00	\$30.00	
024.071.046	\$45.00	\$30.00	
024.071.047	\$45.00	\$30.00	
024.071.048	\$45.00	\$30.00	
024.071.049	\$45.00	\$30.00	
024.071.054	\$45.00	\$30.00	
024.071.055	\$45.00	\$30.00	
024.071.056	\$45.00	\$30.00	
024.071.057	\$45.00	\$30.00	
024.071.058	\$45.00	\$30.00	
024.071.059	\$45.00	\$30.00	
024.071.060	\$45.00	\$30.00	
024.071.061	\$45.00	\$30.00	
024.071.061	\$45.00		
		\$30.00	
024.071.063	\$45.00	\$30.00	
024.081.031	\$45.00	\$30.00	
024.081.036	\$45.00	\$30.00	
024.081.037	\$45.00	\$30.00	
024.081.041	\$45.00	\$30.00	
024.081.045	\$45.00	\$30.00	
024.081.050	\$45.00	\$30.00	
024.081.052	\$45.00	\$30.00	
024.082.004	\$45.00	\$30.00	
024.082.014	\$45.00	\$30.00	
024.082.021	\$45.00	\$30.00	
024.082.023	\$45.00	\$30.00	
024.091.005	\$45.00	\$30.00	
024.091.008	\$45.00	\$30.00	
024.091.019	\$45.00	\$30.00	
024.091.021	\$45.00	\$30.00	
024.091.021	\$45.00	\$30.00	
024.091.028	\$45.00	\$30.00	
024.091.029	\$45.00	\$30.00	
024.091.030	\$45.00	\$30.00	
024.091.031	\$45.00	\$30.00	
024.092.021	\$45.00	\$30.00	
024.092.022	\$45.00	\$30.00	
024.092.025	\$45.00	\$30.00	
024.093.004	\$45.00	\$30.00	

Parcel	Water Available	Wastewater Available	
024.093.005	\$45.00	\$30.00	
024.093.015	\$45.00	\$30.00	
024.093.019	\$45.00	\$30.00	
024.093.026	\$45.00	\$30.00	
024.093.030	\$45.00	\$30.00	
024.093.031	\$45.00	\$30.00	
024.093.033	\$45.00	\$30.00	
024.093.035	\$45.00	\$30.00	
024.093.036	\$45.00	\$30.00	
024.101.015	\$45.00	\$30.00	
024.101.021	\$45.00	\$30.00	
024.101.021	\$45.00	\$30.00	
	\$45.00		
024.101.033		\$30.00	
024.101.034	\$45.00	\$30.00	
024.101.049	\$45.00	\$30.00	
024.101.051	\$45.00	\$30.00	
024.101.052	\$45.00	\$30.00	
024.102.003	\$45.00	\$30.00	
024.102.011	\$45.00	\$30.00	
024.102.012	\$45.00	\$30.00	
024.102.020	\$45.00	\$30.00	
024.102.033	\$45.00	\$30.00	
024.102.035	\$45.00	\$30.00	
024.102.037	\$45.00	\$30.00	
024.102.038	\$45.00	\$30.00	
024.102.039	\$45.00	\$30.00	
024.102.039	\$45.00	\$30.00	
	\$45.00		
024.103.008		\$30.00	
024.103.016	\$45.00	\$30.00	
024.103.019	\$45.00	\$30.00	
024.103.020	\$45.00	\$30.00	
024.111.007	\$45.00	\$30.00	
024.111.008	\$45.00	\$30.00	
024.111.009	\$45.00	\$30.00	
024.111.012	\$45.00	\$30.00	
024.111.016	\$45.00	\$30.00	
024.111.020	\$45.00	\$30.00	
024.111.022	\$45.00	\$30.00	
024.112.007	\$45.00	\$30.00	
024.112.010	\$45.00	\$30.00	
024.112.011	\$45.00	\$30.00	
024.112.020	\$45.00	\$30.00	
024.112.025	\$45.00	\$30.00	
024.112.026	\$45.00	\$30.00	
024.112.027	\$45.00	\$30.00	
024.112.032	\$45.00	\$30.00	
024.112.033	\$45.00	\$30.00	
024.122.002	\$45.00	\$30.00	
024.122.008	\$45.00	\$30.00	
024.122.009	\$45.00	\$30.00	
024.122.014	\$45.00	\$30.00	
024.122.024	\$45.00	\$30.00	
024.122.025	\$45.00	\$30.00	
024.123.001	\$45.00	\$30.00	
024.123.003	\$45.00	\$30.00	
024.123.003	\$45.00	\$30.00	
024.123.008	\$45.00	\$30.00	

Parcel	Water Available	Wastewater Available
024.123.010	\$45.00	\$30.00
024.123.011	\$45.00	\$30.00
024.123.015	\$45.00	\$30.00
024.123.026	\$45.00 \$30.00	
024.123.029	\$45.00	\$30.00
024.123.030	\$45.00	\$30.00
024.123.031	\$45.00	\$30.00
024.123.038	\$45.00	\$30.00
024.123.039	\$45.00	\$30.00
024.123.040	\$45.00	\$30.00
024.123.041	\$45.00	\$30.00
024.123.045	\$45.00	\$30.00
024.123.049	\$45.00	\$30.00
024.123.051	\$45.00	\$30.00
024.123.052	\$45.00	\$30.00
024.131.012	\$45.00	\$30.00
024.131.012	\$45.00	\$30.00
024.131.015	\$45.00	\$30.00
024.131.031	\$45.00	\$30.00
024.131.037	\$45.00	\$30.00
024.131.038	\$45.00	\$30.00
024.131.039	\$45.00	\$30.00
024.132.006	\$45.00	\$30.00
024.132.009	\$45.00	\$30.00
024.132.010	\$45.00	\$30.00
024.132.012	\$45.00	\$30.00
024.132.014	\$45.00	\$30.00
024.132.017	\$45.00	\$30.00
024.132.023	\$45.00	\$30.00
024.132.029	\$45.00	\$30.00
024.132.030	\$45.00	\$30.00
024.132.032	\$45.00	\$30.00
024.132.035	\$45.00	\$30.00
024.132.038	\$45.00	\$30.00
024.132.041	\$45.00	\$30.00
024.133.004	\$45.00	\$30.00
024.133.005	\$45.00	\$30.00
024.133.006	\$45.00	\$30.00
024.133.008	\$45.00	\$30.00
024.133.010	\$45.00	\$30.00
024.141.013	\$45.00	\$30.00
024.141.019	\$45.00	\$30.00
024.141.020	\$45.00	\$30.00
024.141.020	\$45.00	\$30.00
024.141.026	\$45.00	\$30.00
024.141.030	\$45.00	\$30.00
024.141.034	\$45.00	\$30.00
024.141.037	\$45.00	\$30.00
024.141.039	\$45.00	\$30.00
024.141.043	\$45.00	\$30.00
024.141.044	\$45.00	\$30.00
024.141.046	\$45.00	\$30.00
024.142.009	\$45.00	\$30.00
024.142.024	\$45.00	\$30.00
024.142.027	\$45.00	\$30.00
024.142.029	\$45.00	\$30.00
024.142.030	\$45.00	\$30.00

024.142.036 \$45.00 \$30.00 024.142.042 \$45.00 \$30.00 024.143.002 \$45.00 \$30.00 024.143.005 \$45.00 \$30.00 024.143.006 \$45.00 \$30.00 024.143.006 \$45.00 \$30.00 024.143.026 \$45.00 \$30.00 024.143.029 \$45.00 \$30.00 024.143.031 \$45.00 \$30.00 024.143.033 \$45.00 \$30.00 024.143.033 \$45.00 \$30.00 024.143.033 \$45.00 \$30.00 024.151.016 \$45.00 \$30.00 024.151.017 \$45.00 \$30.00 024.151.017 \$45.00 \$30.00 024.151.017 \$45.00 \$30.00 024.151.017 \$45.00 \$30.00 024.151.025 \$45.00 \$30.00 024.151.024 \$45.00 \$30.00 024.151.033 \$45.00 \$30.00 024.152.017 \$45.00 \$30.00 024.152	Parcel	Water Available	Wastewater Available	
024.142.042 \$45.00 \$30.00 024.143.002 \$45.00 \$30.00 024.143.006 \$45.00 \$30.00 024.143.006 \$45.00 \$30.00 024.143.007 \$45.00 \$30.00 024.143.029 \$45.00 \$30.00 024.143.031 \$45.00 \$30.00 024.143.033 \$45.00 \$30.00 024.143.033 \$45.00 \$30.00 024.151.016 \$45.00 \$30.00 024.151.016 \$45.00 \$30.00 024.151.017 \$45.00 \$30.00 024.151.026 \$45.00 \$30.00 024.151.027 \$45.00 \$30.00 024.151.033 \$45.00 \$30.00 024.151.033 \$45.00 \$30.00 024.151.033 \$45.00 \$30.00 024.152.015 \$45.00 \$30.00 024.152.017 \$45.00 \$30.00 024.152.017 \$45.00 \$30.00 024.152.015 \$45.00 \$30.00 024.152				
024.143.002 \$45.00 \$30.00 024.143.005 \$45.00 \$30.00 024.143.007 \$45.00 \$30.00 024.143.007 \$45.00 \$30.00 024.143.026 \$45.00 \$30.00 024.143.029 \$45.00 \$30.00 024.143.031 \$45.00 \$30.00 024.143.033 \$45.00 \$30.00 024.151.016 \$45.00 \$30.00 024.151.016 \$45.00 \$30.00 024.151.017 \$45.00 \$30.00 024.151.026 \$45.00 \$30.00 024.151.027 \$45.00 \$30.00 024.151.027 \$45.00 \$30.00 024.151.027 \$45.00 \$30.00 024.151.033 \$45.00 \$30.00 024.151.033 \$45.00 \$30.00 024.152.013 \$45.00 \$30.00 024.152.013 \$45.00 \$30.00 024.152.029 \$45.00 \$30.00 024.152.029 \$45.00 \$30.00 024.161	024.142.040	\$45.00	\$30.00	
024.143.005 \$45.00 \$30.00 024.143.006 \$45.00 \$30.00 024.143.026 \$45.00 \$30.00 024.143.029 \$45.00 \$30.00 024.143.029 \$45.00 \$30.00 024.143.031 \$445.00 \$30.00 024.143.033 \$45.00 \$30.00 024.151.016 \$45.00 \$30.00 024.151.016 \$45.00 \$30.00 024.151.017 \$45.00 \$30.00 024.151.026 \$45.00 \$30.00 024.151.027 \$45.00 \$30.00 024.151.028 \$45.00 \$30.00 024.151.029 \$45.00 \$30.00 024.151.031 \$45.00 \$30.00 024.151.032 \$45.00 \$30.00 024.152.015 \$45.00 \$30.00 024.152.020 \$45.00 \$30.00 024.152.017 \$45.00 \$30.00 024.152.017 \$45.00 \$30.00 024.152.028 \$45.00 \$30.00 024.16	024.142.042	\$45.00	\$30.00	
024.143.006 \$45.00 \$30.00 024.143.007 \$45.00 \$30.00 024.143.029 \$45.00 \$30.00 024.143.029 \$45.00 \$30.00 024.143.031 \$45.00 \$30.00 024.143.033 \$45.00 \$30.00 024.143.033 \$45.00 \$30.00 024.151.016 \$45.00 \$30.00 024.151.017 \$45.00 \$30.00 024.151.027 \$45.00 \$30.00 024.151.027 \$45.00 \$30.00 024.151.032 \$45.00 \$30.00 024.151.033 \$45.00 \$30.00 024.151.034 \$45.00 \$30.00 024.152.013 \$45.00 \$30.00 024.152.015 \$45.00 \$30.00 024.152.015 \$45.00 \$30.00 024.152.028 \$45.00 \$30.00 024.152.029 \$45.00 \$30.00 024.152.029 \$45.00 \$30.00 024.161.025 \$45.00 \$30.00 024.162	024.143.002	\$45.00	\$30.00	
024.143.007 \$45.00 \$30.00 024.143.026 \$45.00 \$30.00 024.143.029 \$45.00 \$30.00 024.143.031 \$45.00 \$30.00 024.143.033 \$45.00 \$30.00 024.151.006 \$45.00 \$30.00 024.151.016 \$45.00 \$30.00 024.151.017 \$45.00 \$30.00 024.151.026 \$445.00 \$30.00 024.151.027 \$45.00 \$30.00 024.151.027 \$45.00 \$30.00 024.151.032 \$445.00 \$30.00 024.151.032 \$445.00 \$30.00 024.151.033 \$45.00 \$30.00 024.152.017 \$45.00 \$30.00 024.152.013 \$45.00 \$30.00 024.152.017 \$445.00 \$30.00 024.152.028 \$45.00 \$30.00 024.152.017 \$45.00 \$30.00 024.152.029 \$45.00 \$30.00 024.152.029 \$45.00 \$30.00 024	024.143.005	\$45.00	\$30.00	
024.143.026 \$45.00 \$30.00 024.143.029 \$45.00 \$30.00 024.143.031 \$45.00 \$30.00 024.143.033 \$45.00 \$30.00 024.151.006 \$45.00 \$30.00 024.151.016 \$45.00 \$30.00 024.151.016 \$45.00 \$30.00 024.151.017 \$45.00 \$30.00 024.151.026 \$45.00 \$30.00 024.151.027 \$45.00 \$30.00 024.151.032 \$45.00 \$30.00 024.151.033 \$445.00 \$30.00 024.152.013 \$45.00 \$30.00 024.152.013 \$45.00 \$30.00 024.152.013 \$45.00 \$30.00 024.152.015 \$45.00 \$30.00 024.152.017 \$45.00 \$30.00 024.152.028 \$45.00 \$30.00 024.152.017 \$45.00 \$30.00 024.161.008 \$45.00 \$30.00 024.162.028 \$45.00 \$30.00 024.16	024.143.006	\$45.00	\$30.00	
024.143.029 \$45.00 \$30.00 024.143.031 \$45.00 \$30.00 024.143.033 \$45.00 \$30.00 024.151.006 \$45.00 \$30.00 024.151.017 \$45.00 \$30.00 024.151.017 \$45.00 \$30.00 024.151.019 \$45.00 \$30.00 024.151.026 \$45.00 \$30.00 024.151.027 \$45.00 \$30.00 024.151.032 \$45.00 \$30.00 024.151.033 \$45.00 \$30.00 024.151.034 \$45.00 \$30.00 024.152.03 \$45.00 \$30.00 024.152.015 \$45.00 \$30.00 024.152.028 \$45.00 \$30.00 024.152.029 \$45.00 \$30.00 024.152.029 \$45.00 \$30.00 024.152.029 \$45.00 \$30.00 024.152.029 \$45.00 \$30.00 024.162.005 \$45.00 \$30.00 024.161.005 \$45.00 \$30.00 024.162.	024.143.007	\$45.00	\$30.00	
024.143.029 \$45.00 \$30.00 024.143.031 \$45.00 \$30.00 024.143.033 \$45.00 \$30.00 024.151.006 \$45.00 \$30.00 024.151.016 \$45.00 \$30.00 024.151.017 \$45.00 \$30.00 024.151.019 \$45.00 \$30.00 024.151.026 \$45.00 \$30.00 024.151.027 \$45.00 \$30.00 024.151.032 \$45.00 \$30.00 024.151.033 \$45.00 \$30.00 024.151.034 \$45.00 \$30.00 024.152.015 \$45.00 \$30.00 024.152.015 \$45.00 \$30.00 024.152.015 \$45.00 \$30.00 024.152.028 \$45.00 \$30.00 024.152.029 \$45.00 \$30.00 024.152.029 \$45.00 \$30.00 024.152.029 \$45.00 \$30.00 024.161.005 \$45.00 \$30.00 024.161.005 \$45.00 \$30.00 024.161	024.143.026	\$45.00	\$30.00	
024.143.031 \$45.00 \$30.00 024.143.033 \$45.00 \$30.00 024.151.006 \$45.00 \$30.00 024.151.016 \$45.00 \$30.00 024.151.017 \$45.00 \$30.00 024.151.026 \$45.00 \$30.00 024.151.027 \$45.00 \$30.00 024.151.027 \$45.00 \$30.00 024.151.033 \$45.00 \$30.00 024.151.033 \$45.00 \$30.00 024.152.013 \$45.00 \$30.00 024.152.013 \$45.00 \$30.00 024.152.017 \$45.00 \$30.00 024.152.028 \$45.00 \$30.00 024.152.029 \$45.00 \$30.00 024.152.029 \$45.00 \$30.00 024.161.005 \$45.00 \$30.00 024.161.005 \$45.00 \$30.00 024.161.005 \$45.00 \$30.00 024.161.005 \$45.00 \$30.00 024.161.005 \$45.00 \$30.00 024.161	024.143.029	\$45.00	\$30.00	
024.143.033 \$45.00 \$30.00 024.151.016 \$45.00 \$30.00 024.151.016 \$45.00 \$30.00 024.151.017 \$45.00 \$30.00 024.151.019 \$45.00 \$30.00 024.151.026 \$45.00 \$30.00 024.151.027 \$45.00 \$30.00 024.151.032 \$45.00 \$30.00 024.151.033 \$45.00 \$30.00 024.151.034 \$45.00 \$30.00 024.152.013 \$45.00 \$30.00 024.152.013 \$45.00 \$30.00 024.152.015 \$45.00 \$30.00 024.152.028 \$45.00 \$30.00 024.152.029 \$45.00 \$30.00 024.152.029 \$45.00 \$30.00 024.161.005 \$45.00 \$30.00 024.161.005 \$45.00 \$30.00 024.161.005 \$45.00 \$30.00 024.161.004 \$45.00 \$30.00 024.162.007 \$45.00 \$30.00 024.162	024.143.031	\$45.00		
024.151.006 \$45.00 \$30.00 024.151.017 \$45.00 \$30.00 024.151.019 \$45.00 \$30.00 024.151.026 \$45.00 \$30.00 024.151.027 \$45.00 \$30.00 024.151.027 \$45.00 \$30.00 024.151.032 \$45.00 \$30.00 024.151.033 \$45.00 \$30.00 024.152.033 \$45.00 \$30.00 024.152.013 \$45.00 \$30.00 024.152.013 \$45.00 \$30.00 024.152.017 \$45.00 \$30.00 024.152.028 \$45.00 \$30.00 024.152.028 \$45.00 \$30.00 024.152.028 \$45.00 \$30.00 024.152.028 \$45.00 \$30.00 024.151.005 \$45.00 \$30.00 024.152.017 \$45.00 \$30.00 024.152.028 \$45.00 \$30.00 024.152.029 \$45.00 \$30.00 024.161.024 \$45.00 \$30.00 024.162	024.143.033	\$45.00		
024.151.016 \$45.00 \$30.00 024.151.017 \$45.00 \$30.00 024.151.019 \$45.00 \$30.00 024.151.026 \$45.00 \$30.00 024.151.027 \$45.00 \$30.00 024.151.032 \$45.00 \$30.00 024.151.033 \$45.00 \$30.00 024.151.033 \$45.00 \$30.00 024.152.013 \$45.00 \$30.00 024.152.013 \$45.00 \$30.00 024.152.013 \$45.00 \$30.00 024.152.013 \$45.00 \$30.00 024.152.028 \$45.00 \$30.00 024.152.029 \$45.00 \$30.00 024.152.029 \$45.00 \$30.00 024.152.029 \$45.00 \$30.00 024.161.005 \$45.00 \$30.00 024.161.005 \$45.00 \$30.00 024.162.007 \$45.00 \$30.00 024.162.007 \$45.00 \$30.00 024.162.026 \$45.00 \$30.00 024.162				
024.151.017 \$45.00 \$30.00 024.151.026 \$45.00 \$30.00 024.151.027 \$45.00 \$30.00 024.151.032 \$45.00 \$30.00 024.151.032 \$45.00 \$30.00 024.151.033 \$45.00 \$30.00 024.151.034 \$45.00 \$30.00 024.152.013 \$45.00 \$30.00 024.152.015 \$45.00 \$30.00 024.152.015 \$45.00 \$30.00 024.152.015 \$45.00 \$30.00 024.152.029 \$45.00 \$30.00 024.152.029 \$45.00 \$30.00 024.152.029 \$45.00 \$30.00 024.152.029 \$45.00 \$30.00 024.151.005 \$45.00 \$30.00 024.161.005 \$45.00 \$30.00 024.161.024 \$45.00 \$30.00 024.162.003 \$45.00 \$30.00 024.162.025 \$45.00 \$30.00 024.162.025 \$45.00 \$30.00 024.162				
024.151.019 \$45.00 \$30.00 024.151.026 \$45.00 \$30.00 024.151.027 \$45.00 \$30.00 024.151.032 \$45.00 \$30.00 024.151.033 \$45.00 \$30.00 024.151.034 \$45.00 \$30.00 024.152.012 \$45.00 \$30.00 024.152.013 \$45.00 \$30.00 024.152.017 \$45.00 \$30.00 024.152.028 \$45.00 \$30.00 024.152.029 \$45.00 \$30.00 024.152.029 \$45.00 \$30.00 024.152.029 \$45.00 \$30.00 024.161.005 \$45.00 \$30.00 024.161.008 \$45.00 \$30.00 024.161.024 \$45.00 \$30.00 024.162.025 \$45.00 \$30.00 024.162.026 \$45.00 \$30.00 024.162.025 \$45.00 \$30.00 024.162.026 \$45.00 \$30.00 024.162.026 \$45.00 \$30.00 024.171				
024.151.026 \$45.00 \$30.00 024.151.027 \$45.00 \$30.00 024.151.032 \$45.00 \$30.00 024.151.033 \$45.00 \$30.00 024.151.034 \$45.00 \$30.00 024.152.013 \$45.00 \$30.00 024.152.013 \$45.00 \$30.00 024.152.013 \$45.00 \$30.00 024.152.017 \$45.00 \$30.00 024.152.028 \$45.00 \$30.00 024.152.029 \$45.00 \$30.00 024.152.029 \$45.00 \$30.00 024.152.029 \$45.00 \$30.00 024.151.008 \$45.00 \$30.00 024.161.005 \$45.00 \$30.00 024.161.024 \$45.00 \$30.00 024.162.003 \$45.00 \$30.00 024.162.009 \$45.00 \$30.00 024.162.025 \$45.00 \$30.00 024.162.026 \$45.00 \$30.00 024.162.026 \$45.00 \$30.00 024.171				
024.151.027 \$45.00 \$30.00 024.151.032 \$45.00 \$30.00 024.151.033 \$45.00 \$30.00 024.152.002 \$45.00 \$30.00 024.152.013 \$45.00 \$30.00 024.152.015 \$45.00 \$30.00 024.152.015 \$45.00 \$30.00 024.152.017 \$45.00 \$30.00 024.152.028 \$45.00 \$30.00 024.152.029 \$45.00 \$30.00 024.152.029 \$45.00 \$30.00 024.161.005 \$45.00 \$30.00 024.161.008 \$45.00 \$30.00 024.161.015 \$45.00 \$30.00 024.162.003 \$45.00 \$30.00 024.162.007 \$45.00 \$30.00 024.162.025 \$45.00 \$30.00 024.162.025 \$45.00 \$30.00 024.162.026 \$45.00 \$30.00 024.162.026 \$45.00 \$30.00 024.162.026 \$45.00 \$30.00 024.171				
024.151.032 \$45.00 \$30.00 024.151.033 \$45.00 \$30.00 024.151.034 \$45.00 \$30.00 024.152.013 \$45.00 \$30.00 024.152.013 \$45.00 \$30.00 024.152.015 \$45.00 \$30.00 024.152.017 \$45.00 \$30.00 024.152.028 \$45.00 \$30.00 024.152.029 \$45.00 \$30.00 024.152.029 \$45.00 \$30.00 024.161.005 \$45.00 \$30.00 024.161.008 \$45.00 \$30.00 024.161.015 \$45.00 \$30.00 024.162.03 \$45.00 \$30.00 024.162.04 \$45.00 \$30.00 024.162.05 \$45.00 \$30.00 024.162.06 \$45.00 \$30.00 024.162.026 \$45.00 \$30.00 024.162.026 \$45.00 \$30.00 024.162.026 \$45.00 \$30.00 024.171.012 \$45.00 \$30.00 024.171.024				
024.151.033 \$45.00 \$30.00 024.151.034 \$45.00 \$30.00 024.152.002 \$45.00 \$30.00 024.152.013 \$45.00 \$30.00 024.152.015 \$45.00 \$30.00 024.152.017 \$45.00 \$30.00 024.152.028 \$45.00 \$30.00 024.152.029 \$45.00 \$30.00 024.152.029 \$45.00 \$30.00 024.152.029 \$45.00 \$30.00 024.161.005 \$45.00 \$30.00 024.161.008 \$45.00 \$30.00 024.161.015 \$45.00 \$30.00 024.162.003 \$45.00 \$30.00 024.162.007 \$45.00 \$30.00 024.162.025 \$45.00 \$30.00 024.162.026 \$45.00 \$30.00 024.162.026 \$45.00 \$30.00 024.162.026 \$45.00 \$30.00 024.162.028 \$45.00 \$30.00 024.171.002 \$45.00 \$30.00 024.171				
024.151.034 \$45.00 \$30.00 024.152.002 \$45.00 \$30.00 024.152.013 \$45.00 \$30.00 024.152.015 \$45.00 \$30.00 024.152.017 \$45.00 \$30.00 024.152.028 \$45.00 \$30.00 024.152.029 \$45.00 \$30.00 024.161.005 \$45.00 \$30.00 024.161.005 \$45.00 \$30.00 024.161.005 \$45.00 \$30.00 024.161.015 \$45.00 \$30.00 024.162.003 \$45.00 \$30.00 024.162.003 \$45.00 \$30.00 024.162.003 \$45.00 \$30.00 024.162.026 \$45.00 \$30.00 024.162.026 \$45.00 \$30.00 024.162.026 \$45.00 \$30.00 024.171.002 \$45.00 \$30.00 024.171.02 \$45.00 \$30.00 024.171.02 \$45.00 \$30.00 024.171.02 \$45.00 \$30.00 024.171.02				
024.152.002 \$45.00 \$30.00 024.152.013 \$45.00 \$30.00 024.152.015 \$45.00 \$30.00 024.152.017 \$45.00 \$30.00 024.152.028 \$45.00 \$30.00 024.152.029 \$45.00 \$30.00 024.151.005 \$45.00 \$30.00 024.161.005 \$45.00 \$30.00 024.161.015 \$45.00 \$30.00 024.161.024 \$45.00 \$30.00 024.162.003 \$45.00 \$30.00 024.162.003 \$45.00 \$30.00 024.162.009 \$45.00 \$30.00 024.162.009 \$45.00 \$30.00 024.162.026 \$45.00 \$30.00 024.162.026 \$45.00 \$30.00 024.171.002 \$45.00 \$30.00 024.171.002 \$45.00 \$30.00 024.171.012 \$45.00 \$30.00 024.171.012 \$45.00 \$30.00 024.171.024 \$45.00 \$30.00 024.171				
024.152.013 \$45.00 \$30.00 024.152.015 \$45.00 \$30.00 024.152.017 \$45.00 \$30.00 024.152.028 \$45.00 \$30.00 024.152.029 \$45.00 \$30.00 024.151.005 \$45.00 \$30.00 024.161.005 \$45.00 \$30.00 024.161.008 \$45.00 \$30.00 024.161.015 \$45.00 \$30.00 024.162.003 \$45.00 \$30.00 024.162.007 \$45.00 \$30.00 024.162.007 \$45.00 \$30.00 024.162.025 \$45.00 \$30.00 024.162.025 \$45.00 \$30.00 024.162.025 \$45.00 \$30.00 024.162.026 \$45.00 \$30.00 024.171.009 \$45.00 \$30.00 024.171.009 \$45.00 \$30.00 024.171.012 \$45.00 \$30.00 024.171.024 \$45.00 \$30.00 024.171.029 \$45.00 \$30.00 024.171				
024.152.015 \$45.00 \$30.00 024.152.017 \$45.00 \$30.00 024.152.028 \$45.00 \$30.00 024.152.029 \$45.00 \$30.00 024.151.005 \$45.00 \$30.00 024.161.005 \$45.00 \$30.00 024.161.008 \$45.00 \$30.00 024.161.015 \$45.00 \$30.00 024.162.003 \$45.00 \$30.00 024.162.003 \$45.00 \$30.00 024.162.003 \$45.00 \$30.00 024.162.007 \$45.00 \$30.00 024.162.028 \$45.00 \$30.00 024.162.028 \$45.00 \$30.00 024.162.028 \$45.00 \$30.00 024.162.028 \$45.00 \$30.00 024.171.002 \$45.00 \$30.00 024.171.02 \$45.00 \$30.00 024.171.02 \$45.00 \$30.00 024.171.02 \$45.00 \$30.00 024.171.02 \$45.00 \$30.00 024.171.024				
024.152.017 \$45.00 \$30.00 024.152.028 \$45.00 \$30.00 024.152.029 \$45.00 \$30.00 024.161.005 \$45.00 \$30.00 024.161.008 \$45.00 \$30.00 024.161.008 \$45.00 \$30.00 024.161.008 \$45.00 \$30.00 024.161.024 \$45.00 \$30.00 024.162.003 \$45.00 \$30.00 024.162.007 \$45.00 \$30.00 024.162.009 \$45.00 \$30.00 024.162.025 \$45.00 \$30.00 024.162.026 \$45.00 \$30.00 024.162.026 \$45.00 \$30.00 024.162.028 \$45.00 \$30.00 024.171.002 \$45.00 \$30.00 024.171.002 \$45.00 \$30.00 024.171.002 \$45.00 \$30.00 024.171.012 \$45.00 \$30.00 024.171.029 \$45.00 \$30.00 024.171.012 \$45.00 \$30.00 024.171				
024.152.028 \$45.00 \$30.00 024.152.029 \$45.00 \$30.00 024.161.005 \$45.00 \$30.00 024.161.008 \$45.00 \$30.00 024.161.015 \$45.00 \$30.00 024.161.024 \$45.00 \$30.00 024.162.003 \$45.00 \$30.00 024.162.007 \$45.00 \$30.00 024.162.009 \$45.00 \$30.00 024.162.025 \$45.00 \$30.00 024.162.026 \$45.00 \$30.00 024.162.026 \$45.00 \$30.00 024.162.028 \$45.00 \$30.00 024.171.002 \$45.00 \$30.00 024.171.002 \$45.00 \$30.00 024.171.012 \$45.00 \$30.00 024.171.029 \$45.00 \$30.00 024.171.016 \$45.00 \$30.00 024.171.024 \$45.00 \$30.00 024.171.031 \$45.00 \$30.00 024.171.032 \$45.00 \$30.00 024.172				
024.152.029 \$45.00 \$30.00 024.161.005 \$45.00 \$30.00 024.161.008 \$45.00 \$30.00 024.161.015 \$45.00 \$30.00 024.161.024 \$45.00 \$30.00 024.162.003 \$45.00 \$30.00 024.162.007 \$45.00 \$30.00 024.162.007 \$45.00 \$30.00 024.162.026 \$45.00 \$30.00 024.162.026 \$45.00 \$30.00 024.162.028 \$45.00 \$30.00 024.162.028 \$45.00 \$30.00 024.171.002 \$45.00 \$30.00 024.171.002 \$45.00 \$30.00 024.171.012 \$45.00 \$30.00 024.171.029 \$45.00 \$30.00 024.171.024 \$45.00 \$30.00 024.171.030 \$45.00 \$30.00 024.171.031 \$45.00 \$30.00 024.171.032 \$45.00 \$30.00 024.171.031 \$45.00 \$30.00 024.171				
024.161.005 \$45.00 \$30.00 024.161.008 \$45.00 \$30.00 024.161.015 \$45.00 \$30.00 024.161.024 \$45.00 \$30.00 024.162.003 \$45.00 \$30.00 024.162.007 \$45.00 \$30.00 024.162.007 \$45.00 \$30.00 024.162.025 \$45.00 \$30.00 024.162.026 \$45.00 \$30.00 024.162.028 \$45.00 \$30.00 024.171.002 \$45.00 \$30.00 024.171.002 \$45.00 \$30.00 024.171.002 \$45.00 \$30.00 024.171.002 \$45.00 \$30.00 024.171.012 \$45.00 \$30.00 024.171.029 \$45.00 \$30.00 024.171.029 \$45.00 \$30.00 024.171.030 \$45.00 \$30.00 024.171.031 \$45.00 \$30.00 024.171.032 \$45.00 \$30.00 024.171.031 \$45.00 \$30.00 024.172				
024.161.008 \$45.00 \$30.00 024.161.015 \$45.00 \$30.00 024.161.024 \$45.00 \$30.00 024.162.003 \$45.00 \$30.00 024.162.007 \$45.00 \$30.00 024.162.009 \$45.00 \$30.00 024.162.025 \$45.00 \$30.00 024.162.026 \$45.00 \$30.00 024.162.028 \$45.00 \$30.00 024.171.002 \$45.00 \$30.00 024.171.002 \$45.00 \$30.00 024.171.002 \$45.00 \$30.00 024.171.002 \$45.00 \$30.00 024.171.012 \$45.00 \$30.00 024.171.024 \$45.00 \$30.00 024.171.024 \$45.00 \$30.00 024.171.024 \$45.00 \$30.00 024.171.030 \$45.00 \$30.00 024.171.031 \$45.00 \$30.00 024.171.032 \$45.00 \$30.00 024.172.030 \$45.00 \$30.00 024.172	024.152.029			
024.161.015 \$45.00 \$30.00 024.161.024 \$45.00 \$30.00 024.162.003 \$45.00 \$30.00 024.162.007 \$45.00 \$30.00 024.162.009 \$45.00 \$30.00 024.162.025 \$45.00 \$30.00 024.162.026 \$45.00 \$30.00 024.162.028 \$45.00 \$30.00 024.171.002 \$45.00 \$30.00 024.171.002 \$45.00 \$30.00 024.171.002 \$45.00 \$30.00 024.171.012 \$45.00 \$30.00 024.171.029 \$45.00 \$30.00 024.171.024 \$45.00 \$30.00 024.171.029 \$45.00 \$30.00 024.171.031 \$45.00 \$30.00 024.171.032 \$45.00 \$30.00 024.171.031 \$45.00 \$30.00 024.171.032 \$45.00 \$30.00 024.172.031 \$45.00 \$30.00 024.172.032 \$45.00 \$30.00 024.172	024.161.005	\$45.00	\$30.00	
024.161.024 \$45.00 \$30.00 024.162.003 \$45.00 \$30.00 024.162.007 \$45.00 \$30.00 024.162.009 \$45.00 \$30.00 024.162.025 \$45.00 \$30.00 024.162.026 \$45.00 \$30.00 024.162.028 \$45.00 \$30.00 024.171.002 \$45.00 \$30.00 024.171.009 \$45.00 \$30.00 024.171.012 \$45.00 \$30.00 024.171.029 \$45.00 \$30.00 024.171.024 \$45.00 \$30.00 024.171.030 \$45.00 \$30.00 024.171.031 \$45.00 \$30.00 024.171.032 \$45.00 \$30.00 024.171.031 \$45.00 \$30.00 024.171.032 \$45.00 \$30.00 024.172.031 \$45.00 \$30.00 024.172.032 \$45.00 \$30.00 024.172.030 \$30.00 \$30.00 024.172.031 \$45.00 \$30.00 024.172	024.161.008	\$45.00	\$30.00	
024.162.003 \$45.00 \$30.00 024.162.007 \$45.00 \$30.00 024.162.009 \$45.00 \$30.00 024.162.025 \$45.00 \$30.00 024.162.026 \$45.00 \$30.00 024.162.028 \$45.00 \$30.00 024.171.002 \$45.00 \$30.00 024.171.009 \$45.00 \$30.00 024.171.012 \$45.00 \$30.00 024.171.012 \$45.00 \$30.00 024.171.012 \$45.00 \$30.00 024.171.016 \$45.00 \$30.00 024.171.024 \$45.00 \$30.00 024.171.029 \$45.00 \$30.00 024.171.030 \$45.00 \$30.00 024.171.031 \$45.00 \$30.00 024.171.032 \$45.00 \$30.00 024.172.030 \$45.00 \$30.00 024.172.030 \$45.00 \$30.00 024.172.030 \$45.00 \$30.00 024.172.032 \$45.00 \$30.00 024.172	024.161.015	\$45.00	\$30.00	
024.162.007 \$45.00 \$30.00 024.162.009 \$45.00 \$30.00 024.162.025 \$45.00 \$30.00 024.162.026 \$45.00 \$30.00 024.162.028 \$45.00 \$30.00 024.171.002 \$45.00 \$30.00 024.171.009 \$45.00 \$30.00 024.171.012 \$45.00 \$30.00 024.171.012 \$45.00 \$30.00 024.171.012 \$45.00 \$30.00 024.171.024 \$45.00 \$30.00 024.171.029 \$45.00 \$30.00 024.171.029 \$45.00 \$30.00 024.171.021 \$45.00 \$30.00 024.171.022 \$45.00 \$30.00 024.171.023 \$45.00 \$30.00 024.171.031 \$45.00 \$30.00 024.172.032 \$45.00 \$30.00 024.172.030 \$45.00 \$30.00 024.172.031 \$45.00 \$30.00 024.172.032 \$45.00 \$30.00 024.172	024.161.024	\$45.00	\$30.00	
024.162.009\$45.00\$30.00024.162.025\$45.00\$30.00024.162.026\$45.00\$30.00024.162.028\$45.00\$30.00024.171.002\$45.00\$30.00024.171.012\$45.00\$30.00024.171.012\$45.00\$30.00024.171.016\$45.00\$30.00024.171.024\$45.00\$30.00024.171.029\$45.00\$30.00024.171.030\$45.00\$30.00024.171.031\$45.00\$30.00024.171.032\$45.00\$30.00024.172.007\$45.00\$30.00024.172.009\$45.00\$30.00024.172.011\$45.00\$30.00024.172.022\$45.00\$30.00024.172.030\$45.00\$30.00024.172.031\$45.00\$30.00024.172.032\$45.00\$30.00024.172.035\$45.00\$30.00024.172.036\$45.00\$30.00024.172.037\$45.00\$30.00024.172.038\$45.00\$30.00024.172.039\$45.00\$30.00024.172.031\$45.00\$30.00024.172.032\$45.00\$30.00024.172.035\$45.00\$30.00024.172.035\$45.00\$30.00024.181.005\$45.00\$30.00024.181.051\$45.00\$30.00024.181.051\$45.00\$30.00024.181.051\$45.00\$30.00024.181.051\$45.00\$30.00	024.162.003	\$45.00	\$30.00	
024.162.009\$45.00\$30.00024.162.025\$45.00\$30.00024.162.026\$45.00\$30.00024.162.028\$45.00\$30.00024.171.002\$45.00\$30.00024.171.012\$45.00\$30.00024.171.012\$45.00\$30.00024.171.016\$45.00\$30.00024.171.024\$45.00\$30.00024.171.029\$45.00\$30.00024.171.030\$45.00\$30.00024.171.031\$45.00\$30.00024.171.032\$45.00\$30.00024.172.007\$45.00\$30.00024.172.009\$45.00\$30.00024.172.011\$45.00\$30.00024.172.022\$45.00\$30.00024.172.030\$45.00\$30.00024.172.031\$45.00\$30.00024.172.032\$45.00\$30.00024.172.035\$45.00\$30.00024.172.036\$45.00\$30.00024.172.037\$45.00\$30.00024.172.038\$45.00\$30.00024.172.039\$45.00\$30.00024.172.031\$45.00\$30.00024.172.032\$45.00\$30.00024.172.035\$45.00\$30.00024.172.035\$45.00\$30.00024.181.005\$45.00\$30.00024.181.051\$45.00\$30.00024.181.051\$45.00\$30.00024.181.051\$45.00\$30.00024.181.051\$45.00\$30.00	024.162.007	\$45.00	\$30.00	
024.162.026 \$45.00 \$30.00 024.162.028 \$45.00 \$30.00 024.171.002 \$45.00 \$30.00 024.171.009 \$45.00 \$30.00 024.171.012 \$45.00 \$30.00 024.171.012 \$45.00 \$30.00 024.171.016 \$45.00 \$30.00 024.171.024 \$45.00 \$30.00 024.171.029 \$45.00 \$30.00 024.171.030 \$45.00 \$30.00 024.171.031 \$45.00 \$30.00 024.171.032 \$45.00 \$30.00 024.172.007 \$45.00 \$30.00 024.172.007 \$45.00 \$30.00 024.172.009 \$45.00 \$30.00 024.172.011 \$45.00 \$30.00 024.172.022 \$45.00 \$30.00 024.172.030 \$45.00 \$30.00 024.172.031 \$45.00 \$30.00 024.172.032 \$45.00 \$30.00 024.172.031 \$45.00 \$30.00 024.172	024.162.009		\$30.00	
024.162.028 \$45.00 \$30.00 024.171.002 \$45.00 \$30.00 024.171.009 \$45.00 \$30.00 024.171.012 \$45.00 \$30.00 024.171.012 \$45.00 \$30.00 024.171.016 \$45.00 \$30.00 024.171.024 \$45.00 \$30.00 024.171.029 \$45.00 \$30.00 024.171.030 \$45.00 \$30.00 024.171.031 \$45.00 \$30.00 024.171.032 \$45.00 \$30.00 024.171.031 \$45.00 \$30.00 024.172.007 \$45.00 \$30.00 024.172.007 \$45.00 \$30.00 024.172.011 \$45.00 \$30.00 024.172.022 \$45.00 \$30.00 024.172.024 \$45.00 \$30.00 024.172.030 \$45.00 \$30.00 024.172.032 \$45.00 \$30.00 024.172.032 \$45.00 \$30.00 024.172.035 \$45.00 \$30.00 024.181	024.162.025	\$45.00	\$30.00	
024.171.002\$45.00\$30.00024.171.019\$45.00\$30.00024.171.012\$45.00\$30.00024.171.016\$45.00\$30.00024.171.024\$45.00\$30.00024.171.029\$45.00\$30.00024.171.030\$45.00\$30.00024.171.031\$45.00\$30.00024.171.032\$45.00\$30.00024.172.007\$45.00\$30.00024.172.009\$45.00\$30.00024.172.011\$45.00\$30.00024.172.022\$45.00\$30.00024.172.030\$45.00\$30.00024.172.031\$45.00\$30.00024.172.031\$45.00\$30.00024.172.031\$45.00\$30.00024.172.031\$45.00\$30.00024.172.031\$45.00\$30.00024.172.031\$45.00\$30.00024.172.031\$45.00\$30.00024.172.032\$45.00\$30.00024.172.033\$45.00\$30.00024.172.034\$45.00\$30.00024.172.035\$45.00\$30.00024.181.005\$45.00\$30.00024.181.045\$45.00\$30.00024.181.051\$45.00\$30.00	024.162.026	\$45.00	\$30.00	
024.171.002\$45.00\$30.00024.171.019\$45.00\$30.00024.171.012\$45.00\$30.00024.171.016\$45.00\$30.00024.171.024\$45.00\$30.00024.171.029\$45.00\$30.00024.171.030\$45.00\$30.00024.171.031\$45.00\$30.00024.171.032\$45.00\$30.00024.172.007\$45.00\$30.00024.172.009\$45.00\$30.00024.172.011\$45.00\$30.00024.172.022\$45.00\$30.00024.172.030\$45.00\$30.00024.172.031\$45.00\$30.00024.172.031\$45.00\$30.00024.172.031\$45.00\$30.00024.172.031\$45.00\$30.00024.172.031\$45.00\$30.00024.172.031\$45.00\$30.00024.172.031\$45.00\$30.00024.172.032\$45.00\$30.00024.172.033\$45.00\$30.00024.172.034\$45.00\$30.00024.172.035\$45.00\$30.00024.181.005\$45.00\$30.00024.181.045\$45.00\$30.00024.181.051\$45.00\$30.00	024.162.028	\$45.00	\$30.00	
024.171.009\$45.00\$30.00024.171.012\$45.00\$30.00024.171.016\$45.00\$30.00024.171.024\$45.00\$30.00024.171.029\$45.00\$30.00024.171.030\$45.00\$30.00024.171.031\$45.00\$30.00024.171.032\$45.00\$30.00024.172.007\$45.00\$30.00024.172.009\$45.00\$30.00024.172.011\$45.00\$30.00024.172.022\$45.00\$30.00024.172.030\$45.00\$30.00024.172.032\$45.00\$30.00024.172.035\$45.00\$30.00024.172.035\$45.00\$30.00024.172.035\$45.00\$30.00024.172.035\$45.00\$30.00024.181.005\$45.00\$30.00024.181.051\$45.00\$30.00				
024.171.012\$45.00\$30.00024.171.016\$45.00\$30.00024.171.024\$45.00\$30.00024.171.029\$45.00\$30.00024.171.030\$45.00\$30.00024.171.031\$45.00\$30.00024.171.032\$45.00\$30.00024.172.007\$45.00\$30.00024.172.009\$45.00\$30.00024.172.011\$45.00\$30.00024.172.022\$45.00\$30.00024.172.030\$30.00\$30.00024.172.031\$45.00\$30.00024.172.032\$45.00\$30.00024.172.035\$45.00\$30.00024.172.035\$45.00\$30.00024.172.035\$45.00\$30.00024.181.005\$45.00\$30.00024.181.051\$45.00\$30.00024.181.051\$45.00\$30.00				
024.171.016\$45.00\$30.00024.171.024\$45.00\$30.00024.171.029\$45.00\$30.00024.171.030\$45.00\$30.00024.171.031\$45.00\$30.00024.171.032\$45.00\$30.00024.172.007\$45.00\$30.00024.172.009\$45.00\$30.00024.172.011\$45.00\$30.00024.172.022\$45.00\$30.00024.172.030\$45.00\$30.00024.172.032\$45.00\$30.00024.172.035\$45.00\$30.00024.172.035\$45.00\$30.00024.181.005\$45.00\$30.00024.181.051\$45.00\$30.00				
024.171.024\$45.00\$30.00024.171.029\$45.00\$30.00024.171.030\$45.00\$30.00024.171.031\$45.00\$30.00024.171.032\$45.00\$30.00024.172.007\$45.00\$30.00024.172.011\$45.00\$30.00024.172.022\$45.00\$30.00024.172.023\$45.00\$30.00024.172.024\$45.00\$30.00024.172.030\$45.00\$30.00024.172.032\$45.00\$30.00024.172.035\$45.00\$30.00024.181.005\$45.00\$30.00024.181.051\$45.00\$30.00				
024.171.029\$45.00\$30.00024.171.030\$45.00\$30.00024.171.031\$45.00\$30.00024.171.032\$45.00\$30.00024.172.007\$45.00\$30.00024.172.011\$45.00\$30.00024.172.022\$45.00\$30.00024.172.023\$45.00\$30.00024.172.024\$45.00\$30.00024.172.030\$45.00\$30.00024.172.032\$45.00\$30.00024.172.035\$45.00\$30.00024.181.005\$45.00\$30.00024.181.051\$45.00\$30.00024.181.051\$45.00\$30.00				
024.171.030\$45.00\$30.00024.171.031\$45.00\$30.00024.171.032\$45.00\$30.00024.172.007\$45.00\$30.00024.172.011\$45.00\$30.00024.172.022\$45.00\$30.00024.172.024\$45.00\$30.00024.172.030\$45.00\$30.00024.172.032\$45.00\$30.00024.172.035\$45.00\$30.00024.172.035\$45.00\$30.00024.172.035\$45.00\$30.00024.181.005\$45.00\$30.00024.181.051\$45.00\$30.00024.181.051\$45.00\$30.00				
024.171.031\$45.00\$30.00024.171.032\$45.00\$30.00024.172.007\$45.00\$30.00024.172.011\$45.00\$30.00024.172.022\$45.00\$30.00024.172.024\$45.00\$30.00024.172.030\$45.00\$30.00024.172.032\$45.00\$30.00024.172.035\$45.00\$30.00024.181.005\$45.00\$30.00024.181.051\$45.00\$30.00024.181.051\$45.00\$30.00024.181.051\$45.00\$30.00024.181.051\$45.00\$30.00				
024.171.032\$45.00\$30.00024.172.007\$45.00\$30.00024.172.009\$45.00\$30.00024.172.011\$45.00\$30.00024.172.022\$45.00\$30.00024.172.024\$45.00\$30.00024.172.030\$45.00\$30.00024.172.032\$45.00\$30.00024.172.035\$45.00\$30.00024.181.005\$45.00\$30.00024.181.051\$45.00\$30.00024.181.051\$45.00\$30.00				
024.172.007\$45.00\$30.00024.172.009\$45.00\$30.00024.172.011\$45.00\$30.00024.172.022\$45.00\$30.00024.172.024\$45.00\$30.00024.172.030\$45.00\$30.00024.172.032\$45.00\$30.00024.172.035\$45.00\$30.00024.181.005\$45.00\$30.00024.181.045\$45.00\$30.00024.181.051\$45.00\$30.00				
024.172.009\$45.00\$30.00024.172.011\$45.00\$30.00024.172.022\$45.00\$30.00024.172.024\$45.00\$30.00024.172.030\$45.00\$30.00024.172.032\$45.00\$30.00024.172.035\$45.00\$30.00024.181.005\$45.00\$30.00024.181.045\$45.00\$30.00024.181.051\$45.00\$30.00				
024.172.011\$45.00\$30.00024.172.022\$45.00\$30.00024.172.024\$45.00\$30.00024.172.030\$45.00\$30.00024.172.032\$45.00\$30.00024.172.035\$45.00\$30.00024.181.005\$45.00\$30.00024.181.045\$45.00\$30.00024.181.051\$45.00\$30.00				
024.172.022\$45.00\$30.00024.172.024\$45.00\$30.00024.172.030\$45.00\$30.00024.172.032\$45.00\$30.00024.172.035\$45.00\$30.00024.181.005\$45.00\$30.00024.181.045\$45.00\$30.00024.181.051\$45.00\$30.00				
024.172.024\$45.00\$30.00024.172.030\$45.00\$30.00024.172.032\$45.00\$30.00024.172.035\$45.00\$30.00024.181.005\$45.00\$30.00024.181.045\$45.00\$30.00024.181.051\$45.00\$30.00				
024.172.030\$45.00\$30.00024.172.032\$45.00\$30.00024.172.035\$45.00\$30.00024.181.005\$45.00\$30.00024.181.045\$45.00\$30.00024.181.051\$45.00\$30.00				
024.172.032\$45.00\$30.00024.172.035\$45.00\$30.00024.181.005\$45.00\$30.00024.181.045\$45.00\$30.00024.181.051\$45.00\$30.00	024.172.024			
024.172.035 \$45.00 \$30.00 024.181.005 \$45.00 \$30.00 024.181.045 \$45.00 \$30.00 024.181.051 \$45.00 \$30.00	024.172.030	\$45.00	\$30.00	
024.181.005 \$45.00 \$30.00 024.181.045 \$45.00 \$30.00 024.181.051 \$45.00 \$30.00	024.172.032	\$45.00	\$30.00	
024.181.005 \$45.00 \$30.00 024.181.045 \$45.00 \$30.00 024.181.051 \$45.00 \$30.00	024.172.035	\$45.00	\$30.00	
024.181.045 \$45.00 \$30.00 024.181.051 \$45.00 \$30.00				
024.181.051 \$45.00 \$30.00				
UZ4.181.054 545.00 \$30.00	024.181.054	\$45.00	\$30.00	

Parcel	Water Available	Wastewater Available	
024.182.022	\$45.00	\$30.00	
024.182.023	\$45.00	\$30.00	
024.182.032	\$45.00	\$30.00	
024.182.039	\$45.00	\$30.00	
024.182.047	\$45.00	\$30.00	
024.182.051	\$45.00	\$30.00	
024.182.052	\$45.00	\$30.00	
024.182.055	\$45.00	\$30.00	
024.191.046	\$45.00	\$30.00	
024.191.047	\$45.00	\$30.00	
024.191.051	\$45.00	\$30.00	
024.191.051	\$45.00	\$30.00	
024.191.052	\$45.00	\$30.00	
024.191.054	\$45.00	\$30.00	
024.191.055	\$45.00	\$30.00	
024.191.061	\$45.00	\$30.00	
024.191.062	\$45.00	\$30.00	
024.191.063	\$45.00	\$30.00	
024.201.009	\$45.00	\$30.00	
024.201.017	\$45.00	\$30.00	
024.201.023	\$45.00	\$30.00	
024.201.024	\$45.00	\$30.00	
024.202.017	\$45.00	\$30.00	
024.202.021	\$45.00	\$30.00	
024.202.022	\$45.00	\$30.00	
024.202.022	\$45.00	\$30.00	
024.211.003	\$45.00	\$30.00	
	\$45.00		
024.211.014		\$30.00	
024.211.022	\$45.00	\$30.00	
024.211.036	\$45.00	\$30.00	
024.211.037	\$45.00	\$30.00	
024.212.005	\$45.00	\$30.00	
024.212.014	\$45.00	\$30.00	
024.212.024	\$45.00	\$30.00	
024.221.003	\$45.00	\$30.00	
024.221.017	\$45.00	\$30.00	
024.221.019	\$45.00	\$30.00	
024.221.033	\$45.00	\$30.00	
024.221.034	\$45.00	\$30.00	
024.221.036	\$45.00	\$30.00	
024.221.037	\$45.00	\$30.00	
024.221.037	\$45.00	\$30.00	
024.221.039	\$45.00	\$30.00	
024.222.003	\$45.00	\$30.00	
024.222.005	\$45.00	\$30.00	
024.222.010	\$45.00	\$30.00	
024.222.011	\$45.00	\$30.00	
024.222.015	\$45.00	\$30.00	
024.222.016	\$45.00	\$30.00	
024.222.021	\$45.00	\$30.00	
024.222.022	\$45.00	\$30.00	
024.222.024	\$45.00	\$30.00	
024.222.025	\$45.00	\$30.00	
024.222.026	\$45.00	\$30.00	
024.222.027	\$45.00	\$30.00	
024.222.027	\$45.00	\$30.00	
024.222.028		\$30.00	
024.231.007	\$45.00	\$3U.UU	

Parcel	Water Available	Wastewater Available	
024.231.010	\$45.00	\$30.00	
024.231.019	\$45.00	\$30.00	
024.231.027	\$45.00	\$30.00	
024.231.034	\$45.00	\$30.00	
024.231.043	\$45.00	\$30.00	
024.231.047	\$45.00	\$30.00	
024.231.048	\$45.00	\$30.00	
024.241.010	\$45.00	\$30.00	
024.241.023	\$45.00	\$30.00	
024.241.024	\$45.00	\$30.00	
024.241.030	\$45.00	\$30.00	
024.241.030	\$45.00	\$30.00	
024.242.002	\$45.00	\$30.00	
024.242.005	\$45.00	\$30.00	
024.242.012	\$45.00	\$30.00	
024.242.045	\$45.00	\$30.00	
024.242.047	\$45.00	\$30.00	
024.242.049	\$45.00	\$30.00	
024.242.050	\$45.00	\$30.00	
024.242.056	\$45.00	\$30.00	
024.242.057	\$45.00	\$30.00	
024.243.002	\$45.00	\$30.00	
024.243.005	\$45.00	\$30.00	
024.243.015	\$45.00	\$30.00	
024.243.016	\$45.00	\$30.00	
024.243.017	\$45.00	\$30.00	
024.243.017	\$45.00	\$30.00	
	\$45.00		
024.243.027		\$30.00	
024.243.031	\$45.00	\$30.00	
024.243.040	\$45.00	\$30.00	
024.243.048	\$45.00	\$30.00	
024.243.051	\$45.00	\$30.00	
024.243.053	\$45.00	\$30.00	
024.243.055	\$45.00	\$30.00	
024.243.060	\$45.00	\$30.00	
024.243.062	\$45.00	\$30.00	
024.243.063	\$45.00	\$30.00	
024.243.064	\$45.00	\$30.00	
024.243.065	\$45.00	\$30.00	
024.243.066	\$45.00	\$30.00	
024.252.010	\$45.00	\$30.00	
024.252.010	\$45.00	\$30.00	
024.252.012	\$45.00	\$30.00	
024.252.014	\$45.00	\$30.00	
024.252.015	\$45.00	\$30.00	
024.252.020	\$45.00	\$30.00	
024.252.025	\$45.00	\$30.00	
024.252.034	\$45.00	\$30.00	
024.252.036	\$45.00	\$30.00	
024.252.040	\$45.00	\$30.00	
024.252.041	\$45.00	\$30.00	
024.252.044	\$45.00	\$30.00	
024.252.045	\$45.00	\$30.00	
024.253.009	\$45.00	\$30.00	
024.253.013	\$45.00	\$30.00	
024.253.015	\$45.00	\$30.00	
024.253.018	\$45.00	\$30.00	

Parcel	Water Available	Wastewater Available	
024.261.015	\$45.00	\$30.00	
024.261.021	\$45.00	\$30.00	
024.261.031	\$45.00	\$30.00	
024.261.036	\$45.00	\$30.00	
024.261.037	\$45.00	\$30.00	
024.261.038	\$45.00	\$30.00	
024.262.013	\$45.00	\$30.00	
024.262.015	\$45.00	\$30.00	
024.262.039	\$45.00	\$30.00	
024.262.042	\$45.00	\$30.00	
024.271.002	\$45.00	\$30.00	
024.271.017	\$45.00	\$30.00	
024.271.024	\$45.00	\$30.00	
024.271.024	\$45.00	\$30.00	
	\$45.00	\$30.00	
024.272.010			
024.272.015	\$45.00	\$30.00	
024.272.016	\$45.00	\$30.00	
024.272.019	\$45.00	\$30.00	
024.272.025	\$45.00	\$30.00	
024.272.026	\$45.00	\$30.00	
024.272.027	\$45.00	\$30.00	
024.272.028	\$45.00	\$30.00	
024.272.029	\$45.00	\$30.00	
024.272.031	\$45.00	\$30.00	
024.272.032	\$45.00	\$30.00	
024.273.009	\$45.00	\$30.00	
024.273.010	\$45.00	\$30.00	
024.273.014	\$45.00	\$30.00	
024.273.018	\$45.00	\$30.00	
024.273.024	\$45.00	\$30.00	
024.273.024	\$45.00	\$30.00	
024.275.029	\$45.00	\$30.00	
024.281.016	\$45.00	\$30.00	
024.281.018	\$45.00	\$30.00	
024.281.023	\$45.00	\$30.00	
024.281.029	\$45.00	\$30.00	
024.281.033	\$45.00	\$30.00	
024.282.006	\$45.00	\$30.00	
024.282.011	\$45.00	\$30.00	
024.282.017	\$45.00	\$30.00	
024.282.018	\$45.00	\$30.00	
024.282.026	\$45.00	\$30.00	
024.282.030	\$45.00	\$30.00	
024.282.031	\$45.00	\$30.00	
024.282.036	\$45.00	\$30.00	
024.282.038	\$45.00	\$30.00	
024.282.039	\$45.00	\$30.00	
024.282.040	\$45.00	\$30.00	
024.282.043	\$45.00	\$30.00	
024.282.043	\$45.00	\$30.00	
024.282.045	\$45.00	\$30.00	
024.291.003	\$45.00	\$30.00	
024.291.014	\$45.00	\$30.00	
024.291.033	\$45.00	\$30.00	
024.291.037	\$45.00	\$30.00	
024.291.038	\$45.00	\$30.00	
024.291.039	\$45.00	\$30.00	

Parcel	Water Available	Wastewater Available	
024.301.014	\$45.00	\$30.00	
024.301.022	\$45.00	\$30.00	
024.301.025	\$45.00	\$30.00	
024.301.028	\$49.04 \$30.00		
024.301.033	\$45.00	\$30.00	
024.311.001	\$45.00	\$30.00	
024.311.038	\$45.00	\$30.00	
024.311.040	\$45.00	\$30.00	
024.311.041	\$45.00	\$30.00	
024.311.042	\$45.00	\$30.00	
024.312.005	\$45.00	\$30.00	
024.312.024	\$45.00	\$30.00	
024.312.024	\$45.00	\$30.00	
024.312.020	\$45.00	\$30.00	
024.312.038	\$45.00		
		\$30.00	
024.321.014	\$45.00	\$30.00	
024.321.031	\$45.00	\$30.00	
024.321.035	\$45.00	\$30.00	
024.321.036	\$45.00	\$30.00	
024.331.008	\$45.00	\$30.00	
024.331.014	\$45.00	\$30.00	
024.331.015	\$45.00	\$30.00	
024.331.016	\$45.00	\$30.00	
024.331.018	\$45.00	\$30.00	
024.331.020	\$45.00	\$30.00	
024.331.026	\$45.00	\$30.00	
024.331.027	\$45.00	\$30.00	
024.331.031	\$45.00	\$30.00	
024.332.008	\$45.00	\$30.00	
024.332.010	\$45.00	\$30.00	
024.332.016	\$45.00	\$30.00	
024.332.021	\$45.00	\$30.00	
024.332.025	\$45.00	\$30.00	
024.332.027	\$45.00	\$30.00	
024.332.028	\$45.00	\$30.00	
024.332.029	\$45.00	\$30.00	
024.341.005	\$45.00	\$30.00	
024.341.008	\$45.00	\$30.00	
024.341.010	\$45.00	\$30.00	
	\$45.00		
024.341.011		\$30.00	
024.341.016	\$45.00	\$30.00	
024.341.022	\$45.00	\$30.00	
024.341.023	\$45.00	\$30.00	
024.341.024	\$45.00	\$30.00	
024.341.026	\$45.00	\$30.00	
024.341.027	\$45.00	\$30.00	
024.341.028	\$45.00	\$30.00	
024.341.031	\$45.00	\$30.00	
024.341.035	\$45.00	\$30.00	
024.341.038	\$45.00	\$30.00	
024.342.005	\$45.00	\$30.00	
024.342.006	\$45.00	\$30.00	
024.342.011	\$45.00	\$30.00	
024.342.013	\$45.00	\$30.00	
024.342.016	\$45.00	\$30.00	
024.342.018	\$45.00	\$30.00	
024.342.019	\$45.00	\$30.00	
024.342.013	Ş 4 5.00	\$30.00	

Parcel	Water Available	Wastewater Available	
024.342.021	\$45.00	\$30.00	
024.342.024	\$45.00	\$30.00	
024.351.002	\$45.00	\$30.00	
024.351.003	\$45.00	\$30.00	
024.352.004	\$45.00	\$30.00	
024.352.009	\$45.00	\$30.00	
024.352.010	\$45.00	\$30.00	
024.352.012	\$45.00	\$30.00	
024.352.014	\$45.00	\$30.00	
024.352.015	\$45.00	\$30.00	
024.353.006	\$45.00	\$30.00	
024.353.015	\$45.00	\$30.00	
024.353.032	\$45.00	\$30.00	
024.353.035	\$45.00	\$30.00	
024.353.036	\$45.00	\$30.00	
024.353.038	\$45.00	\$30.00	
024.353.039	\$45.00	\$30.00	
024.353.040	\$45.00	\$30.00	
024.353.044	\$45.00	\$30.00	
024.353.046	\$45.00	\$30.00	
024.353.047	\$45.00	\$30.00	
024.353.048	\$45.00	\$30.00	
024.353.049	\$45.00	\$30.00	
024.353.055	\$45.00	\$30.00	
024.354.009	\$45.00	\$30.00	
024.361.014	\$45.00	\$30.00	
024.361.020	\$45.00	\$30.00	
024.361.024	\$45.00	\$30.00	
024.361.032	\$45.00	\$30.00	
024.361.033	\$45.00	\$30.00	
024.361.034	\$45.00	\$30.00	
024.362.005	\$45.00	\$30.00	
024.362.009	\$45.00	\$30.00	
024.362.021	\$45.00	\$30.00	
024.362.022	\$45.00	\$30.00	
024.362.023	\$45.00	\$30.00	
024.363.003	\$45.00	\$30.00	
024.363.004	\$45.00	\$30.00	
024.363.009	\$45.00	\$30.00	
024.371.010	\$45.00	\$30.00	
024.371.015	\$45.00	\$30.00	
024.371.016	\$45.00	\$30.00	
024.371.017	\$45.00	\$30.00	
024.371.018	\$45.00	\$30.00	
024.371.018	\$45.00	\$30.00	
024.371.020	\$45.00	\$30.00	
024.371.035	\$45.00	\$30.00	
024.372.018	\$45.00	\$30.00	
024.381.003	\$45.00	\$30.00	
024.381.012	\$45.00	\$30.00	
024.381.013	\$45.00	\$30.00	
024.381.014	\$45.00	\$30.00	
024.381.015	\$45.00	\$30.00	
024.381.018	\$45.00	\$30.00	
	Ć45.00	\$30.00	
024.381.019	\$45.00	\$50.00	
024.381.019 024.381.020	\$45.00	\$30.00	

Parcel	Water Available	Wastewater Available	
024.382.012	\$45.00	\$30.00	
024.382.020	\$45.00	\$30.00	
024.382.021	\$45.00	\$30.00	
024.382.022	\$45.00	\$30.00	
024.383.005	\$45.00	\$30.00	
024.383.007	\$45.00	\$30.00	
024.383.010	\$45.00	\$30.00	
024.383.019	\$45.00	\$30.00	
3941 Parcels	\$177,518.64	\$115,431.50	

CAMBRIA COMMUNITY SERVICES DISTRICT

TO:	Board of Directors		AGENDA NO. 9.A.
FROM:	Jerry Gruber, General Ma	nager	
Meeting Date	e: May 22, 2014	Subject:	Consideration and Preliminary Review of 2014 Water and Sewer Rate Increases, Review of Draft 2014 Water and Sewer Rate Increase Notice in Compliance with Proposition 218, and Review of 2009 Guidelines for Protests for Proposition 218 Hearing

RECOMMENDATIONS:

It is recommended that the Board of Directors continue its consideration of the 2014 Water and Sewer Rate increases that were initially presented at the May 19, 2014 Special Meeting. A Draft Notice for the proposed Water and Sewer Rate increases has also been prepared for Board discussion and consideration. The 2009 Guidelines for the Submission and Tabulation of Protests for the Proposition 218 Process are also being presented to the Board for review.

FISCAL IMPACT:

The proposed increases are required to provide safe and reliable water and sewer services to the citizens of Cambria due to increasing operational, maintenance, and repair costs, as well as to provide revenue necessary to fund the cost of the Emergency Water Supply Project.

DISCUSSION:

The CCSD has previously retained Bartle Wells and Associates to prepare a study of the District's water and sewer rates. In addition, in order to address the declared Stage 3 Water Shortage Condition, an Emergency Water Supply Project is being developed and will soon be under construction. The need to finance the costs associated with the Emergency Water Supply Project has required accelerating the process of seeking to adjust the CCSD's water and sewer rates.

The proposed increases are necessary in order for the CCSD to continue to provide safe and reliable water and sewer services to the citizens of Cambria due to increasing operational, maintenance, and repair costs, as well as to provide revenue necessary to fund the cost of the Emergency Water Supply Project. It should also be noted that the CCSD is applying for grant funding in an effort to provide some of the funds needed for the Emergency Water Supply Project. To the extent that the CCSD is successful in securing grant funding, the water rates are proposed to be structured so that they will be reduced proportionally to any grant funds that are received.

This staff report was written and is being distributed prior to May 19, 2014 Special Meeting at which the Board and community will hear presentations on the proposed water and sewer rate increases. Accordingly, this item is on the Board's regular meeting agenda to allow an opportunity for further discussion and direction. Another Special Meeting is being scheduled for May 29, 2014 at which staff will be asking the Board to provide its preliminary approval of the maximum proposed rate increases and provide direction to commence the process under Proposition 218 and hold the required public hearing at which protests can be made and considered and final action on the rates can be taken.

In addition, the Proposition 218 process requires that a Notice must be sent to all property owners and customers 45 days before the public hearing. The Notice is required to contain information regarding the amount of the proposed increases to water and sewer rates, the basis upon which the amount of the proposed increases to water and sewer rates was calculated, and the way to protest the proposed increases to water and sewer rates. A draft Notice is in the process of being prepared and will be distributed to the Board of Directors prior to the May 22 meeting.

Also, in order to provide an orderly process and avoid any confusion regarding protest procedures, the last time the CCSD conducted a Proposition 218 rate increase proceeding the Board of Directors adopted Resolution 14-2009, which provided guidelines for submitting and tabulating protests. A copy of Resolution 14-2009 is attached for the Board's reference. The 2009 procedures can again be used for the upcoming process, however, staff will continue to review them and to the extent any changes are needed they can be accomplished prior to the public hearing, which is tentatively scheduled to take place at the Board's July 24, 2014 meeting.

Attachment: Resol	ution 14-2009					
BOARD ACTION:	Date	Approved:	Denied: _			
UNANIMOUS:	BAHRINGER		THOMPSON	CLIFT	RICE	



RESOLUTION 14-2009 APRIL 23, 2009

A RESOLUTION OF THE BOARD OF DIRECTORS OF THE CAMBRIA COMMUNITY SERVICES DISTRICT ADOPTING GUIDELINES FOR THE SUBMISSION AND TABULATION OF PROTESTS IN CONNECTION WITH RATE HEARINGS CONDUCTED PURSUANT TO ARTICLE XIIID, SECTION 6, OF THE CALIFORNIA CONSTITUTION, AND RELATED NOTICING

WHEREAS, Article XIIID, Section 6 of the California Constitution requires the Board of Directors of the Cambria Community Services District (CCSD) to consider written protests to certain proposed increases to utility charges; and

WHEREAS, this constitutional provision does not offer specific guidance as to who is allowed to submit protests, how written protests are to be submitted, or how the CCSD is to tabulate the protests; and

WHEREAS, for purposes of determining protests, Government Code Section 53755(b) provides for one written protest per parcel, and Government Code Section 53750(g) provides that identified parcels are those parcels that an agency has identified as a parcel upon which a proposed fee or charge is to be imposed; and

WHEREAS, to implement these provisions, and given the history of subdivision and development in Cambria, where the CCSD serves customers owning Assessor Parcel Numbers (APN) with more than one lot and the CCSD also serves customers with more than one APN, the attached Guidelines provide that a majority protest is to be determined based upon the number of parcels with active accounts served by the CCSD on the date of the public hearing, and defines "parcel" as a piece of land or property identified by Assessor's Parcel Number that is served by the CCSD, the owner or occupant of which is subject to the proposed charge; and

WHEREAS, the Board of Directors of the CCSD may direct the General Manager to mail notice of proposed water charges and proposed wastewater charges, effective July 1, 2009, to each record owner and record customer of every parcel served by the CCSD, scheduling the rates protest hearings for Monday, June 15, 2009, at 12:30 p.m., at Cambria Veterans Memorial Building, at 1000 Main Street, in Cambria, CA; and

NOW, THEREFORE, BE IT RESOLVED that the Board of Directors of the CCSD hereby adopts the Guidelines for the Submission and Tabulation of Protests attached hereto as Exhibit "A" and incorporated herein by reference.

7 Resolution 1∮-2009 Page 2 April 23, 2009

BE IT FURTHER RESOLVED that the Board of Directors hereby directs the General Manager to levy and collect special assessments and other fees as duly approved by the Board and to administer and expend the tax proceeds in accordance with the enabling legislative direction.

PASSED, APPROVED and ADOPTED this 23rd day of April 2009.

Gregory W./Sanders President, Board of Directors

ATTEST:

)

Kathy A. Choate, District Clerk

APPROVED AS TO FORM:

Tim/Carmel, District Counsel

Attachment "A"

CAMBRIA COMMUNITY SERVICES DISTRICT

GUIDELINES FOR THE SUBMISSION AND TABULATION OF PROTESTS

Where notice of a public hearing with respect to the adoption or increase of a utility charge has been given by the CCSD pursuant to Article XIIID, Section 6(a) of the California Constitution, the following guidelines shall apply.

DEFINITIONS

Unless the context plainly indicates another meaning was intended, the following definitions shall apply in construction of these Guidelines:

- 1. "Parcel" means a piece of land or property identified by Assessor's Parcel Number (APN) that is served by the CCSD, as determined by the San Luis Obispo County Tax Assessor.
- 2. "Record customer" and "customer of record" mean the person or persons whose name or names appear on the CCSD's records as the person who has contracted for, and is obligated to pay for, utility services to a particular utility account.
- 3. "Record owner" or "parcel owner" means the person or persons whose name or names appear on the San Luis Obispo County Tax Assessor's latest equalized assessment roll as the owner of a parcel.
- 4. A "fee protest proceeding" is not an election, but the District Clerk will maintain the confidentiality of protests as provided below and will maintain the confidentiality and integrity of protests at all times.
- 5. "Public hearing" means the public hearing on the proposed charges.

NOTICE OF PROPOSED RATES AND PUBLIC HEARING

- 6. Notice Delivery.
 - A. The CCSD shall give notice of proposed charges and public hearing on the proposed charges via 1st-class U.S. mail to all record owners and customers of record served by the CCSD, effective the date the notice is approved by the Board of Directors.
 - B. The CCSD will mail each notice subject to a request that the U.S. Postal Service provide forwarding address information to the CCSD for any notices forwarded by the U.S. Postal Service.

- C. If the U.S. Postal Service returns any notice to the CCSD as undeliverable and provides the CCSD a forwarding address, the CCSD shall mail the notice to the forwarding address, but its doing so does not extend the time in which protests may be submitted with respect to the proposed charges that are the subject of the public hearing.
- D. The CCSD will provide the notice of proposed charges and public hearing to each record owner and/or record customer who initiates CCSD utility services after the notice is mailed and before the date of the public hearing on the proposed charges, but its doing so does not extend the time in which protests may be submitted with respect to the proposed charges that are the subject of the public hearing.
- E. The CCSD will post the notice of proposed charges and public hearing at its official posting site after the notice is approved by the Board of Directors.

SUBMISSION OF PROTESTS

7. Protest Requirements.

A. A written protest must include:

- (i) A statement that it is a protest against the proposed charge which is the subject of the hearing; and
- (ii) Name of the record owner or customer of record; and
- (iii) Identity of the affected parcel by assessor's parcel number or service address; and
- (iv) Original signature of the record owner or customer of record with respect to the identified parcel.
- B. Protests shall not be counted if any of the required elements (i thru iv) outlined in the preceding subsection "7.A." are omitted.
- C. A notice of proposed charges may, but need not, include a form by which record owners and customers of record may note their protest of, or support for, a proposed charge. However, use of such a protest form shall not be required and the CCSD shall accept any protest which complies with these Guidelines.

8. Protest Submittal.

- A. Any record owner or customer of record who is subject to the proposed utility charges, which are the subject of the public hearing, may submit a written protest to the District Clerk, by:
 - Delivery to the District Clerk's Office, 1316 Tamson Drive, Suite 201, Cambria, CA 93428,

4/24/09

Ì

- Mail to the CCSD, Attention: District Clerk, Post Office Box 65, Cambria, CA 93428, or
- Personally submitting the protest at the public hearing.
- B. Protests must be received by the end of the public hearing, including those mailed to the CCSD. No postmarks will be accepted; therefore, any protest not actually received by the close of the public hearing, whether or not mailed prior to the public hearing, shall not be counted.
- C. In order to reduce duplicate protests and to avoid fraud, a protest may only be submitted by the record owner or customer of record who signed the protest or an individual authorized in writing by the record owner or customer of record to submit the protest. That written authorization shall be provided to the District Clerk so the District Clerk may accept a protest from someone other than the person who signed it.
- D. Designated trustees, legal guardians, probate estate executors or administrators, court-appointed or other legal representatives, or property managers/agents of a record owner or a record customer may sign a protest on behalf of a record owner or a record customer. Anyone other than the record owner or record customer's designee shall provide the District Clerk with the written authorization to act in such capacity.
- E. Emailed protests shall not be counted. Only protests with original signatures shall be counted.
- F. Copied protests shall not be counted. Only protests with original signatures shall be counted.
- G. Although oral comments at the public hearing will not qualify as a formal protest unless accompanied by a written protest, the CCSD Board of Directors welcomes input from the community during the public hearing on the proposed charges.

9. Protest Withdrawal.

Any person who submits a protest may withdraw it by submitting to the District Clerk a signed written request that the protest be withdrawn. The withdrawal of a protest shall identify the affected parcel and the name of the record owner or customer of record who submitted both the protest and the request that it be withdrawn.

10. Multiple Record Owners or Customers of Record.

- A. Each record owner or customer of record of a parcel served by the CCSD may submit a protest. This includes, but is not limited to, instances where:
 - A parcel is owned by more than a single record owner or more than one name appears on the CCSD's records as the customer of record for the parcel, or
 - (ii) A customer of record is not the record owner, or

- (iii) A parcel includes more than one record customer, or
- (iv) Multiple parcels are served via a single utility account such as master-metered condominium units and multiple family residential units.
- B. Only one protest will be counted per parcel.
- C. Any one protest submitted in accordance with these rules will be sufficient to count as a protest for the identified parcel.

11. CCSD as Record Owner of Parcel.

Parcels owned by the CCSD that receive utility services, but are not subject to the proposed charges which are the subject of the public hearing, shall not be included in the parcel count for tabulation.

12. Transparency, Confidentiality, and Disclosure.

- A. To ensure transparency and accountability in the fee protest tabulation, while protecting the privacy rights of record owners and customers of record, protests will be maintained in confidence until tabulation begins following the public hearing.
- B. Once a protest is opened during the tabulation, it becomes a disclosable public record, as required by state law.

TABULATION OF PROTESTS

13. Protest Official.

The CCSD shall retain a neutral third-party with experience as a City, County or District Clerk or elections official (the Protest Official) to determine the validity of all protests. The Protest Official shall not accept as valid any protest if he or she determines that any of the following conditions exist:

- A. The protest does not state its opposition to the proposed charges.
- B. The protest does not name the record owner or record customer of the parcel identified in the protest, as of the date of the public hearing.
- C. The protest does not identify a parcel served by the CCSD which is subject to the proposed charge.
- D. The protest does not bear an original signature of the named record owner of or record customer with respect to the parcel identified on the protest. Whether a signature is valid shall be entrusted to the reasonable judgment of the Protest Official, who may review and compare it with signatures on file with the County Elections Official and/or the CCSD. If the signature is questionable, it will be retained for further follow-up with the record owner or customer of record. Should the count be close

enough that any retained protest might change it, the Protest Official will mail a notice to the record owner or customer of record requesting they contact the Protest Official within five (5) business days to verify their signature.

- E. The protest was altered in a way that raises a fair question as to whether the protest actually expresses the intent of a record owner or a customer of record to protest the charges.
- F. The protest was emailed or copied.
- G. The protest was not received by the District Clerk before the close of the public hearing on the proposed charges.
- H. A request to withdraw the protest was received prior to the close of the public hearing on the proposed charges.
- 1. The Protest Official's decision that a protest is not valid shall constitute a final administrative action of the CCSD.

14. *Majority Protest*.

- A. A majority protest exists if protests are timely submitted and not withdrawn by the record owners of, or customers of record with respect to, a majority (50% plus one) of the parcels subject to the proposed charge.
- B. The number of parcels with active customer accounts served by the CCSD on the date of the public hearing shall control in determining whether a majority protest exists.
- C. The CCSD will inform the public of the number of parcels served by the CCSD when the notice of proposed charges is mailed.

15. Tabulation of Protests.

At the conclusion of the public hearing, the Protest Official shall tabulate all protests received, including those received during the public hearing, and shall report the results of the tabulation to the CCSD Board of Directors.

16. Report of Tabulation.

If at the conclusion of the public hearing the Protest Official determines that he or she will require additional time to tabulate the protests, he or she shall so advise the CCSD Board of Directors, which may continue the meeting to allow the tabulation to be completed on another day or days. If so, the CCSD Board shall declare the time and place of tabulation, which shall be conducted in a place where interested members of the public may observe the tabulation, and the Board shall declare the time at which the meeting shall be resumed to receive and act on the tabulation report of the Protest Official.

CAMBRIA COMMUNITY SERVICES DISTRICT

TO: FROM:	Board of Directors Mark Miller, Fire Chief		AGENDA NO. 9.8.
Meeting Dat	e: May 22, 2014	Subject:	Consider Adoption of Resolution 13-2014 Declaring a Public Nuisance For the Annual Fire Hazard Fuel Reduction Program

RECOMMENDATIONS:

- 1. Adopt Resolution 13-2014 declaring a public nuisance within the Cambria Community Services District (CCSD).
- 2. Direct staff to proceed with mailing notices to abate and remove hazardous wildland fuels, in order to maintain community defensible space.

FISCAL IMPACT:

All costs are billed directly to the property owners via the SLO County tax rolls.

DISCUSSION:

Each year the Fire Department conducts a Fire Hazard Fuel Reduction Program (FHFRP) to abate vegetation and hazardous wildland fire fuels. This FHFRP is carried out pursuant to the authority contained in Government Code Section 61100(d) and (t) and Health and Safety Code Sections 14875 et seq, and is initiated by the Board of Directors adoption of a resolution declaring the vegetation and hazardous wildland fire fuels on the identified properties to be a public nuisance.

There are approximately 1,823 vacant parcels within the CCSD that Fire Department staff inspects for compliance. Notices are then sent to those property owners whose properties require fire hazard fuel reduction work. In accordance with the procedures in the Health and Safety Code, a public hearing is being scheduled to be held on July 24, 2014. Thereafter, all parcels that were inspected and found to be either not cleared or non-compliant after the July 15, 2014 deadline, are placed on a contract list and are abated by the CCSD's contractor. The number of properties requiring annual clearance by the CCSD's contractor typically varies from 50 to 100 parcels.

Based upon the procedure previously approved by the Board of Directors, non-compliant parcels cleared by the CCSD's contractor will be billed by the CCSD for the actual cost of clearing plus a \$100 administrative fee if paid for after being billed by the District. Billing not collected by December 15, 2014 will be rolled over to the 2015 County tax roll and assessed

the entire \$200 administrative fee that is provided in the District's User Fee Schedule (to total the \$200 administrative fee plus actual costs if the billing goes to the County tax roll).

Attachments:		3-2014 Program Schedule to Property Owners	
BOARD ACTION:	Date	Approved: Denied:	
UNANIMOUS:	BAHRINGER	ROBINETTE THOMPSON CLIFTRICE	

RESOLUTION 13-2014 DATED: MAY 22, 2014

RESOLUTION OF THE BOARD OF DIRECTORS DECLARING A PUBLIC NUISANCE WITHIN THE CAMBRIA COMMUNITY SERVICES DISTRICT

WHEREAS, the Cambria Community Services District (CCSD) is a duly formed Community Services District which has the power to provide fire protection services; and

WHEREAS, pursuant to the authority in Government Code Section 61100(d) and (t) and Health and Safety Code Sections 14875, et. seq., Community Services Districts may declare vegetation and wildland fire fuels a public nuisance for the purpose of proceeding with weed abatement/Fire Hazard/Fuel Reduction Program; and

WHEREAS, it is in the public interest that vegetation and hazardous live and dead fire fuels within said Cambria Community Services District be abated as an aid to wildfire prevention and community defensible space, as well as for protection of the fragile Cambria ecosystem.

NOW, THEREFORE, BE IT RESOLVED by the Board of Directors of the Cambria Community Services District as follows:

<u>Section 1.</u> That the recitals set forth herein above are true, correct and valid.

<u>Section 2.</u> That the vegetation and hazardous wildland fire fuels located on the private properties described on the attached document marked Exhibit A, which is incorporated herein by this reference as though here fully set forth, all of which are located within said District, are hereby declared a public nuisance.

<u>Section 3.</u> In accordance with Health & Safety Code Section 14890, the CCSD Fire Chief is hereby designated as the person to give the notice to destroy, modify, abate and remove vegetation and other fire hazard fuels; said notice shall include that abatement be performed by property owners or locally certified contractors.

<u>Section 4.</u> That said nuisance, unless timely otherwise corrected, shall be abated by the CCSD, with the cost thereof to be assessed upon the parcels from which said nuisance is abated.

<u>Section 5.</u> That a public hearing shall be held on the proposed abatement of vegetation and hazardous wildland fire fuels on the 24th of July, 2014 at 12:30 P.M. at the following address: Cambria Veterans Memorial Building, 1000 Main Street, Cambria, California, to provide an opportunity for all property owners having any objections to the proposed removal of such weeds to be heard and given due consideration.

<u>Section 6.</u> That the District Clerk be, and hereby is authorized and directed to mail notice of said hearing to property owners as their names and addresses appear from the last equalized assessment role as authorized by Health & Safety Code Section 14896.

By unanimous vote on the motion of Director _____, seconded by Director _____, seconded by Director _____, Resolution No.13-2014 is hereby adopted.

James Bahringer President, Board of Directors

ATTEST:

APPROVED AS TO FORM:

Justine Harris Interim District Clerk Timothy J. Carmel District Counsel

APN	Location	Use Code
013.084.005	KATHRYN DR	A
013.084.006	KATHRYN DR	A
013.084.011	KATHRYN DR	A
013.084.017	CAMBRIA PINES RD	A
013.084.018	CAMBRIA PINES RD	A
013.084.028	CAMBRIA PINES RD	A
013.084.035	BUCKLEY DR	A
013.084.036	BUCKLEY DR	A
013.084.039	KATHRYN DR	A
013.084.041	KATHRYN DR	A
013.084.042	KATHRYN DR	A
013.084.046	EVELYN CT	A
013.085.006	6175 BRIGHTON LN	B
013.085.009	6188 BRIGHTON LN	B
013.085.010	6178 BRIGHTON LN	B
013.101.046	MAIN ST	A
013.101.054	GROVE ST	A
013.101.058	GROVE ST	A
013.101.061	GROVE ST	A
013.101.063	GROVE ST	A
013.111.004	525 ASHBY LN	B
013.122.005	900 PINERIDGE DR #2	A
013.131.038	RODEO GROUNDS, PINE CT.	B
013.141.018	BENSON AVE @ BERWICK	B
013.151.034	SCHOOLHOUSE LN	B
013.151.045	MAIN ST	A
013.221.017	MAIN ST	B
013.232.004	WAIN ST	A
013.241.025	MAIN ST	A
013.251.011	MAIN ST MAIN ST	A
013.264.019	2276 CENTER ST	A
013.264.023	CENTER ST	
013.292.009	GROVE ST	A
013.292.009	GROVE ST	A A
013.292.012	PINEKNOLLS DR	A
013.294.005	HARTFORD ST	A
013.301.047	HILLCREST DR	A
013.311.001		A
013.311.008	HILLCREST DR	A
013.311.011	HILLCREST DR	A
013.313.014		A
013.321.001	WINDSOR BLVD @ DEVAULT	A
013.323.007	WINDSOR BLVD	A
013.323.008	WINDSOR BLVD	A
013.323.009	WINDSOR BLVD	A
013.331.007	BUCKLEY DR	A

013.331.041	BUCKLEY DR	А
013.341.011	DOVER LN	А
013.341.022	CHARING LN	А
013.341.023	CHARING LN	Α
013.341.025	CHARING LN	Α
013.351.005	CHISWICK WAY	Α
013.351.010	CHISWICK WAY	A
013.351.014	EXETER LN	A
013.351.039	CHISWICK WAY	A
013.351.052	SOMERSET WAY	A
013.371.024	CHELSEA LN	A
022.022.037	WARWICK ST @ BRIGHTON	A
022.022.037	WARWICK ST @ BRIGHTON WARWICK ST	A
022.023.012		
	WELLINGTON DR	A
022.026.035	MOONSTONE BEACH DR	A
022.031.020	WEYMOUTH ST	A
022.031.021	WEYMOUTH ST	A
022.035.004	CROYDEN LN	A
022.041.002	WEYMOUTH ST	A
022.042.044	WEYMOUTH ST	A
022.042.047	WEYMOUTH ST	A
022.043.017	WEYMOUTH ST	A
022.046.001	SUNBURY AVE	A
022.052.041	STAFFORD ST	А
022.052.050	CHATHAM LN	А
022.052.051	CHATHAM LN	А
022.053.009	STAFFORD ST	А
022.053.041	MOONSTONE BEACH DR	А
022.053.046	MOONSTONE BEACH DR	А
022.063.001	5500 HEATH LN	В
022.071.002	COVENTRY LN	А
022.071.027	CROYDEN LN	Α
022.071.041	CROYDEN LN	Α
022.071.042	CROYDEN LN	Α
022.071.043	CROYDEN LN	A
022.071.046	CROYDEN LN	A
022.071.047	CROYDEN LN	A
022.071.057	CROYDEN LN	A
022.071.059	CROYDEN LN	A
022.071.067	KENT ST	A
022.071.078	CROYDEN LN	A
022.071.078	KENT ST	A
022.072.034	KENT ST	A
022.072.036	KENT ST	A
022.083.025	SUNBURY AVE	A
022.083.030		A
022.083.031	CANTERBURY LN	A

022.083.033	CANTERBURY LN	A
022.083.055	ASHBY LN	A
022.083.063	CANTERBURY LN	A
022.084.008	CROYDEN LN	A
022.084.020	CROYDEN LN	A
022.084.046	CROYDEN	A
022.084.051	CROYDEN LN	A
022.091.017	SUNBURY AVE	A
022.091.019	SUNBURY AVE	A
022.091.036	SUNBURY AVE	A
022.091.038	SUNBURY AVE	A
022.093.007	SUNBURY AVE	A
022.093.009	SUNBURY AVE	A
022.093.011	SUNBURY AVE	A
022.093.012	SUNBURY AVE	А
022.093.013	SUNBURY AVE	А
022.093.014	SUNBURY AVE	А
022.093.015	SUNBURY AVE	А
022.093.016	SUNBURY AVE	А
022.093.018	SUNBURY AVE	А
022.093.019	SUNBURY AVE	А
022.093.023	SUNBURY AVE	A
022.093.024	SUNBURY AVE	Α
022.093.025	SUNBURY AVE	А
022.093.038	CORNWALL ST	А
022.093.042	CORNWALL ST	А
022.093.043	CORNWALL ST	Α
022.093.051	CORNWALL ST	A
022.093.052	CORNWALL ST	A
022.123.003	CORNWALL ST	A
022.123.022	CORNWALL ST	A
022.131.005	HILLCREST DR	A
022.131.016	SUFFOLK ST	A
022.131.017	SUFFOLK ST	Α
022.131.018	SUFFOLK ST	А
022.131.019	SUFFOLK ST	А
022.131.020	SUFFOLK ST	А
022.131.029	HILLCREST DR	Α
022.131.032	SUFFOLK ST	Α
022.131.044	SUFFOLK ST	A
022.131.045	SUFFOLK ST	A
022.131.049	SUFFOLK ST	A
022.131.045 022.131.051 022.131.054 022.131.055 022.141.002 022.141.012	SUNBURY AVE SUNBURY AVE HILLCREST DR SUFFOLK ST SUFFOLK ST	A A A A A A

022.151.010	WINDSOR BLVD	А
022.151.012	WINDSOR BLVD	А
022.151.013	WINDSOR BLVD	А
022.151.014	WINDSOR BLVD	A
022.151.015	WINDSOR BLVD	Α
022.151.027	PEMBROOK DR	Α
022.151.033	PEMBROOK DR	A
022.151.034	PEMBROOK DR	A
022.151.040	PEMBROOK DR	A
022.151.050	HEATH LN	A
022.151.051	HEATH LN	A
022.151.051	PEMBROOK DR	A
022.151.058	WINDSOR BLVD	A
022.151.065		
	PEMBROOK DR	A
022.151.066	PEMBROOK DR	A
022.151.068	WINDSOR BLVD	A .
022.151.079	WINDSOR BLVD	A
022.151.080	PEMBROOK DR	A
022.171.020	NORFOLK ST	A
022.171.027	NORFOLK ST	A
022.171.045	NORFOLK ST	A
022.171.046	PEMBROOK DR	А
022.172.008	NORFOLK ST	А
022.172.032	BRISTOL ST	А
022.172.035	BRISTOL ST	А
022.181.008	BRISTOL ST	А
022.181.022	PLYMOUTH ST	А
022.181.038	PLYMOUTH ST	А
022.182.054	CAMBRIDGE ST	Α
022.191.028	PLYMOUTH ST	А
022.191.031	PLYMOUTH ST	А
022.191.032	PLYMOUTH ST	А
022.191.033	PLYMOUTH ST	А
022.192.010	PLYMOUTH ST	A
022.192.011	PLYMOUTH ST	Α
022.192.025	CAMBRIDGE ST	Α
022.192.031	CAMBRIDGE ST	Α
022.192.042	PLYMOUTH ST	A
022.192.046	CAMBRIDGE ST	A
022.193.012	HASTINGS ST @ PEMBROOK	A
022.193.020	HASTINGS ST	A
022.201.002	GUILDFORD DR	A
022.201.002	GUILDFORD DR	A
022.201.032	PLYMOUTH ST	A
022.202.025	PLYMOUTH ST	A
022.212.018	SUFFOLK ST	A
022.223.005	WINDSOR BLVD	A

022.225.001	HASTINGS ST @ NOTTINGHAM	А
022.225.002	NOTTINGHAM DR	A
022.225.004	HASTINGS ST	А
022.225.011	HASTINGS ST @ WINDSOR	А
022.225.012	WINDSOR BLVD	А
022.226.009	HASTINGS ST	А
022.226.016	HASTINGS ST @ WINDSOR	A
022.226.020	HASTINGS ST	A
022.227.001	WINDSOR BLVD @ HASTNGS	A
022.227.005	HASTINGS ST	А
022.227.022	WINDSOR BLVD	А
022.227.027	DORSET ST	A
022.231.008	CAMBRIDGE ST	А
022.231.019	HASTINGS ST	A
022.231.022	HASTINGS ST	А
022.232.016	DORSET ST	А
022.232.039	DORSET ST	А
022.241.036	HASTINGS ST	А
022.242.031	LANCASTER ST	А
022.243.029	LANCASTER ST	А
022.243.030	LANCASTER ST	А
022.261.002	HARTFORD ST	A
022.261.011	HARTFORD ST	A
022.261.017	HARTFORD ST	A
022.261.028	MAIN ST	A
022.261.054	HARTFORD ST	A
022.261.061	HARTFORD ST	A
022.261.067	HARTFORD ST	А
022.271.001	SHEFFIELD ST	А
022.271.008	HARTFORD ST	А
022.271.015	HARTFORD ST	А
022.271.036	HARTFORD ST	А
022.282.011	LANCASTER ST	A
022.283.017	WINDSOR BLVD	А
022.291.024	LANCASTER ST	А
022.292.003	LEIGHTON ST	A
022.302.020	LEIGHTON ST	A
022.302.021	WORCESTER DR	Α
022.312.007	WORCESTER DR	Α
022.312.012	WORCESTER DR	A
022.312.013	WORCESTER DR	A
022.312.033	WORCESTER DR	A
022.312.035	WORCESTER DR	A
022.312.036	WINDSOR BLVD	A
022.313.033	HUNTNGTON RD	A
022.321.010 022.322.020	LANCASTER ST WORCESTER DR	A A

022.323.032	HUNTNGTON RD	A
022.331.022	WORCESTER DR	А
022.331.032	WORCESTER DR	А
022.332.004	WORCESTER DR	А
022.333.010	HUNTNGTON RD	А
022.341.011	HUNTNGTON RD	А
022.341.031	HUNTINGTON RD	Α
022.341.037	HUNTINGTON RD	Α
022.342.008	WORCESTER DR	A
022.342.016	HUNTINGTON RD	A
022.342.028	GUILDFORD DR	A
022.342.031	HUNTINGTON RD	A
022.342.034	WORCESTER DR	A
022.343.002	HUNTNGTON RD	A
022.343.013	HUNTNGTON RD	A
022.343.026	HUNTNGTON RD	A
022.343.020	HUNTINGTON RD	A
022.343.037	HUNTINGTON RD	A
022.351.003	HILLCREST DR	A
022.351.008	HILLCREST DR	A
022.371.005	MOONSTONE BEACH DR	A
022.371.011	MOONSTONE BEACH DR	A
023.013.013	SHERWOOD DR	A
023.013.019	NOTTINGHAM DR	A
023.013.025	SHERWOOD	A
023.014.020	CASTLE ST	A
023.015.018	WEDGEWOOD ST	A
023.015.019	WEDGEWOOD ST	A
023.015.020	WINDSOR BLVD	A
023.015.021	WINDSOR BLVD @ WEDGEWOOD	A
023.015.022	WINDSOR BLVD	A
023.016.037	WEDGEWOOD ST	A
023.016.040	ATWELL ST	А
023.016.043	WINDSOR BLVD	А
023.016.044	ATWELL ST	А
023.017.003	WINDSOR BLVD	А
023.017.004	WINDSOR BLVD	А
023.017.041	ATWELL ST	А
023.018.005	ORLANDO DR	А
023.018.006	ORLANDO DR	Α
023.018.026	CASTLE ST	A
023.018.029	ORLANDO DR	A
023.019.011	MADISON ST	A
023.019.022	MADISON ST	A
023.019.039	MADISON ST	A
023.019.039	VICTORIA WAY	A
023.021.011	VICTORIA WAY	
023.021.013		A

023.021.023	VICTORIA WAY	А
023.022.002	MARLBOROUGH LN	А
023.022.015	MARLBOROUGH LN	A
023.022.021	MADISON ST	Α
023.023.020	WARREN RD	A
023.025.001	MADISON ST	Α
023.025.002	MADISON ST	A
023.025.013	WARREN RD	A
023.025.019	KENNETH DR	A
023.025.020	KENNETH DR	A
023.025.022	KENNETH DR	A
023.025.027	ORLANDO DR	A
023.026.008	KENNETH DR	A
023.032.004	WARREN RD	A
023.032.004	KENNETH DR	A
023.032.003	WARREN RD	A
023.034.004	WARREN RD WARREN RD	A
023.034.013	WARREN RD	A
023.035.005	WARREN RD	A
023.035.008	KENNETH DR	A
023.035.012	KENNETH DR	A
023.035.013	KENNETH DR	A
023.035.014	KENNETH DR	A
023.035.021	WARREN RD	A
023.036.004	KENNETH DR	A
023.036.009	KENNETH DR	A
023.036.010	KENNETH DR	A
023.036.017	ARDATH DR	A
023.036.020	ARDATH DR	A
023.036.021	ARDATH DR	A
023.036.030	ARDATH DR	А
023.036.031	ARDATH DR @ TRENTON	А
023.036.036	Trenton St	A
023.042.016	DRAKE ST	A
023.043.015	WINDSOR BLVD EMMONS	А
023.044.018	WINDSOR BLVD	А
023.045.001	WINDSOR BLVD @ CASTLE	A
023.045.009	CASTLE ST	А
023.045.010	CASTLE ST	A
023.045.014	CASTLE ST	A
023.045.015	CASTLE ST @ MARLBOROUGH	Α
023.045.034	WINDSOR BLVD	Α
023.045.035	DRAKE ST	Α
023.045.036	CASTLE ST	A
023.046.005	WINDSOR @ EMMONS	Α
023.046.009	DRAKE ST	A
023.046.039	DRAKE ST	A
		,,

023.046.040	DRAKE ST	А
023.046.041	DRAKE ST	А
023.047.007	EMMONS RD	A
023.047.010	EMMONS RD	А
023.047.017	FALLBROOK ST	А
023.047.020	FALLBROOK ST	А
023.047.026	EMMONS RD	А
023.047.030	EMMONS RD	Α
023.047.031	MARLBOROUGH LN @ EMMONS	Α
023.047.032	EMMONS RD	A
023.048.010	FALLBROOK ST	A
023.048.022	GAINES ST	A
023.048.027	GAINES ST	A
023.048.032	GAINES ST	A
023.048.039	GAINES ST	A
023.048.040	GAINES ST	A
023.048.046	FALLBROOK ST	A
023.048.048	MARLBOROUGH LN @ FALLBROOK	A
023.048.048	GAINES ST	A
023.049.032	WINDSOR BLVD @ HARVEY	A
023.049.034	GAINES ST	A
023.051.025	OXFORD AVE	A
023.052.002	MARLBOROUGH LN	A
023.052.006	EMMONS RD	A
023.052.023	MADISON ST @ DRAKE ST	A
023.062.015	BERWICK DR	A
023.063.004	BERWICK DR	A
023.063.022	BERWICK DR	A
023.064.010	AVON AVE	A
023.064.011	AVON AVE	A
023.064.014	CHESTER LN	A
023.064.016	AVON AVE	A
023.064.020	AVON AVE	A
023.064.026	CHESTER LN	A
023.065.002	DRAKE ST @ MADISON	A
023.065.013	DRAKE ST	A
023.065.014	655 DRAKE ST	A
023.066.010	DRAKE ST	А
023.066.011	DRAKE ST	А
023.066.021	ARDATH DR	A
023.066.022	ARDATH DR	A
023.067.005	DRAKE ST	A
023.067.008	DRAKE ST	A
023.067.009	DRAKE ST	A
023.067.010	BENSON AVE	A
023.067.018	ARDATH DR	А
023.068.010	BENSON AVE @ ARDATH	А
		1

023.068.017	MADISON ST	A
023.068.018	MADISON ST	A
023.068.019	MADISON ST	Α
023.068.020	MADISON ST	А
023.068.028	MADISON ST	А
023.071.009	AVON AVE	Α
023.071.013	TULLY PL	Α
023.071.014	ARDATH DR @ TULLY	A
023.071.016	AVON AVE	A
023.072.017	TULLY PL	A
023.072.019	TULLY PL	A
023.072.020	TULLY PL	A
023.072.021	PITT PL	A
023.072.022	TULLY PL	A
023.073.003	TULLY PL	
023.073.003	TULLY PL	A
023.073.008	WALES RD @ TULLY	A
		A
023.073.018	TULLY PL	A
023.073.021	AVON AVE	A
023.073.022	TULLY PL	A
023.073.023	TULLY PL	A
023.073.024	AVON AVE	A
023.073.025	WALES RD @ AVON	A
023.073.028	AVON AVE	A
023.074.010	ARDATH DR	А
023.074.019	ARDATH DR	А
023.074.028	HADDON DR	A
023.074.037	ARDATH DR	А
023.074.040	ARDATH DR	A
023.075.007	TWEED AVE	Α
023.075.010	TWEED AVE	А
023.075.018	TWEED AVE	А
023.075.019	TULLY PL	А
023.075.024	TULLY PL	А
023.075.026	PITT PL	А
023.075.027	PITT PL @ TULLY	Α
023.075.034	PITT PL	A
023.075.036	TULLY PL	A
023.076.008	NORWICH AVE	A
023.076.021	DREYDON AVE	A
023.076.025	TWEED AVE	A
023.076.025	TWEED AVE	A
023.076.027	TWEED AVE	A
023.083.015		A
023.084.002	SHERWOOD DR	A
023.085.009	WINDSOR BLVD	A
023.085.017	WINDSOR BLVD	A

023.086.001	HARVEY ST @ WINDSOR	A
023.086.002	IVAR ST	А
023.086.006	HARVEY ST	А
023.086.007	HARVEY ST	А
023.086.013	HARVEY ST	А
023.086.018	IVAR ST	А
023.086.026	IVAR ST	А
023.086.027	MARLBOROUGH LN	A
023.086.028	HARVEY ST	А
023.086.033	HARVEY ST	А
023.086.037	WINDSOR BLVD	А
023.086.039	367 IVAR ST	А
023.086.041	HARVEY ST	A
023.086.047	HARVEY ST @ MARLBOROUGH	А
023.087.002	IVAR ST	А
023.087.003	IVAR ST	А
023.087.013	JEAN ST	А
023.087.019	IVAR ST	А
023.087.027	IVAR ST @ WINDSOR	А
023.087.032	JEAN ST	А
023.087.033	JEAN ST	А
023.087.034	JEAN ST	А
023.087.038	JEAN ST	Α
023.087.040	WINDSOR BLVD	Α
023.087.041	JEAN ST	Α
023.087.046	JEAN ST	А
023.088.011	JEAN ST	А
023.088.012	JEAN ST	А
023.088.016	KERWIN ST	А
023.088.017	KERWIN ST	А
023.088.023	KERWIN ST	А
023.088.028	MARLBOROUGH LN	А
023.088.034	JEAN ST	А
023.088.043	KERWIN ST	А
023.088.044	KERWIN ST	А
023.088.046	JEAN ST	А
023.088.047	KERWIN ST	Α
023.089.003	KERWIN ST	Α
023.089.004	KERWIN ST	А
023.089.008	KERWIN ST	Α
023.089.018	LAMPTON ST	Α
023.089.027	LAMPTON ST	A
023.089.031	LAMPTON ST	A
023.089.033	KERWIN ST	A
023.090.002	MARLBOROUGH LN	A
023.090.003	MARLBOROUGH LN	A
023.091.009	MARLBOROUGH LN	A

023.091.010	HARVEY ST @ MARLBOROUGH	A
023.091.015	OXFORD AVE	A
023.091.020	OXFORD AVE	A
023.091.029	MARLBOROUGH LN	A
023.091.031	OXFORD AVE	A
023.091.039	OXFORD AVE	A
023.092.026	EMMONS RD	A
023.092.028	EMMONS RD	A
023.092.036	ARDATH DR	A
023.092.038	OXFORD AVE	A
023.093.003	ARDATH DR	A
023.093.011	ARDATH DR	А
023.093.013	OGDEN DR	А
023.093.028	OGDEN DR	A
023.093.036	ARDATH DR	A
023.094.007	OXFORD AVE	A
023.094.012	OXFORD AVE	Α
023.094.023	EMMONS RD @ OXFORD	А
023.094.028	OXFORD AVE	А
023.094.032	OXFORD AVE	А
023.094.036	EMMONS RD	А
023.095.002	EMMONS RD	A
023.095.011	EMMONS RD	Α
023.095.015	ARDATH DR	А
023.095.020	MADISON ST @ ARDATH	А
023.095.027	EMMONS RD	Α
023.096.011	ARDATH DR	A
023.096.041	ARDATH DR	Α
023.096.042	ARDATH DR	Α
023.096.044	OGDEN DR	A
023.096.049	ARDATH DR	A
023.096.050	ARDATH DR	A
023.101.041	OGDEN DR	A
023.102.002	OGDEN DR	A
023.103.014	ST JAMES RD	A
023.104.002	ASTOR AVE	A
023.104.003	ASTOR AVE	A
023.104.004	ASTORAVE ASTORAVE	A
023.104.010	BENSON AVE	A
023.104.010	BENSON AVE	A
023.104.011	BENSON AVE	A
023.104.021	WALES RD @ BENSON	
023.104.023	BENSON AVE	A
023.105.027	BENSON AVE	A
023.106.013	BERWICK DR	A
023.107.002		A
023.107.004	AVON AVE	A

023.107.011	CHESTER LN	А
023.107.018	CHESTER LN	А
023.107.025	CHESTER LN	А
023.107.027	AVON AVE	Α
023.107.029	CHESTER LN	Α
023.111.005	ST JAMES RD	А
023.111.024	ASTOR AVE	А
023.111.029	ST JAMES RD	А
023.111.030	ST JAMES RD	А
023.111.032	ASTOR AVE	А
023.111.035	ASTOR AVE	А
023.113.001	BENSON AVE	А
023.113.031	BERWICK DR	А
023.114.008	CHESTER LN	А
023.114.017	BERWICK DR	А
023.114.023	CHESTER LN	А
023.115.003	AVON AVE	A
023.115.007	AVON AVE	Α
023.115.009	AVON AVE	Α
023.115.010	CHESTER LN	Α
023.115.011	AVON AVE	Α
023.115.012	CHESTER LN	Α
023.115.013	CHESTER LN	Α
023.115.014	CHESTER LN	Α
023.115.016	AVON AVE	Α
023.115.018	WALES RD	Α
023.115.024	AVON AVE	A
023.115.025	WALES RD	Α
023.115.027	CHESTER LN	Α
023.115.029	AVON AVE	Α
023.116.003	AVON AVE	A
023.116.004	AVON AVE	Α
023.116.010	AVON AVE	Α
023.116.011	AVON AVE	Α
023.116.012	CHESTER LN	Α
023.116.013	AVON AVE	Α
023.116.016	AVON AVE	Α
023.116.017	CHESTER LN	A
023.116.019	CHESTER LN	A
023.116.020	CHESTER LN	A
023.116.021	CHESTER LN	A
023.116.022	CHESTER LN	A
023.116.025	AVON AVE	A
023.116.026	AVON AVE	A
023.116.030	CHESTER LN	A
023.117.006	TULLY PL	A
023.117.008	WALES RD @ TULLY	A
023.117.000		A

Q23.117.010AVON AVEAQ23.117.014AVON AVEAQ23.118.006TWEED AVEAQ23.118.014TULLY PLAQ23.118.019TWEED AVEAQ23.118.021TWEED AVE @AVONAQ23.119.003TWEED AVE @AVONAQ23.119.005NORWICH AVEAQ23.119.011NORWICH AVEAQ23.119.013TWEED AVEAQ23.119.014TWEED AVEAQ23.119.017TWEED AVEAQ23.119.018NORWICH AVEAQ23.119.022NORWICH AVEAQ23.119.023TWEED AVEAQ23.121.005MARLBOROUGH LNAQ23.121.005MARLBOROUGH LNAQ23.121.016MARLBOROUGH LNAQ23.121.024MARLBOROUGH LNAQ23.131.014OGDEN DR @ NEWHALLAQ23.132.014NEWHALL AVEAQ23.133.002ST THOMAS AVEAQ23.133.011ST THOMAS AVAQ23.133.017ST THOMAS AVA
023.118.006 TWEED AVE A 023.118.014 TULLY PL A 023.118.019 TWEED AVE A 023.118.021 TWEED AVE @AVON A 023.118.021 TWEED AVE @AVON A 023.119.003 TWEED AVE A 023.119.003 TWEED AVE A 023.119.005 NORWICH AVE A 023.119.001 NORWICH AVE A 023.119.011 NORWICH AVE A 023.119.014 TWEED AVE A 023.119.017 TWEED AVE A 023.119.018 NORWICH AVE A 023.119.022 NORWICH AVE A 023.119.023 TWEED AVE A 023.121.005 MARLBOROUGH LN A 023.121.013 MARLBOROUGH LN A 023.121.013 MARLBOROUGH LN A 023.121.014 MARLBOROUGH LN A 023.122.014 MARLBOROUGH LN A 023.131.014 OGDEN DR @ NEWHALL A
023.118.014 TULLY PL A 023.118.019 TWEED AVE A 023.118.021 TWEED AVE @AVON A 023.119.003 TWEED AVE A 023.119.003 TWEED AVE A 023.119.005 NORWICH AVE A 023.119.011 NORWICH AVE A 023.119.014 TWEED AVE A 023.119.017 TWEED AVE A 023.119.018 NORWICH AVE A 023.119.020 NORWICH AVE A 023.119.021 TWEED AVE A 023.119.022 NORWICH AVE A 023.119.023 TWEED AVE A 023.119.024 TWEED AVE A 023.121.005 MARLBOROUGH LN A 023.121.013 MARLBOROUGH LN A 023.121.024 MARLBOROUGH LN A 023.131.015 OGDEN DR @ NEWHALL A 023.131.014 OGDEN DR @ NEWHALL A 023.132.012 NEWHALL AVE A <td< td=""></td<>
023.118.019TWEED AVEA023.118.021TWEED AVE @AVONA023.119.003TWEED AVEA023.119.005NORWICH AVEA023.119.011NORWICH AVEA023.119.014TWEED AVEA023.119.017TWEED AVEA023.119.018NORWICH AVEA023.119.022NORWICH AVEA023.119.023TWEED AVEA023.119.024TWEED AVEA023.121.005MARLBOROUGH LNA023.121.016MARLBOROUGH LNA023.121.024ARDATH DRA023.131.015OGDEN DRA023.132.014NEWHALL AVEA023.132.012NEWHALL AVEA023.132.014ST THOMAS AVEA023.133.011ST THOMAS AVEA023.133.017ST THOMAS AVA
023.118.021TWEED AVE @AVONA023.119.003TWEED AVEA023.119.005NORWICH AVEA023.119.011NORWICH AVEA023.119.014TWEED AVEA023.119.017TWEED AVEA023.119.018NORWICH AVEA023.119.022NORWICH AVEA023.119.023TWEED AVEA023.119.024TWEED AVEA023.121.005MARLBOROUGH LNA023.121.016MARLBOROUGH LNA023.121.024OGDEN DRA023.131.014OGDEN DRA023.131.015OGDEN DRA023.132.008ST THOMAS AVEA023.133.002ST THOMAS AVEA023.133.011ST THOMAS AVEA023.133.017ST THOMAS AVA
023.119.003TWEED AVEA023.119.005NORWICH AVEA023.119.011NORWICH AVEA023.119.014TWEED AVEA023.119.017TWEED AVEA023.119.018NORWICH AVEA023.119.022NORWICH AVEA023.119.023TWEED AVEA023.119.024TWEED AVEA023.121.005MARLBOROUGH LNA023.121.016MARLBOROUGH LNA023.121.024OGDEN DRA023.131.014OGDEN DRA023.132.008ST THOMAS AVEA023.132.012NEWHALL AVEA023.133.011ST THOMAS AVEA023.133.017ST THOMAS AVA
023.119.005NORWICH AVEA023.119.011NORWICH AVEA023.119.014TWEED AVEA023.119.017TWEED AVEA023.119.018NORWICH AVEA023.119.022NORWICH AVEA023.119.023TWEED AVEA023.119.024TWEED AVEA023.121.005MARLBOROUGH LNA023.121.013MARLBOROUGH LNA023.121.024MARLBOROUGH LNA023.121.025MARLBOROUGH LNA023.121.016MARLBOROUGH LNA023.121.024MARLBOROUGH LNA023.121.024MARLBOROUGH LNA023.131.014OGDEN DR @ NEWHALLA023.132.008ST THOMAS AVEA023.132.012NEWHALL AVEA023.132.014NEWHALL AVEA023.133.002ST THOMAS AVEA023.133.011ST THOMAS AVEA023.133.017ST THOMAS AVEA
023.119.011NORWICH AVEA023.119.014TWEED AVEA023.119.017TWEED AVEA023.119.018NORWICH AVEA023.119.022NORWICH AVEA023.119.023TWEED AVEA023.119.024TWEED AVEA023.121.005MARLBOROUGH LNA023.121.013MARLBOROUGH LNA023.121.016MARLBOROUGH LNA023.121.024MARLBOROUGH LNA023.121.015OGDEN DR @ NEWHALLA023.131.014OGDEN DR @ NEWHALLA023.132.008ST THOMAS AVEA023.132.014NEWHALL AVEA023.132.014ST THOMAS AVEA023.133.011ST THOMAS AVEA023.133.011ST THOMAS AVEA023.133.011ST THOMAS AVEA023.133.017ST THOMAS AVEA
023.119.014TWEED AVEA023.119.017TWEED AVEA023.119.018NORWICH AVEA023.119.022NORWICH AVEA023.119.023TWEED AVEA023.119.024TWEED AVEA023.121.005MARLBOROUGH LNA023.121.013MARLBOROUGH LNA023.121.016MARLBOROUGH LNA023.121.024MARLBOROUGH LNA023.121.015MARLBOROUGH LNA023.121.024MARLBOROUGH LNA023.122.014ARDATH DRA023.131.014OGDEN DR @ NEWHALLA023.132.008ST THOMAS AVEA023.132.014NEWHALL AVEA023.132.014ST THOMAS AVEA023.133.011ST THOMAS AVEA023.133.011ST THOMAS AVEA023.133.011ST THOMAS AVEA023.133.017ST THOMAS AVEA
023.119.017TWEED AVEA023.119.018NORWICH AVEA023.119.022NORWICH AVEA023.119.023TWEED AVEA023.119.024TWEED AVEA023.121.005MARLBOROUGH LNA023.121.013MARLBOROUGH LNA023.121.016MARLBOROUGH LNA023.122.014MARLBOROUGH LNA023.131.014OGDEN DR @ NEWHALLA023.132.008ST THOMAS AVEA023.132.014NEWHALL AVEA023.132.014ST THOMAS AVEA023.133.011ST THOMAS AVEA023.133.017ST THOMAS AVA
023.119.018NORWICH AVEA023.119.022NORWICH AVEA023.119.023TWEED AVEA023.119.024TWEED AVEA023.121.005MARLBOROUGH LNA023.121.013MARLBOROUGH LNA023.121.016MARLBOROUGH LNA023.121.024MARLBOROUGH LNA023.121.015MARLBOROUGH LNA023.121.024MARLBOROUGH LNA023.122.014ARDATH DRA023.131.015OGDEN DR @ NEWHALLA023.132.008ST THOMAS AVEA023.132.012NEWHALL AVEA023.132.014NEWHALL AVEA023.133.002ST THOMAS AVEA023.133.011ST THOMAS AVEA023.133.017ST THOMAS AVEA
023.119.022NORWICH AVEA023.119.023TWEED AVEA023.119.024TWEED AVEA023.121.005MARLBOROUGH LNA023.121.013MARLBOROUGH LNA023.121.016MARLBOROUGH LNA023.121.024MARLBOROUGH LNA023.122.014ARDATH DRA023.131.014OGDEN DR @ NEWHALLA023.132.008ST THOMAS AVEA023.132.012NEWHALL AVEA023.133.002ST THOMAS AVEA023.133.011ST THOMAS AVEA023.133.017ST THOMAS AVA
023.119.023TWEED AVEA023.119.024TWEED AVEA023.121.005MARLBOROUGH LNA023.121.013MARLBOROUGH LNA023.121.016MARLBOROUGH LNA023.121.024MARLBOROUGH LNA023.122.014ARDATH DRA023.131.014OGDEN DR @ NEWHALLA023.132.008ST THOMAS AVEA023.132.012NEWHALL AVEA023.133.002ST THOMAS AVEA023.133.011ST THOMAS AVEA023.133.017ST THOMAS AVEA
023.119.024TWEED AVEA023.121.005MARLBOROUGH LNA023.121.013MARLBOROUGH LNA023.121.016MARLBOROUGH LNA023.121.024MARLBOROUGH LNA023.122.014ARDATH DRA023.131.014OGDEN DR @ NEWHALLA023.132.008ST THOMAS AVEA023.132.012NEWHALL AVEA023.133.002ST THOMAS AVEA023.133.011ST THOMAS AVEA
023.119.024TWEED AVEA023.121.005MARLBOROUGH LNA023.121.013MARLBOROUGH LNA023.121.016MARLBOROUGH LNA023.121.024MARLBOROUGH LNA023.122.014ARDATH DRA023.131.014OGDEN DR @ NEWHALLA023.132.008ST THOMAS AVEA023.132.012NEWHALL AVEA023.133.002ST THOMAS AVEA023.133.011ST THOMAS AVEA
023.121.005MARLBOROUGH LNA023.121.013MARLBOROUGH LNA023.121.016MARLBOROUGH LNA023.121.024MARLBOROUGH LNA023.122.014ARDATH DRA023.131.014OGDEN DR @ NEWHALLA023.131.015OGDEN DRA023.132.008ST THOMAS AVEA023.132.012NEWHALL AVEA023.132.014NEWHALL AVEA023.133.002ST THOMAS AVEA023.133.011ST THOMAS AVEA023.133.017ST THOMAS AVEA
023.121.013 MARLBOROUGH LN A 023.121.016 MARLBOROUGH LN A 023.121.024 MARLBOROUGH LN A 023.122.014 ARDATH DR A 023.131.014 OGDEN DR @ NEWHALL A 023.131.015 OGDEN DR A 023.132.008 ST THOMAS AVE A 023.132.012 NEWHALL AVE A 023.132.014 ST THOMAS AVE A 023.132.017 ST THOMAS AVE A
023.121.016 MARLBOROUGH LN A 023.121.024 MARLBOROUGH LN A 023.122.014 ARDATH DR A 023.131.014 OGDEN DR @ NEWHALL A 023.131.015 OGDEN DR A 023.132.008 ST THOMAS AVE A 023.132.012 NEWHALL AVE A 023.132.014 ST THOMAS AVE A 023.133.002 ST THOMAS AVE A 023.133.011 ST THOMAS AVE A 023.133.011 ST THOMAS AVE A
023.121.024 MARLBOROUGH LN A 023.122.014 ARDATH DR A 023.131.014 OGDEN DR @ NEWHALL A 023.131.015 OGDEN DR A 023.132.008 ST THOMAS AVE A 023.132.012 NEWHALL AVE A 023.132.014 NEWHALL AVE A 023.133.002 ST THOMAS AVE A 023.133.011 ST THOMAS AVE A 023.133.017 ST THOMAS AVE A
023.122.014 ARDATH DR A 023.131.014 OGDEN DR @ NEWHALL A 023.131.015 OGDEN DR A 023.132.008 ST THOMAS AVE A 023.132.012 NEWHALL AVE A 023.132.014 NEWHALL AVE A 023.133.002 ST THOMAS AVE A 023.133.011 ST THOMAS AVE A 023.133.017 ST THOMAS AVE A
023.131.014 OGDEN DR @ NEWHALL A 023.131.015 OGDEN DR A 023.132.008 ST THOMAS AVE A 023.132.012 NEWHALL AVE A 023.132.014 NEWHALL AVE A 023.133.002 ST THOMAS AVE A 023.133.011 ST THOMAS AVE A 023.133.017 ST THOMAS AVE A
023.131.015 OGDEN DR A 023.132.008 ST THOMAS AVE A 023.132.012 NEWHALL AVE A 023.132.014 NEWHALL AVE A 023.133.002 ST THOMAS AVE A 023.133.011 ST THOMAS AVE A 023.133.017 ST THOMAS AVE A
023.132.008 ST THOMAS AVE A 023.132.012 NEWHALL AVE A 023.132.014 NEWHALL AVE A 023.133.002 ST THOMAS AVE A 023.133.011 ST THOMAS AVE A 023.133.017 ST THOMAS AVE A
023.132.012 NEWHALL AVE A 023.132.014 NEWHALL AVE A 023.133.002 ST THOMAS AVE A 023.133.011 ST THOMAS AVE A 023.133.017 ST THOMAS AV A
023.132.014 NEWHALL AVE A 023.133.002 ST THOMAS AVE A 023.133.011 ST THOMAS AVE A 023.133.017 ST THOMAS AV A
023.133.002 ST THOMAS AVE A 023.133.011 ST THOMAS AVE A 023.133.017 ST THOMAS AV A
023.133.011 ST THOMAS AVE A 023.133.017 ST THOMAS AV A
023.133.017 ST THOMAS AV A
023.134.001 WALES RD @ ST JAMES A
023.134.001 WALES RD @ ST JAMES A 023.134.016 WALES RD A
023.134.017 WALES RD A
023.134.018 WALES RD A
023.134.019 WALES RD A
023.134.020 WALES RD A
023.134.021 ST JAMES RD A
023.141.018 ASTOR AVE A
023.141.028 ST JAMES RD A
023.141.042 ST JAMES RD A
023.142.009 ASTOR AVE A
023.142.011 BENSON AVE A
023.142.015 ASTOR AVE A
023.142.023 BENSON AVE A
023.142.028 BENSON AVE A
023.142.030 BENSON AVE A
023.143.003 BERWICK DR A
023.143.004 BERWICK DR A
023.143.008 BENSON AVE A

023.143.020	BENSON AVE	А
023.143.025	BERWICK DR	А
023.143.026	BENSON AVE	А
023.151.043	CHESTER LN	А
023.151.045	CHESTER LN	A
023.151.053	CHESTER LN	Α
023.151.055	CHESTER LN	Α
023.161.004	NEWHALL AVE	A
023.161.006	NEWHALL AVE	A
023.161.018	OGDEN DR	A
023.161.027	NEWHALLAVE	A
023.161.046	OGDEN DR	A
023.161.047	OGDEN DR	A
023.163.023	WALES RD	A
023.163.028	WALLS RD	A
023.163.029	WALES RD WALES RD	A
023.163.029	WALES RD WALES RD	A
023.163.030	ST THOMAS AVE	A
023.163.033	ST THOMAS AVE	A
023.171.015	ST JAMES RD @ NEWHALL	A
023.171.028	ST THOMAS AVE	A
023.172.010	NEWHALL AVE	A
023.172.013	NEWHALL AVE	A
023.172.023	RANDALL DR	A
023.172.026	RANDALL DR	A
023.172.039	NEWHALL AVE	A
023.172.043	NEWHALL AVE	А
023.172.051	NEWHALL AVE	А
023.172.053	RANDALL DR	A
023.181.003	BENSON AVE	А
023.181.022	ASTOR AVE	А
023.181.033	BENSON AVE	А
023.181.037	ASTOR AVE	А
023.181.038	ASTOR AVE	А
023.182.004	ASTOR AVE	А
023.182.013	ASTOR AVE	Α
023.182.028	ST JAMES RD	А
023.182.030	RANDALL DR	A
023.182.032	RANDALL DR	А
023.182.036	ASTOR AVE	А
023.182.037	RANDALL DR	A
023.182.044	ASTOR AVE	Α
023.191.005	BERWICK DR	A
023.191.008	BERWICK DR	A
023.191.029	BENSON AVE	A
023.191.030	BERWICK DR	A
023.192.004	NORWICH AVE	A
023.132.004		

023.192.010	DREYDON AVE	A
023.192.020	DREYDON AVE	A
023.192.021	NORWICH AVE	A
023.192.023	NORWICH AVE	A
023.192.026	NORWICH AVE	A
023.192.027	NORWICH AVE	А
023.192.030	DREYDON AVE	A
023.192.032	NORWICH AVE	A
023.201.001	RAMSEY AVE	В
023.201.002	RAMSEY AVE	В
023.201.039	RAMSEY AVE	А
023.201.040	RAMSEY AVE	A
023.201.041	RAMSEY AVE	A
023.202.009	RAMSEY AVE	A
023.202.011	RAMSEY AVE	A
023.202.018	RAMSEY AVE	A
023.202.019	RAMSEY AVE	A
023.202.021	RAMSEY AVE	А
023.202.030	NEWTON DR	A
023.202.031	NEWTON DR	A
023.202.038	RAMSEY AVE	A
023.202.039	RAMSEY AVE	Α
023.202.055	WILTON DR	A
023.202.062	RAMSEY AVE	Α
023.202.067	RAMSEY AVE	Α
023.202.069	RAMSEY AVE	Α
023.202.071	RAMSEY AVE	A
023.203.001	WILTON DR	Α
023.203.004	WILTON DR	A
023.203.020	WILTON DR	Α
023.203.021	WILTON DR	A
023.203.039	WILTON DR	Α
023.204.012	WILTON DR	Α
023.204.018	WILTON DR	A
023.204.022	ANDOVER PL @ NEWTON	A
023.204.060	WILTON DR	A
023.204.072	ANDOVER PL	A
023.204.085	ANDOVER PL	A
023.205.019	ANDOVER PL	Α
023.205.020	BLYTHE PL	A
023.205.056	BLYTHE PL	A
023.205.057	BLYTHE PL	A
023.205.058	BLYTHE PL	A
023.206.016	BLYTHE PL @ WILTON	A
023.206.037	BLYTHE PL	A
023.206.041	ORME PL	А

023.211.001	WILTON DR	A
023.211.008	BURTON CIR	A
023.211.009	BURTON CIR	А
023.211.010	BURTON CIR	А
023.211.012	BURTON CIR	А
023.211.053	WILTON DR	В
023.211.064	WILTON DR	Α
023.213.007	BURTON CIR	Α
023.213.008	BURTON CIR	A
023.213.021	WILTON DR	A
023.213.027	WILTON DR	A
023.213.028	WILTON DR	A
023.213.029	WILTON DR	A
023.213.031	WILTON DR	A
023.213.038	BURTON CIR	A
023.213.039	WILTON DR	A
023.213.039	WILTON DR	A
023.213.040	BURTON CIR	A
023.214.002		
		A
023.214.017	WILTON DR	A
023.214.022	WILTON DR	A
023.214.023	WILTON DR	A
023.214.028	BURTON CIR	A
023.214.029	BURTON CIR	A
023.214.030	WILTON DR	A
023.214.032	WILTON DR	A
023.214.033	WILTON DR	A
023.214.039	WILTON DR	A
023.214.040	BURTON CIR	A
023.214.041	BURTON CIR	A
023.214.047	WILTON DR	A
023.214.048	WILTON DR	A
023.215.007	BURTON CIR	A
023.215.008	BURTON CIR	A
023.215.010	BURTON CIR	A
023.215.015	MARGATE AVE @ BURTON CIR	A
023.215.018	BURTON CIR	A
023.215.019	MARGATE AVE @ BURTON CIR	A
023.215.020	BURTON CIR	А
023.215.021	BURTON CIR	A
023.215.022	BURTON CIR	A
023.215.036	MARGATE AVE	A
023.215.049	MARGATE AVE	A
023.215.050	MARGATE AVE	А
023.215.051	MARGATE AVE	Α
023.215.054	BURTON CIR	А
023.215.055	BURTON CIR	А

	2014 PHPRP LISt OF Parcels	
023.215.057	BURTON CIR	А
023.215.058	BURTON CIR	Α
023.215.059	MARGATE AVE	Α
023.215.070	BURTON CIR	А
023.221.037	TRENTON ST	А
023.221.040	TRENTON ST	А
023.222.006	FERN DR @ EMERSON	A
023.222.029	EMERSON RD	Α
023.222.033	EMERSON RD	A
023.222.034	EMERSON RD	В
023.222.047	FERN DR	A
023.222.052	TRENTON ST	A
023.223.013	AMHERST PL	A
023.223.017	TRENTON ST	A
023.223.024	AMHERST PL	A
023.223.024	AMHERST PL	A
023.223.025	NEWTON DR	A
023.233.003	NEWTON DR	A
023.233.006	NEWTON DR	A
023.233.000	LATHAM PL	A
023.233.017	RAMSEY AVE	A
023.233.019	RAMSEY AVE	A
023.233.020	RAMSEY AVE	A
023.233.021	RAMSEY AVE	A
023.233.022	RAMSEY AVE	A
023.233.029	RAMSEY AVE	A
023.233.038	NEWTON DR	A
023.233.040	NEWTON DR	A
023.233.046	NEWTON DR	A
023.233.054	RAMSEY AVE	A
023.233.056	NEWTON DR	A
023.233.058	NEWTON DR	A
023.233.062	NEWTON DR	A
023.233.067	NEWTON DR	A
023.233.068	RAMSEY AVE	A
023.233.075	RAMSEY AVE	A
023.233.076	RAMSEY AVE	A
023.233.077	RAMSEY AVE	A
023.241.048	FERN DR	A
023.243.001	FERN DR	A
023.243.003	FERN DR	A
023.243.004	FERN DR	A
023.243.007	FERN DR	A
023.243.008	FERN DR	A
023.243.013	EMERSON RD	A
023.243.014	EMERSON RD	A
023.243.016	EMERSON RD	А

023.243.028	FERN DR	А
023.243.030	EMERSON RD	А
023.243.038	FERN DR	Α
023.243.039	EMERSON RD	А
023.243.040	EMERSON RD @ FERN	А
023.243.041	EMERSON RD	А
023.244.001	HWY 1	В
023.244.002	FERN DR	Α
023.251.005	BURTON DR	A
023.251.021	YORKSHIRE DR	A
023.251.026	YORKSHIRE DR	A
023.251.045	YORKSHIRE DR	A
023.251.046	BURTON DR	A
023.261.003	ALBAN PL	A
023.261.030	ALBAN PL	A
023.261.032	ALBAN PL ALBAN PL	A
023.261.032	ALBAN PL ALBAN PL	A
023.261.039	ALBAN PL ALBAN PL	
023.261.039	TRENTON ST	A
		A
023.261.043	TRENTON ST	A
023.271.002	EMERSON RD	A
023.271.010	EMERSON RD	A
023.271.011	EMERSON RD	A
023.271.013	EMERSON RD	A
023.271.014	EMERSON RD	A
023.271.017	EMERSON RD	A
023.271.023	ROMNEY DR	А
023.271.025	ROMNEY DR	A
023.271.033	EMERSON RD	А
023.271.035	EMERSON RD	А
023.271.042	ROMNEY DR	А
023.271.043	ROMNEY DR @ AMHERST	А
023.271.044	AMHERST PL	А
023.271.045	EMERSON RD	А
023.271.049	ROMNEY DR	А
023.271.050	EMERSON RD	Α
023.271.051	EMERSON RD	А
023.271.053	ROMNEY DR	А
023.272.012	ROMNEY DR	А
023.272.013	AMHERST PL	В
023.272.014	ALBAN PL	В
023.272.015	ALBAN PL	В
023.272.016	ALBAN PL	A
023.272.017	LANGTON ST	A
023.272.021	LANGTON ST	A
023.272.022	LANGTON ST	A
023.272.033	ALBAN PL @ LANGTON	A
023.272.033		7

023.272.037	LANGTON ST	А
023.281.013	NEWPORT AVE	А
023.281.029	CAMBORNE PL	A
023.281.033	CAMBORNE PL	A
023.282.004	NEWPORT AVE	A
023.282.009	NEWPORT AVE	А
023.282.033	SANDOWN PL	A
023.282.034	SANDOWN PL	В
023.282.070	NEWPORT AVE TO FERN DR	A
023.282.072	FERN DR	В
023.291.003	WILCOMBE RD	A
023.291.014	WILCOMBE RD	A
023.291.016	WILCOMBE RD	A
023.291.031	LEONA DR	A
023.291.032	LEONA DR	Α
023.291.062	LEONA DR	А
023.292.042	LEONA DR	А
023.293.045	FERN DR @ BURTON	А
023.293.050	BURTON DR	А
023.293.055	CAMBORNE PL	А
023.302.001	PINERIDGE DR @ PIERCE	А
023.303.028	WILCOMBE RD	А
023.303.045	WILCOMBE RD	А
023.311.006	ALBAN PL	А
023.311.009	ALBAN PL	А
023.312.007	ALBAN PL	А
023.312.012	ALBAN PL	А
023.312.018	COWPER ST	А
023.312.020	COWPER ST	А
023.312.021	COWPER ST	А
023.312.024	KENNETH DR @ COWPER	А
023.313.018	ALBAN PL	А
023.313.020	ALBAN PL	А
023.321.001	ROMNEY DR	А
023.321.012	LANGTON ST	А
023.321.013	LANGTON ST	А
023.321.014	LANGTON ST	А
023.321.020	LANGTON ST	A
023.322.006	LANGTON ST	A
023.322.016	COWPER ST	A
023.322.024	LANGTON ST	A
023.322.025	LANGTON ST	A
023.331.001	LANGTON ST	A
023.331.002	SANDOWN PL	A
023.331.007	SANDOWN PL	A
023.331.014	SANDOWN PL	A
023.331.023	LUDLOW AVE	A
023.331.023		A

023.331.031	EMERSON RD	А
023.331.032	EMERSON RD	A
023.331.037	LUDLOW AVE	A
023.331.058	SANDOWN PL	A
023.332.007	EMERSON RD	А
023.332.013	EMERSON RD	А
023.332.020	EMERSON RD	А
023.332.023	LUDLOW AVE	A
023.332.028	LUDLOW AVE	Α
023.333.002	EMERSON RD	А
023.333.007	ROMNEY DR	Α
023.333.008	ROMNEY DR	Α
023.333.024	EMERSON RD	A
023.333.028	EMERSON RD	A
023.333.029	EMERSON RD	A
023.333.033	ROMNEY DR	A
023.333.034	ROMNET DR	A
023.333.035	EMERSON RD	A
023.333.036	EMERSON RD	A
023.333.037	EMERSON RD	A
023.333.038	ROMNEY DR	A
023.333.042		
	EMERSON RD	A
023.341.019		A
023.341.020		A
023.341.021		A
023.341.022	CAMBORNE PL	A
023.341.023	CAMBORNE PL	A
023.341.024	CAMBORNE PL	A
023.341.031	SANDOWN PL	A
023.341.032	SANDOWN PL	A
023.341.033	SANDOWN PL	A
023.341.069	CAMBORNE PL	A
023.341.074	SANDOWN PL	A
023.341.077	SANDOWN PL	A
023.341.078	SANDOWN PL @ ARDATH	A
023.341.084	SANDOWN PL	В
023.341.085	CAMBORNE	A
023.341.087	CAMBORNE PL	А
023.352.007	LEONA DR	А
023.352.030	LEONA DR	A
023.352.034	LEONA DR	A
023.353.002	BURTON DR @ NEWPORT	A
023.353.012	BURTON TO CAMBORNE	A
023.353.024	CAMBORNE PL	Α
023.353.025	CAMBORNE PL	А
023.353.033	NEWPORT AVE	А
023.353.034	NEWPORT AVE	А

023.353.057	BURTON DR	В
023.361.041	PINERIDGE DR	А
023.361.052	PINERIDGE DR	А
023.362.008	KERRY AVE	А
023.363.001	PIERCE AVE	Α
023.363.002	PIERCE AVE	Α
023.363.020	WILCOMBE RD	Α
023.371.005	WALLACE AVE	Α
023.371.012	PINERIDGE DR	A
023.372.004	MARJORIE PL	A
023.372.008	MARJORIE PL	A
023.373.005	MARJORIE PL	A
023.373.008	MARJORIE PL	A
023.373.009	MARJORIE PL	A
023.373.010	MARJORIE PL	A
023.373.010	MARJORIE PL @ MALVERN	A
023.373.012	MALVERN ST @ ERNEST	A
023.373.034	ERNEST PL	A
023.373.034	ERNEST PL	A
023.373.035		
	ERNEST PL	A
023.373.040	ERNEST PL	A
023.373.041	ERNEST PL	A
023.381.042	MCCABE DR	A
023.381.049	GREEN ST	A
023.381.056	GREEN ST	A
023.382.018	MCCABE DR	A
023.382.020	MCCABE DR	A
023.382.021	MCCABE DR	A
023.382.028	MCCABE DR	A
023.382.031	MCCABE DR	A
023.382.032	MCCABE DR	A
023.382.033	ADAMS ST	A
023.382.034	MCCABE DR	A
023.382.038	ADAMS ST	A
023.382.044	ADAMS ST	A
023.382.046	ADAMS ST	A
023.382.050	ADAMS ST	A
023.382.055	ADAMS ST & MCCABE @ ORIN	А
023.382.056	ADAMS ST	A
023.383.013	MALVERN ST	A
023.383.014	MALVERN ST	А
023.383.028	MALVERN ST	A
023.383.039	MALVERN ST	А
023.383.041	ADAMS ST	А
023.383.048	ADAMS ST	А
023.383.057	MALVERN ST	А
023.391.001	TWEED AVE	А

023.391.004	HADDON DR	A
023.391.009	DREYDON AVE	A
023.391.011	COWPER ST	A
023.391.016	COWPER ST @ HADDON	А
023.391.018	HADDON DR	А
023.391.019	HADDON DR	А
023.391.021	COWPER ST	А
023.391.026	HADDON DR	А
023.391.027	HADDON DR	А
023.391.028	HADDON DR	А
023.391.035	COWPER ST	Α
023.391.036	COWPER ST	А
023.391.048	HADDON DR	A
023.391.049	HADDON DR	A
023.391.050	HADDON DR	A
023.391.051	DREYDON AVE	A
023.391.051	DREYDON AVE	A
023.391.052	HADDON DR	A
023.391.054	HADDON DR	A
023.391.058 023.392.001		A A
023.392.009	NORWICH AVE	A
023.392.013	NORWICH AVE	A
023.392.028	NORWICH AVE	A
023.401.005	HADDON DR	A
023.401.013	ARDATH DR	A
023.401.020	HADDON DR	A
023.401.023	ARDATH DR	A
023.401.024	ARDATH DR	A
023.402.001	ARDATH DR	A
023.402.006	LANGTON ST	A
023.402.007	LANGTON ST	A
023.402.014	COWPER ST	А
023.402.015	ARDATH DR	А
023.402.018	LANGTON ST	A
023.403.008	WOODVIEW AVE	А
023.403.019	ARDATH DR	A
023.403.024	ARDATH DR	A
023.403.026	ARDATH DR @ LANGTON	A
023.411.002	ROGERS DR	A
023.411.003	ROGERS DR	А
023.411.004	ROGERS DR	В
023.411.005	ROGERS DR	В
023.411.006	ROGERS DR	В
023.411.007	ROGERS DR	В
023.411.008	ROGERS DR	В
023.411.009	ROGERS DR	В
L		-

000 444 040		
023.411.019	PINE CT	A
023.411.020	PINE CT	A
023.411.024	PINE CT	В
023.422.023	MARTINDALE RD	A
023.423.001	PINE CT	A
023.423.002	PINE CT	А
023.423.003	PINE CT	А
023.423.004	PINE CT	А
023.423.005	ROGERS DR	А
023.423.006	ROGERS DR	А
023.423.007	ROGERS DR	Α
023.423.008	ROGERS DR	А
023.423.009	ROGERS DR	А
023.423.018	PINEY WAY	А
023.423.019	PINEY WAY	Α
023.423.020	PINEY WAY	A
023.423.034	ROGERS DR	A
023.423.037	MARTINDALE & PINEY WAY	A
023.424.003	YORKSHIRE DR	A
023.424.025	YORKSHIRE DR	A
023.425.002	YORKSHIRE DR	A
023.425.032	BURTON DR	A
023.425.060	YORKSHIRE DR	A
023.425.061	YORKSHIRE DR	A
023.432.004	BURTON DR	
		A
023.432.005	BURTON DR	A
023.432.011	BURTON DR	A
023.432.019	BURTON DR	A
023.432.020	PATTERSON PL @ BURTON	A
023.432.022	BURTON DR	Α
023.441.008	BURTON DR	A
023.451.008	BANBURY RD	A
023.451.009	BANBURY RD	A
023.451.011	BANBURY RD	A
023.451.015	MALVERN ST	A
023.451.016	MALVERN ST	A
023.451.019	MALVERN ST	A
023.451.020	MALVERN ST	А
023.451.021	MALVERN ST	A
023.451.026	MALVERN ST	В
023.451.027	ORIN PL	В
023.451.028	ORIN PL	В
023.451.029	ORIN PL	В
023.451.031	MALVERN ST	В
023.451.032	MALVERN ST	В
023.451.036	BANBURY RD	A
023.452.008	BANBURY RD	A

023.452.016	BANBURY RD	А
023.452.017	MALVERN ST @ BANBURY	А
023.453.002	BANBURY RD	А
023.453.004	MALVERN ST	А
023.461.002	PATTERSON PL	Α
023.461.012	ASCOT CT	А
023.461.020	BUCKINGHAM PL	Α
023.461.021	BUCKINGHAM PL	А
023.461.024	PATTERSON PL	A
023.461.028	BUCKINGHAM PL	A
023.462.009	BUCKINGHAM PL @ EVENSONG	A
023.462.012	SMITH CT	A
023.462.013	SMITH CT	A
023.462.015	SMITH CT	A
023.462.016	BUCKINGHAM PL	A
023.462.022	WOOD DR	A
023.471.001	WOOD DR	A
023.471.018	WOOD DR	A
023.471.018	WOOD DR	A
023.481.001	EVENSONG WAY @ MACLEOD	
		A
023.481.010	WOOD DR	A
023.481.015	WOOD DR	A
023.482.004	WOOD DR	A
023.492.001	MACLEOD WAY	A
023.492.002	MACLEOD WAY	A
023.492.003	MACLEOD WAY	A
023.492.004	MACLEOD WAY	A
023.492.005	MACLEOD WAY	A
023.492.006	MACLEOD WAY	A
023.492.007	MACLEOD WAY	A
023.492.008	MACLEOD WAY	A
023.492.009	MACLEOD WAY	A
023.492.010	MACLEOD WAY	A
023.492.011	MACLEOD WAY	A
023.492.012	MACLEOD WAY	A
023.492.013	MACLEOD WAY	A
023.492.014	MACLEOD WAY	A
023.492.015	MACLEOD WAY	A
023.492.016	MACLEOD WAY	А
023.492.017	MACLEOD WAY	А
023.492.018	MACLEOD WAY	А
023.492.019	MACLEOD WAY	A
023.492.020	MACLEOD WAY	A
023.492.021	MACLEOD WAY	A
023.492.022	MACLEOD WAY	A
023.492.023	MACLEOD WAY	A
023.492.024	MACLEOD WAY	А

023.492.025	MACLEOD WAY	А
023.492.026	MACLEOD WAY	А
023.492.027	MACLEOD WAY	А
023.492.028	MACLEOD WAY	А
023.492.029	MACLEOD WAY	А
023.492.030	MACLEOD WAY	Α
023.492.031	MACLEOD WAY	Α
023.492.032	MACLEOD WAY	A
023.492.033	MACLEOD WAY	A
024.011.001	DOVEDALE AVE @ DORKING	A
024.011.008	DOVEDALE AVE	A
024.011.017	LANGTON ST	A
024.011.019	LANGTON ST	A
024.011.021	DOVEDALE AVE	A
024.011.035 024.011.043		A
	LANGTON ST	A
024.011.044	LANGTON ST	A
024.011.047	DOVEDALE AVE	A
024.011.049	LANGTON ST	A
024.011.056	DOVEDALE AVE	A
024.011.057	DOVEDALE AVE	A
024.011.060	DOVEDALE AVE	А
024.011.061	LANGTON ST	А
024.012.004	LANGTON ST	А
024.012.005	LANGTON ST	А
024.012.008	COWPER ST	А
024.012.009	LANGTON ST	А
024.012.010	COWPER ST	А
024.012.013	COWPER ST	А
024.012.018	LANGTON ST	В
024.013.016	COWPER ST	А
024.013.022	COWPER ST	А
024.013.023	COWPER ST	А
024.013.025	RADCLIFF AVE	А
024.013.027	COWPER ST	А
024.013.039	RADCLIFF AVE	Α
024.013.040	DREYDON AVE	Α
024.013.047	RADCLIFF AVE	A
024.013.048	COWPER ST	A
024.013.049	COWPER ST	A
024.021.007	DOWNING AVE	A
024.021.007	DOVEDALE AVE	A
024.021.013	DOVEDALE AVE	A
024.021.021	DOVEDALE AVE	
		A
024.021.030		A
024.021.034	DOWNING AVE	A
024.021.042	DOWNING AVE	A

024.021.043	DOWNING AVE	А
024.022.038	CARDIFF DR @ DOWNING	А
024.022.039	CARDIFF DR	A
024.022.054	CARDIFF DR	Α
024.022.055	CARDIFF DR	А
024.031.003	ARDATH DR	Α
024.031.004	SANDOWN PL	A
024.031.005	SANDOWN PL	A
024.031.007	DORKING AVE	A
024.031.008	SANDOWN PL	A
024.031.009	SANDOWN PL	A
024.031.012	ARDATH DR	A
024.031.019	DORKING AVE	A
024.031.020	DORKING AVE	A
024.031.021	SANDOWN PL	A
024.031.021	DORKING AVE	A
024.031.023	DORKING AVE	A
024.031.024		
	DORKING AVE @ RODMAN	A
024.032.011	CARDIFF DR	A
024.032.012	CARDIFF DR	A
024.032.016	DORKING AVE	A
024.032.017	DORKING AVE	A
024.033.003	ARDATH DR	A
024.033.005	ARDATH DR	A
024.033.009	BURTON DR	A
024.033.010	BURTON DR	A
024.033.012	BURTON DR	A
024.033.014	BURTON DR	A
024.033.015	BURTON DR	А
024.033.021	BURTON DR	А
024.033.034	SANDOWN PL	А
024.033.036	SANDOWN PL	A
024.033.037	SANDOWN PL	А
024.033.042	SANDOWN PL	A
024.033.045	SANDOWN PL	A
024.033.047	ARDATH DR	A
024.033.048	BURTON DR	A
024.033.049	SANDOWN PL	А
024.033.050	BURTON DR	Α
024.033.051	BURTON DR	A
024.034.012	CARDIFF DR	A
024.034.013	SANDOWN PL	A
024.034.035	SANDOWN PL	A
024.034.043	SANDOWN PL	A
024.034.056	SANDOWN PL	A
024.041.003	PIERCE AVE	A
024.041.005	PIERCE AVE	A
027.071.003		

024.041.007	PIERCE AVE	А
024.041.010	PIERCE AVE	А
024.041.011	PIERCE AVE	Α
024.041.022	WILCOMBE RD	А
024.041.023	PIERCE AVE	А
024.042.016	LEONA DR	А
024.042.017	LEONA DR	Α
024.042.024	WILCOMBE RD	Α
024.042.030	WILCOMBE RD	Α
024.042.039	ARDATH DR @ LEONA	A
024.042.045	WILCOMBE RD	Α
024.042.046	WILCOMBE RD	A
024.042.047	WILCOMBE RD	A
024.042.052	LEONA DR	A
024.043.007	BURTON DR	A
024.043.007	ARDATH DR	A
024.043.008	LEONA DR	A
024.043.018	LEONA DR	A
024.043.018	LEONA DR	
		A
024.043.021	LEONA DR	A
024.043.023	LEONA DR	A
024.052.004	RICHARD AVE @ TAFT PL	A
024.053.002	LAWSON PL	A
024.053.003	LAWSON PL	A
024.053.005	LAWSON PL	A
024.053.006	TAFT PL	A
024.053.011	RICHARD AVE @ LAWSON	A
024.054.010	MILLS ST @ MALVERN	A
024.061.009	MILLS ST	A
024.061.010	MILLS ST	A
024.061.011	MILLS ST	А
024.061.013	MCCABE DR	A
024.061.023	ARDATH DR	A
024.061.025	MILLS ST	A
024.061.027	ARDATH DR @ MCCABE DR	А
024.061.028	MCCABE DR	А
024.061.032	MILLS ST @ ARDATH	А
024.061.033	ARDATH DR	А
024.061.042	MCCABE DR	A
024.061.044	MILLS ST	А
024.061.045	MILLS ST	А
024.061.046	MILLS ST	А
024.061.049	MCCABE DR	A
024.061.051	MILLS ST	A
024.062.001	ARDATH DR	A
024.062.002	ARDATH DR	A
024.062.003	ARDATH DR	A
-=		· · ·

024.062.005	ARDATH DR	А
024.062.006	BURTON DR	А
024.062.007	ARDATH DR	А
024.062.012	ARDATH DR	А
024.062.014	LONDONDERRY LN	А
024.062.021	SPENCER ST	А
024.062.023	LONDONDERRY LN	Α
024.062.029	ARDATH DR	A
024.062.035	SPENCER ST	A
024.062.038	SPENCER ST	A
024.062.040	ARDATH DR	A
024.062.042	SPENCER ST	A
024.062.043	SPENCER ST	A
024.062.045	ARDATH DR	A
024.063.055	SPENCER ST	A
024.063.085	PINERIDGE DR	A
024.071.021	GREEN ST	A
024.071.029		
	GREEN ST	A
024.081.005	MELROSE AVE	A
024.081.014	LANGTON ST	A
024.081.015	RADCLIFF AVE	A
024.081.017	LANGTON ST	A
024.081.020	RADCLIFF AVE	A
024.081.021	LANGTON ST	A
024.081.028	MELROSE AVE	A
024.081.030	RADCLIFF AVE	A
024.081.033	RADCLIFF AVE	A
024.081.049	MELROSE AVE	A
024.081.051	MELROSE AVE	A
024.081.053	MELROSE AVE	A
024.082.003	DREYDON AVE	A
024.082.010	DREYDON AVE	A
024.082.013	NORWICH AVE	A
024.082.016	DREYDON AVE	А
024.082.018	NORWICH AVE	А
024.082.020	DREYDON AVE	А
024.082.022	NORWICH AVE	А
024.091.004	DOVEDALE AVE	А
024.091.014	DOWNING AVE	A
024.091.018	DOVEDALE AVE	А
024.091.027	BERWICK DR	А
024.092.002	LANGTON ST	А
024.092.003	LANGTON ST	А
024.092.004	LANGTON ST	A
024.092.007	DOVEDALE AVE	A
024.092.009	LANGTON ST	A
024.092.012	DOVEDALE AVE	A
L		

024.092.013	DOVEDALE AVE	А
024.092.019	DOVEDALE AVE	А
024.092.024	LANGTON ST	A
024.092.026	RADCLIFF AVE @ DOVEDALE	А
024.093.011	BERWICK DR	А
024.093.032	BERWICK DR	А
024.101.001	BURTON DR	Α
024.101.003	BURTON DR	А
024.101.023	SANDOWN PL	A
024.101.024	BURTON DR	A
024.101.041	SANDOWN PL	A
024.101.042	SANDOWN PL	A
024.101.047	SANDOWN PL	A
024.101.048	SANDOWN PL	A
024.101.050	BURTON DR	A
024.101.030	SANDOWN PL	A
024.102.008	CARDIFF DR @ BERWICK	A
024.102.017	CARDIT DR & BERWICK	A
024.102.024	SANDOWN PL	A
024.102.028	BERWICK DR	
		A
024.103.006	BERWICK DR	A
024.103.007	SANDOWN PL	A
024.103.009	CARDIFF DR	A
024.103.015	BERWICK DR	A
024.111.017	LEONA DR	A
024.112.005	BURTON DR	A
024.112.023	LEONA DR	A
024.112.034	LEONA DR & ROSS RD @ BURTON DR	A
024.112.035	BURTON DR	A
024.122.001	ARDATH DR	A
024.122.003	ARDATH DR	A
024.122.004	PIERCE AVE	A
024.122.006	RICHARD AVE	A
024.122.012	PIERCE AVE	A
024.122.015	RICHARD AVE	A
024.122.020	PIERCE AVE	A
024.123.002	ORVILLE AVE	A
024.123.004	ORVILLE PL	A
024.123.005	ORVILLE AVE	A
024.123.006	ORVILLE AVE	А
024.123.009	BRADFORD PL	А
024.123.012	BRADFORD PL	А
024.123.013	BRADFORD PL	А
024.123.014	BRADFORD PL	А
024.123.016	PIERCE AVE	А
024.123.019	PIERCE AVE	А
024.123.023	PIERCE AVE	А

024.123.028	PIERCE AVE	A
024.123.034	ROSS RD	A
024.123.035	ROSS RD	Α
024.123.036	ROSS RD	A
024.123.037	ROSS RD	A
024.123.042	ROSS RD	А
024.123.050	PIERCE AVE	Α
024.131.006	MELROSE AVE	Α
024.131.007	MELROSE AVE	Α
024.131.013	LANGTON ST	A
024.131.017	MELROSE AVE	Α
024.131.024	LANGTON ST	A
024.131.025	MELROSE AVE	A
024.131.035	LANGTON ST	A
024.131.040	BERWICK DR	A
024.132.005	MELROSE AVE	A
024.132.016	DREYDON AVE	A
024.132.025	MELROSE AVE	A
024.132.031	DREYDON AVE	A
024.132.031	DREYDON AVE	A
024.132.039	MELROSE AVE	A
	DREYDON AVE	
024.132.040		A
024.141.002	PINERIDGE DR	A
024.141.007		A
024.141.017	STUART ST	A
024.141.022	STUART ST	A
024.141.023	STUART ST	A
024.141.045	PINERIDGE DR	A
024.142.007	RICHARD AVE	A
024.142.008	RICHARD AVE	A
024.142.019	STUART ST	A
024.142.031	STUART @ HOLDEN	A
024.142.032	STUART ST	A
024.142.034	STUART ST	A
024.142.035	RICHARD AVE	A
024.142.038	LAWSON PL @ STEWART	A
024.142.039	RICHARD AVE	A
024.142.041	STUART ST	A
024.143.015	RICHARD AVE	A
024.143.016	RICHARD AVE	A
024.143.018	RICHARD AVE	A
024.143.019	RICHARD AVE	А
024.143.021	PIERCE AVE	A
024.143.022	PIERCE AVE	A
024.143.023	PIERCE AVE	A
024.143.024	PIERCE AVE	A
024.143.027	PIERCE AVE	A
024.143.027		A

024.143.028	RICHARD AVE	А
024.143.030	PIERCE AVE	А
024.151.007	BRADFORD RD	A
024.151.009	BRADFORD RD	A
024.151.010	BRADFORD RD	A
024.151.011	BRADFORD RD	A
024.151.014	ORVILLE AVE	А
024.151.018	BRADFORD RD	A
024.151.020	BRADFORD RD	A
024.151.021	ORVILLE AVE	A
024.151.024	ORVILLE AVE	A
024.151.029	BRADFORD RD	Α
024.151.031	ORVILLE AVE	А
024.152.003	ORVILLE AVE	A
024.152.006	BURTON DR	A
024.152.007	BURTON DR	Α
024.152.009	ORVILLE AVE	А
024.152.012	ORVILLE AVE	А
024.152.019	BURTON DR	A
024.152.021	BURTON DR	Α
024.152.023	BURTON DR	A
024.152.024	BURTON DR @ ORVILLE	Α
024.152.025	BURTON DR	A
024.152.026	BURTON DR	A
024.161.004	PIERCE AVE	Α
024.161.006	RICHARD AVE	Α
024.161.007	PIERCE AVE	A
024.161.009	PIERCE AVE	A
024.161.011	PIERCE AVE	Α
024.161.014	RICHARD AVE	Α
024.161.016	RICHARD AVE	A
024.161.022	PIERCE AVE	A
024.161.023	PIERCE AVE	A
024.161.025	RICHARD AVE	A
024.161.026	RICHARD AVE	A
024.161.027	RICHARD AVE	A
024.162.005	PIERCE AVE	A
024.162.010	BRADFORD RD	A
024.162.011	BRADFORD RD	A
024.162.013	PIERCE AVE	A
024.162.014	PIERCE AVE	A
024.162.016	PIERCE AVE	A
024.162.018	PIERCE AVE	A
024.162.019	PIERCE AVE	A
024.162.020	BRADFORD RD	A
024.162.021	PIERCE AVE	A
024.162.023	BRADFORD RD	A

024.162.027	PIERCE AVE	A
024.162.029	BRADFORD RD	A
024.162.030	BRADFORD	А
024.162.031	BRADFORD RD	А
024.162.032	BRADFORD RD	Α
024.171.015	PINERIDGE DR	Α
024.171.017	PINERIDGE DR	А
024.171.021	PINERIDGE DR	А
024.171.025	PINERIDGE DR	А
024.171.026	PINERIDGE DR	Α
024.171.027	PINERIDGE DR	Α
024.171.028	PINERIDGE DR	Α
024.172.005	STUART ST	А
024.172.014	RICHARD AVE	А
024.172.031	STUART ST	Α
024.181.001	LONDONDERRY LN	Α
024.181.010	LONDONDERRY LN	Α
024.181.011	LONDONDERRY LN	Α
024.181.016	SPENCER ST	Α
024.181.017	SPENCER ST	Α
024.181.018	SPENCER ST	A
024.181.028	SPENCER ST	Α
024.181.031	SPENCER ST	Α
024.181.033	SPENCER ST	A
024.181.039	LONDONDERRY LN	Α
024.181.041	SPENCER ST	Α
024.181.042	SPENCER ST	A
024.181.044	SPENCER ST	A
024.181.048	LONDONDERRY LN	A
024.181.049	LONDONDERRY LN	A
024.181.050	SPENCER ST	A
024.181.052	LONDONDERRY LN	Α
024.181.053	SPENCER ST	Α
024.182.014	SPENCER ST	A
024.182.024	PINERIDGE DR	Α
024.182.025	PINERIDGE DR	Α
024.182.028	PINERIDGE DR	A
024.182.029	PINERIDGE DR	A
024.182.035	SPENCER ST	A
024.182.040	SPENCER ST	A
024.182.041	SPENCER ST	A
024.182.042	PINERIDGE DR	A
024.182.043	SPENCER ST	A
024.182.045	PINERIDGE DR	A
024.182.040	SPENCER ST	A
024.182.053	SPENCER ST	A
024.191.005	LONDONDERRY LN	A
027.191.003		A

024.191.006	LONDONDERRY LN @ ARLISS	А
024.191.007	ARLISS DR	A
024.191.013	ARLISS DR	A
024.191.024	GREEN ST	A
024.191.038	GREEN ST	Α
024.191.052	LONDONDERRY LN @ ARDATH	A
024.191.056	ARDATH DR	A
024.191.057	ARDATH DR	A
024.191.058	ARDATH DR	А
024.191.059	ARDATH DR	A
024.191.061	GREEN ST @ LONDERRY LN	A
024.191.062	GREEN ST @ LONDONDERRY LN	A
024.191.063	GREEN ST @ LONDONDERRY	А
024.201.005	BURTON DR	A
024.201.011	BURTON DR	A
024.201.012	BURTON DR	A
024.201.020	BURTON DR	A
024.201.021	ORVILLE AVE	A
024.201.022	BURTON DR	A
024.202.010	BURTON DR	Α
024.202.011	BURTON DR	A
024.202.012	BURTON DR	Α
024.202.019	BURTON DR	Α
024.202.020	BURTON DR	A
024.202.029	BURTON DR	A
024.211.013	RICHARD AVE	Α
024.211.021	RICHARD AVE	Α
024.211.023	PIERCE AVE	A
024.211.024	PIERCE AVE	A
024.211.026	PIERCE AVE	A
024.211.028	PIERCE AVE	А
024.211.029	PIERCE AVE	A
024.211.032	PIERCE AVE	A
024.211.034	RICHARD AVE	A
024.212.002	PIERCE AVE	А
024.212.003	BRADFORD RD	A
024.212.007	BRADFORD RD	A
024.212.009	PIERCE AVE	A
024.212.011	PIERCE AVE	A
024.212.013	BRADFORD RD	A
024.212.015	BRADFORD RD	A
024.212.017	BRADFORD RD	A
024.212.019	PIERCE AVE	A
024.212.020	BRADFORD RD	A
024.212.021	PIERCE AVE	A
004 040 000		
024.212.023	BRADFORD RD	А

024.221.014	PINERIDGE DR	А
024.221.016	STUART ST	Α
024.221.018	STUART ST	А
024.221.029	STUART ST	А
024.221.038	STUART ST @ MERLYN / PINERIDGE	Α
024.222.007	RICHARD AVE	Α
024.222.014	RICHARD AVE	Α
024.222.017	RICHARD AVE	A
024.222.020	MERLYN AVE @ STUART ST	A
024.222.023	RICHARD AVE	A
024.231.001	SPENCER ST	A
024.231.016	SPENCER ST	A
024.231.010	PINERIDGE DR	A
024.231.020	PINERIDGE DR	A
024.231.020	PINERIDGE DR	A
024.231.021	SPENCER ST	A
024.231.022	SPENCER ST	A
024.231.023		
024.231.028	PINERIDGE DR	A .
	SPENCER ST	A
024.231.037	SPENCER ST	A
024.231.042	PINERIDGE DR	A
024.231.045	PINERIDGE DR	A
024.231.046	PINERIDGE DR	A
024.241.004	ARLISS DR	A
024.241.008	LONDONDERRY LN	A
024.241.015	LONDONDERRY LN	A
024.241.019	LONDONDERRY LN	A
024.241.025	ARLISS DR	A
024.241.026	ARLISS DR	A
024.242.025	HUDSON AVE	A
024.242.039	HUDSON AVE	А
024.242.054	ARLISS DR	А
024.242.055	HUDSON AVE	А
024.243.008	HUDSON AVE	А
024.243.009	HUDSON AVE	А
024.243.010	HUDSON AVE	А
024.243.045	LONDONDERRY LN	А
024.243.054	SPENCER ST	А
024.243.056	SPENCER ST	А
024.243.058	SPENCER ST	А
024.243.059	SPENCER ST	Α
024.252.003	LONDON LN	А
024.252.004	LONDON LN	А
024.252.005	LONDON LN	A
024.252.013	ROSCOE PL	Α
024.252.021	ROSCOE	Α
024.252.022	ROSCOE PL	Α

024.252.023	ROSCOE PL	A
024.252.024	ARLISS DR	А
024.252.035	ARLISS DR	А
024.252.037	ARLISS DR	А
024.252.038	ARLISS DR	А
024.252.042	PICKWICK LN	А
024.252.043	PICKWICK LN	Α
024.252.046	LONDON LN	А
024.253.001	GREEN ST	А
024.253.002	GREEN ST	А
024.253.003	GREEN ST	A
024.253.006	GREEN ST	A
024.253.007	GREEN ST	A
024.253.008	GREEN ST	A
024.253.010	GREEN ST	Α
024.253.011	GREEN ST	Α
024.253.012	GREEN ST	Α
024.253.014	ARLISS DR	Α
024.253.016	ARLISS DR	A
024.253.017	ARLISS DR	A
024.253.019	ARLISS DR	A
024.253.020	GREEN ST	A
024.261.007	PIERCE AVE	A
024.261.010	PIERCE AVE	A
024.261.013	BRADFORD RD	A
024.261.016	PIERCE AVE	A
024.261.017	BRADFORD RD	A
024.261.025	PIERCE AVE	A
024.261.027	PIERCE AVE	A
024.262.003	KAY ST	A
024.262.014	KAY ST	A
024.262.017	BRADFORD RD	A
024.262.020	BRADFORD RD	A
024.262.021	BURTON DR	A
024.262.023	BURTON DR	A
024.262.024	BRADFORD RD	A
024.262.032	BRADFORD RD	A
024.262.036	BRADFORD RD	A
024.262.038	BURTON DR	A
024.262.043	BRADFORD RD @ BURTON DR	A
024.262.044	BRADFORD RD	A
024.282.044	PIERCE AVE	A
024.271.008	PIERCE AVE PIERCE AVE	A
024.271.010	PIERCE AVE PIERCE AVE	
024.271.011	RICHARD AVE	A
		Α
024.271.020	RICHARD AVE	A
024.271.021	RICHARD AVE	A

RICHARD AVE	А
RICHARD AVE	А
STUART ST @ MERLYN	А
PINERIDGE DR	А
BRADFORD	А
PINERIDGE DR	А
PINERIDGE DR	А
BRADFORD RD	А
PINERIDGE DR	А
STUART ST	А
PINERIDGE DR	А
PINERIDGE DR	А
STUART ST	А
PRESTON ST	А
PRESTON ST	А
PRESTON ST	А
PRESTON ST	А
PRESTON TO SPENCER (STREET TO STREET)	А
SPENCER ST	А
PINERIDGE DR	A
PINERIDGE DR	А
SPENCER ST	А
PINERIDGE DR	A
PINERIDGE DR	A
SPENCER ST	A
PINERIDGE DR	A
PRESTON ST	Α
PRESTON ST	А
PRESTON ST	A
PRESTON ST	A
PICKWICK LN @ SPENCER	А
PRESTON ST	A
PRESTON ST	A
SPENCER ST	A
PRESTON ST	A
SPENCER ST	A
	A
	A
	A
	A
	A
LONDON LN	В
	RICHARD AVESTUART ST @ MERLYNPINERIDGE DRBRADFORDPINERIDGE DRPINERIDGE DRBRADFORD RDPINERIDGE DRSTUART STPINERIDGE DRSTUART STPINERIDGE DRSTUART STPRESTON STPRESTON STPRESTON STPRESTON STPRESTON TO SPENCER (STREET TO STREET)SPENCER STPINERIDGE DRPINERIDGE DRPRESTON TO SPENCER STPRESTON TO SPENCER STPINERIDGE DRSPENCER STPINERIDGE DRSPENCER STPINERIDGE DRPRESTON STPRESTON ST <t< td=""></t<>

024.301.032 PICKWICK LN A 024.301.034 PICKWICK LN @ LINDEN CT A 024.311.002 LONDON LN A 024.311.003 LONDON LN A 024.311.004 LONDON LN A 024.311.005 LONDON LN A 024.311.006 GREEN ST A 024.311.006 GREEN ST A 024.311.007 GREEN ST A 024.311.008 GREEN ST A 024.311.011 LONDON LN A 024.311.012 LONDON LN A 024.311.035 LONDON LN A 024.311.036 LONDON LN A 024.311.036 LONDON LN A 024.311.037 LONDON LN A 024.311.036 LONDON LN A 024.312.002 LONDON L			
024.311.002 LONDON LN A 024.311.003 LONDON LN A 024.311.004 LONDON LN A 024.311.005 LONDON LN A 024.311.006 GREEN ST A 024.311.006 GREEN ST A 024.311.008 GREEN ST A 024.311.011 LONDON LN A 024.311.012 LONDON LN A 024.311.012 LONDON LN A 024.311.029 GREEN ST A 024.311.035 LONDON LN A 024.311.036 LONDON LN A 024.311.035 LONDON LN A 024.311.036 LONDON LN A 024.311.037 LONDON LN A 024.312.010 PICKWICK LN A 024.312.016 LONDON LN A 024.312.022 LONDON LN A 024.312.023 LONDON LN A 024.312.023 LONDON LN A 024.312.023 LONDON LN	024.301.032	PICKWICK LN	А
024.311.003 LONDON LN A 024.311.004 LONDON LN A 024.311.005 LONDON LN A 024.311.006 GREEN ST A 024.311.007 GREEN ST A 024.311.008 GREEN ST A 024.311.001 LONDON LN A 024.311.012 LONDON LN A 024.311.029 GREEN ST A 024.311.035 LONDON LN A 024.311.037 LONDON LN A 024.311.037 LONDON LN A 024.311.037 LONDON LN A 024.312.001 PICKWICK LN A 024.312.018 LINDEN CT A 024.312.021 LONDON LN A 024.312.022 LONDON LN A 024.312.023 LONDON LN A 024.312.024 LONDON LN A 024.312.025 LONDON LN A 024.312.030 PICKWICK LN A 024.312.037 LINDEN CT	024.301.034	PICKWICK LN @ LINDEN CT	A
024.311.004 LONDON LN A 024.311.005 LONDON LN A 024.311.006 GREEN ST A 024.311.007 GREEN ST A 024.311.008 GREEN ST A 024.311.008 GREEN ST A 024.311.011 LONDON LN A 024.311.029 GREEN ST A 024.311.029 GREEN ST A 024.311.035 LONDON LN A 024.311.036 LONDON LN A 024.311.037 LONDON LN A 024.312.001 PICKWICK LN A 024.312.002 LONDON LN A 024.312.016 LONDON LN A 024.312.022 LONDON LN A 024.312.023 LONDON LN A 024.312.023 LONDON LN A 024.312.024 LONDON LN A 024.312.025 LONDON LN A 024.312.030 PICKWICK LN A 024.312.031 LONDON LN	024.311.002	LONDON LN	Α
024.311.005 LONDON LN A 024.311.006 GREEN ST A 024.311.008 GREEN ST A 024.311.008 GREEN ST A 024.311.011 LONDON LN A 024.311.012 LONDON LN A 024.311.029 GREEN ST A 024.311.035 LONDON LN A 024.311.036 LONDON LN A 024.311.036 LONDON LN A 024.311.037 LONDON LN A 024.312.002 LONDON LN A 024.312.002 LONDON LN A 024.312.002 LONDON LN A 024.312.020 LONDON LN A 024.312.021 LONDON LN A 024.312.022 LONDON LN A 024.312.023 LONDON LN A 024.312.026 LINDEN CT A 024.312.030 PICKWICK LN A 024.312.035 LONDON LN A 024.312.035 LONDON LN	024.311.003	LONDON LN	А
024.311.006 GREEN ST A 024.311.007 GREEN ST A 024.311.008 GREEN ST A 024.311.011 LONDON LN A 024.311.012 LONDON LN A 024.311.029 GREEN ST A 024.311.035 LONDON LN A 024.311.036 LONDON LN A 024.311.037 LONDON LN A 024.311.037 LONDON LN A 024.312.001 PICKWICK LN A 024.312.002 LONDON LN A 024.312.016 LONDON LN A 024.312.022 LONDON LN A 024.312.023 LONDON LN A 024.312.024 LONDON LN A 024.312.025 LONDON LN A 024.312.026 LINDEN CT A 024.312.030 PICKWICK LN A 024.312.031 LONDON LN A 024.312.032 LONDON LN A 024.312.033 LONDON LN	024.311.004	LONDON LN	A
024.311.007 GREEN ST A 024.311.008 GREEN ST A 024.311.011 LONDON LN A 024.311.029 GREEN ST A 024.311.029 GREEN ST A 024.311.035 LONDON LN A 024.311.035 LONDON LN A 024.311.036 LONDON LN A 024.311.037 LONDON LN A 024.312.001 PICKWICK LN A 024.312.002 LONDON LN A 024.312.001 PICKWICK LN A 024.312.002 LONDON LN A 024.312.002 LONDON LN A 024.312.002 LONDON LN A 024.312.023 LONDON LN A 024.312.024 LONDON LN A 024.312.025 LONDON LN A 024.312.030 PICKWICK LN A 024.312.031 LONDON LN A 024.312.032 LONDON LN A 024.321.033 LONDON LN	024.311.005	LONDON LN	Α
024.311.007 GREEN ST A 024.311.008 GREEN ST A 024.311.011 LONDON LN A 024.311.029 GREEN ST A 024.311.029 GREEN ST A 024.311.035 LONDON LN A 024.311.036 LONDON LN A 024.311.037 LONDON LN A 024.312.001 PICKWICK LN A 024.312.001 PICKWICK LN A 024.312.002 LONDON LN A 024.312.023 LONDON LN A 024.312.024 LONDON LN A 024.312.025 LONDON LN A 024.312.030 PICKWICK LN A 024.312.031 LONDON LN A 024.312.032 LONDON LN A 024.321.033 LONDON LN	024.311.006	GREEN ST	Α
024.311.008 GREEN ST A 024.311.011 LONDON LN A 024.311.022 LONDON LN A 024.311.035 LONDON LN A 024.311.035 LONDON LN A 024.311.035 LONDON LN A 024.311.036 LONDON LN A 024.311.037 LONDON LN A 024.312.001 PICKWICK LN A 024.312.002 LONDON LN A 024.312.016 LONDON LN A 024.312.022 LONDON LN A 024.312.023 LONDON LN A 024.312.024 LONDON LN A 024.312.025 LONDON LN A 024.312.026 LINDEN CT A 024.312.030 PICKWICK LN A 024.312.031 LONDON LN A 024.312.032 LONDON LN A 024.312.033 LONDON LN A 024.312.030 PICKWICK LN A 024.321.033 LONDON LN	024.311.007	GREEN ST	Α
024.311.011 LONDON LN A 024.311.012 LONDON LN A 024.311.029 GREEN ST A 024.311.035 LONDON LN A 024.311.036 LONDON LN A 024.311.036 LONDON LN A 024.311.037 LONDON LN A 024.312.001 PICKWICK LN A 024.312.002 LONDON LN A 024.312.016 LONDON LN A 024.312.018 LINDEN CT A 024.312.022 LONDON LN A 024.312.023 LONDON LN A 024.312.024 LONDON LN A 024.312.025 LONDON LN A 024.312.030 PICKWICK LN A 024.312.030 PICKWICK LN A 024.312.030 PICKWICK LN A 024.312.037 LINDEN CT A 024.312.037 LONDON LN A 024.321.003 LONDON LN A 024.321.003 LONDON LN <td></td> <td></td> <td></td>			
024.311.012 LONDON LN A 024.311.029 GREEN ST A 024.311.035 LONDON LN A 024.311.036 LONDON LN A 024.311.037 LONDON LN A 024.312.001 PICKWICK LN A 024.312.002 LONDON LN A 024.312.002 LONDON LN A 024.312.002 LONDON LN A 024.312.016 LONDON LN A 024.312.022 LONDON LN A 024.312.023 LONDON LN A 024.312.023 LONDON LN A 024.312.023 LONDON LN A 024.312.024 LONDON LN A 024.312.025 LONDON LN A 024.312.030 PICKWICK LN A 024.312.031 LONDON LN A 024.312.032 LONDON LN A 024.312.033 LONDON LN A 024.321.003 LONDON LN A 024.321.003 LONDON LN			
024.311.029 GREEN ST A 024.311.035 LONDON LN A 024.311.036 LONDON LN A 024.311.037 LONDON LN A 024.312.001 PICKWICK LN A 024.312.002 LONDON LN A 024.312.002 LONDON LN A 024.312.002 LONDON LN A 024.312.016 LONDON LN A 024.312.022 LONDON LN A 024.312.023 LONDON LN A 024.312.024 LONDON LN A 024.312.025 LONDON LN A 024.312.026 LINDEN CT A 024.312.030 PICKWICK LN A 024.312.030 PICKWICK LN A 024.312.037 LONDON LN A 024.312.037 LONDON LN A 024.321.037 LINDEN CT A 024.321.003 LONDON LN A 024.321.004 LONDON LN A 024.321.005 LONDON LN			
024.311.035 LONDON LN A 024.311.036 LONDON LN A 024.311.037 LONDON LN A 024.312.001 PICKWICK LN A 024.312.002 LONDON LN A 024.312.016 LONDON LN A 024.312.016 LONDON LN A 024.312.022 LONDON LN A 024.312.023 LONDON LN A 024.312.024 LONDON LN A 024.312.025 LONDON LN A 024.312.026 LINDEN CT A 024.312.029 LONDON LN A 024.312.030 PICKWICK LN A 024.312.030 PICKWICK LN A 024.312.030 PICKWICK LN A 024.312.037 LINDEN CT A 024.312.037 LINDEN CT A 024.321.033 LONDON LN A 024.321.005 LONDON LN A 024.321.005 LONDON LN A 024.321.005 LONDON LN <td></td> <td></td> <td></td>			
024.311.036 LONDON LN A 024.311.037 LONDON LN A 024.312.001 PICKWICK LN A 024.312.002 LONDON LN A 024.312.016 LONDON LN A 024.312.016 LONDON LN A 024.312.022 LONDON LN A 024.312.023 LONDON LN A 024.312.023 LONDON LN A 024.312.024 LONDON LN A 024.312.025 LONDON LN A 024.312.026 LINDEN CT A 024.312.029 LONDON LN A 024.312.030 PICKWICK LN A 024.312.031 LONDON LN A 024.312.035 LONDON LN A 024.312.037 LINDEN CT A 024.312.037 LINDEN CT A 024.321.003 LONDON LN A 024.321.004 LONDON LN A 024.321.005 LONDON LN A 024.321.005 LONDON LN			
024.311.037 LONDON LN A 024.312.001 PICKWICK LN A 024.312.002 LONDON LN A 024.312.016 LONDON LN A 024.312.018 LINDEN CT A 024.312.022 LONDON LN A 024.312.023 LONDON LN A 024.312.023 LONDON LN A 024.312.026 LINDEN CT A 024.312.026 LINDEN CT A 024.312.029 LONDON LN A 024.312.030 PICKWICK LN A 024.312.031 LONDON LN A 024.312.032 LONDON LN A 024.312.033 LONDON LN A 024.321.030 LONDON LN A 024.321.003 LONDON LN A 024.321.004 LONDON LN A 024.321.005 LONDON LN A 024.321.004 LONDON LN A 024.321.005 LONDON LN A 024.321.025 GLEASON ST			
024.312.001 PICKWICK LN A 024.312.002 LONDON LN A 024.312.016 LONDON LN A 024.312.016 LINDEN CT A 024.312.022 LONDON LN A 024.312.023 LONDON LN A 024.312.023 LONDON LN A 024.312.026 LINDEN CT A 024.312.029 LONDON LN A 024.312.030 PICKWICK LN A 024.312.030 PICKWICK LN A 024.312.030 PICKWICK LN A 024.312.030 DICNDON LN A 024.312.037 LINDEN CT A 024.312.037 LINDEN CT A 024.321.003 LONDON LN A 024.321.004 LONDON LN A 024.321.005 LONDON LN A 024.321.006 LONDON LN A 024.321.019 LONDON LN A 024.321.025 GLEASON ST A 024.321.033 GREEN ST </td <td></td> <td></td> <td></td>			
024.312.002 LONDON LN A 024.312.016 LONDON LN A 024.312.018 LINDEN CT A 024.312.022 LONDON LN A 024.312.023 LONDON LN A 024.312.023 LONDON LN A 024.312.023 LONDON LN A 024.312.023 LONDON LN A 024.312.029 LONDON LN A 024.312.030 PICKWICK LN A 024.312.030 PICKWICK LN A 024.312.034 LONDON LN A 024.312.035 LONDON LN A 024.312.037 LINDEN CT A 024.321.003 LONDON LN A 024.321.003 LONDON LN A 024.321.004 LONDON LN A 024.321.005 LONDON LN A 024.321.006 LONDON LN A 024.321.010 GREEN ST A 024.321.024 LONDON LN A 024.321.025 GLEASON ST			
024.312.016 LONDON LN A 024.312.018 LINDEN CT A 024.312.022 LONDON LN A 024.312.023 LONDON LN A 024.312.026 LINDEN CT A 024.312.026 LINDEN CT A 024.312.029 LONDON LN A 024.312.030 PICKWICK LN A 024.312.031 LONDON LN A 024.312.032 LONDON LN A 024.312.034 LONDON LN A 024.312.035 LONDON LN A 024.312.037 LINDEN CT A 024.321.003 LONDON LN A 024.321.003 LONDON LN A 024.321.004 LONDON LN A 024.321.005 LONDON LN A 024.321.006 LONDON LN A 024.321.010 GREEN ST A 024.321.025 GLEASON ST A 024.321.026 FINNEY RD A 024.321.031 GREEN ST			
024.312.018 LINDEN CT A 024.312.022 LONDON LN A 024.312.023 LONDON LN A 024.312.026 LINDEN CT A 024.312.029 LONDON LN A 024.312.030 PICKWICK LN A 024.312.031 LONDON LN A 024.312.032 LONDON LN A 024.312.033 DIONDON LN A 024.312.034 LONDON LN A 024.312.035 LONDON LN A 024.312.037 LINDEN CT A 024.321.003 LONDON LN A 024.321.004 LONDON LN A 024.321.005 LONDON LN A 024.321.006 LONDON LN A 024.321.010 GREEN ST A 024.321.024 LONDON LN A 024.321.025 GLEASON ST A 024.321.032 GREEN ST A 024.321.033 GREEN ST A 024.321.034 GREEN ST			
024.312.022 LONDON LN A 024.312.023 LONDON LN A 024.312.026 LINDEN CT A 024.312.029 LONDON LN A 024.312.030 PICKWICK LN A 024.312.031 LONDON LN A 024.312.032 LONDON LN A 024.312.034 LONDON LN A 024.312.035 LONDON LN A 024.312.037 LINDEN CT A 024.312.037 LINDEN CT A 024.321.003 LONDON LN A 024.321.004 LONDON LN A 024.321.005 LONDON LN A 024.321.006 LONDON LN A 024.321.010 GREEN ST A 024.321.024 LONDON LN A 024.321.025 GLEASON ST A 024.321.026 FINNEY RD A 024.321.032 GREEN ST A 024.321.033 GREEN ST A 024.321.034 GREEN ST			
024.312.023 LONDON LN A 024.312.026 LINDEN CT A 024.312.029 LONDON LN A 024.312.030 PICKWICK LN A 024.312.031 LONDON LN A 024.312.032 LONDON LN A 024.312.034 LONDON LN A 024.312.035 LONDON LN A 024.312.037 LINDEN CT A 024.321.003 LONDON LN A 024.321.003 LONDON LN A 024.321.004 LONDON LN A 024.321.005 LONDON LN A 024.321.006 LONDON LN A 024.321.006 LONDON LN A 024.321.010 GREEN ST A 024.321.024 LONDON LN A 024.321.025 GLEASON ST A 024.321.032 GREEN ST A 024.321.033 GREEN ST A 024.321.034 GREEN ST A 024.321.037 GLEASON ST A			
024.312.026 LINDEN CT A 024.312.029 LONDON LN A 024.312.030 PICKWICK LN A 024.312.034 LONDON LN A 024.312.035 LONDON LN A 024.312.037 LINDEN CT A 024.312.037 LINDEN CT A 024.321.003 LONDON LN A 024.321.004 LONDON LN A 024.321.005 LONDON LN A 024.321.006 LONDON LN A 024.321.006 LONDON LN A 024.321.010 GREEN ST A 024.321.024 LONDON LN A 024.321.025 GLEASON ST A 024.321.026 FINNEY RD A 024.321.033 GREEN ST A 024.321.034 GREEN ST A 024.321.039 GLEASON ST A 024.321.037 GLEASON ST A 024.321.039 GLEASON ST A 024.331.005 RICHARD AVE			
024.312.029 LONDON LN A 024.312.030 PICKWICK LN A 024.312.034 LONDON LN A 024.312.035 LONDON LN A 024.312.037 LINDEN CT A 024.312.003 LONDON LN A 024.321.003 LONDON LN A 024.321.004 LONDON LN A 024.321.005 LONDON LN A 024.321.006 LONDON LN A 024.321.006 LONDON LN A 024.321.006 LONDON LN A 024.321.006 LONDON LN A 024.321.010 GREEN ST A 024.321.024 LONDON LN A 024.321.025 GLEASON ST A 024.321.026 FINNEY RD A 024.321.033 GREEN ST A 024.321.034 GREEN ST A 024.321.039 GLEASON ST A 024.321.039 GLEASON ST A 024.321.039 GLEASON ST			
024.312.030 PICKWICK LN A 024.312.034 LONDON LN A 024.312.035 LONDON LN A 024.312.037 LINDEN CT A 024.321.003 LONDON LN A 024.321.003 LONDON LN A 024.321.004 LONDON LN A 024.321.005 LONDON LN A 024.321.006 LONDON LN A 024.321.006 LONDON LN A 024.321.006 LONDON LN A 024.321.010 GREEN ST A 024.321.026 GREEN ST A 024.321.025 GLEASON ST A 024.321.032 GREEN ST A 024.321.033 GREEN ST A 024.321.033 GREEN ST A 024.321.039 GLEASON ST @ LONDON LN A 024.321.037 GLEASON ST @ LONDON LN A 024.321.039 GLEASON ST @ A A 024.331.005 RICHARD AVE A 024.331.009			
024.312.034 LONDON LN A 024.312.035 LONDON LN A 024.312.037 LINDEN CT A 024.321.003 LONDON LN A 024.321.004 LONDON LN A 024.321.005 LONDON LN A 024.321.006 LONDON LN A 024.321.006 LONDON LN A 024.321.006 LONDON LN A 024.321.010 GREEN ST A 024.321.026 LONDON LN A 024.321.024 LONDON LN A 024.321.025 GLEASON ST A 024.321.026 FINNEY RD A 024.321.031 GREEN ST A 024.321.032 GREEN ST A 024.321.033 GREEN ST A 024.321.034 GREEN ST A 024.321.037 GLEASON ST A 024.321.039 GLEASON ST A 024.331.005 RICHARD AVE A 024.331.009 BURTON DR			
024.312.035 LONDON LN A 024.312.037 LINDEN CT A 024.321.003 LONDON LN A 024.321.004 LONDON LN A 024.321.005 LONDON LN A 024.321.006 LONDON LN A 024.321.006 LONDON LN A 024.321.010 GREEN ST A 024.321.026 LONDON LN A 024.321.024 LONDON LN A 024.321.025 GLEASON ST A 024.321.026 FINNEY RD A 024.321.032 GREEN ST A 024.321.033 GREEN ST A 024.321.034 GREEN ST A 024.321.037 GLEASON ST A 024.321.037 GLEASON ST A 024.321.039 GLEASON ST A 024.331.005 RICHARD AVE A 024.331.009 BURTON DR A 024.331.011 BRADFORD RD A			
024.312.037 LINDEN CT A 024.321.003 LONDON LN A 024.321.004 LONDON LN A 024.321.005 LONDON LN A 024.321.006 LONDON LN A 024.321.006 LONDON LN A 024.321.006 LONDON LN A 024.321.010 GREEN ST A 024.321.024 LONDON LN A 024.321.025 GLEASON ST A 024.321.026 FINNEY RD A 024.321.032 GREEN ST A 024.321.033 GREEN ST A 024.321.034 GREEN ST A 024.321.034 GREEN ST A 024.321.037 GLEASON ST A 024.321.039 GLEASON ST A 024.321.039 GLEASON ST A 024.331.005 RICHARD AVE A 024.331.009 BURTON DR A 024.331.011 BRADFORD RD A			
024.321.003 LONDON LN A 024.321.004 LONDON LN A 024.321.005 LONDON LN A 024.321.006 LONDON LN A 024.321.010 GREEN ST A 024.321.019 LONDON LN A 024.321.024 LONDON LN A 024.321.025 GLEASON ST A 024.321.026 FINNEY RD A 024.321.032 GREEN ST A 024.321.032 GREEN ST A 024.321.033 GREEN ST A 024.321.034 GREEN ST A 024.321.037 GLEASON ST A 024.321.039 GLEASON ST A 024.321.039 GLEASON ST A 024.321.037 GLEASON ST A 024.321.039 GLEASON ST A 024.331.005 RICHARD AVE A 024.331.009 BURTON DR A 024.331.011 BRADFORD RD A			
024.321.004 LONDON LN A 024.321.005 LONDON LN A 024.321.006 LONDON LN A 024.321.010 GREEN ST A 024.321.019 LONDON LN A 024.321.024 LONDON LN A 024.321.025 GLEASON ST A 024.321.026 FINNEY RD A 024.321.032 GREEN ST A 024.321.032 GREEN ST A 024.321.033 GREEN ST A 024.321.034 GREEN ST A 024.321.037 GLEASON ST A 024.321.037 GLEASON ST A 024.321.039 GLEASON ST A 024.321.031 BRADFORD ND A			
024.321.005 LONDON LN A 024.321.006 LONDON LN A 024.321.010 GREEN ST A 024.321.019 LONDON LN A 024.321.024 LONDON LN A 024.321.025 GLEASON ST A 024.321.026 FINNEY RD A 024.321.032 GREEN ST A 024.321.032 GREEN ST A 024.321.032 GREEN ST A 024.321.033 GREEN ST A 024.321.034 GREEN ST A 024.321.037 GLEASON ST A 024.321.037 GLEASON ST A 024.321.039 GLEASON ST A 024.321.039 GLEASON ST @ LONDON LN A 024.331.005 RICHARD AVE A 024.331.009 BURTON DR A 024.331.011 BRADFORD RD A			
024.321.006 LONDON LN A 024.321.010 GREEN ST A 024.321.019 LONDON LN A 024.321.024 LONDON LN A 024.321.025 GLEASON ST A 024.321.026 FINNEY RD A 024.321.032 GREEN ST A 024.321.032 GREEN ST A 024.321.032 GREEN ST A 024.321.032 GREEN ST A 024.321.033 GREEN ST A 024.321.039 GLEASON ST A 024.321.037 GLEASON ST @ LONDON LN A 024.321.039 GLEASON ST @ LONDON LN A 024.331.005 RICHARD AVE A 024.331.009 BURTON DR A 024.331.011 BRADFORD RD A			A
024.321.010 GREEN ST A 024.321.019 LONDON LN A 024.321.024 LONDON LN A 024.321.025 GLEASON ST A 024.321.026 FINNEY RD A 024.321.032 GREEN ST A 024.321.033 GREEN ST A 024.321.033 GREEN ST A 024.321.033 GREEN ST A 024.321.033 GREEN ST A 024.321.034 GREEN ST A 024.321.037 GLEASON ST A 024.321.039 GLEASON ST @ LONDON LN A 024.321.039 GLEASON ST @ LONDON LN A 024.331.005 RICHARD AVE A 024.331.009 BURTON DR A 024.331.011 BRADFORD RD A		LONDON LN	A
024.321.019 LONDON LN A 024.321.024 LONDON LN A 024.321.025 GLEASON ST A 024.321.026 FINNEY RD A 024.321.032 GREEN ST A 024.321.033 GREEN ST A 024.321.034 GREEN ST A 024.321.037 GLEASON ST A 024.321.039 GLEASON ST @ LONDON LN A 024.331.005 RICHARD AVE A 024.331.009 BURTON DR A 024.331.011 BRADFORD RD A	024.321.006	LONDON LN	A
024.321.024 LONDON LN A 024.321.025 GLEASON ST A 024.321.026 FINNEY RD A 024.321.032 GREEN ST A 024.321.033 GREEN ST A 024.321.034 GREEN ST A 024.321.037 GLEASON ST A 024.321.037 GLEASON ST A 024.321.039 GLEASON ST @ LONDON LN A 024.331.005 RICHARD AVE A 024.331.009 BURTON DR A	024.321.010	GREEN ST	A
024.321.025 GLEASON ST A 024.321.026 FINNEY RD A 024.321.032 GREEN ST A 024.321.033 GREEN ST A 024.321.034 GREEN ST A 024.321.037 GLEASON ST A 024.321.039 GLEASON ST @ LONDON LN A 024.331.005 RICHARD AVE A 024.331.011 BRADFORD RD A	024.321.019	LONDON LN	A
024.321.026 FINNEY RD A 024.321.032 GREEN ST A 024.321.033 GREEN ST A 024.321.034 GREEN ST A 024.321.037 GLEASON ST A 024.321.039 GLEASON ST @ LONDON LN A 024.331.005 RICHARD AVE A 024.331.011 BRADFORD RD A	024.321.024	LONDON LN	А
024.321.032 GREEN ST A 024.321.033 GREEN ST A 024.321.034 GREEN ST A 024.321.037 GLEASON ST A 024.321.039 GLEASON ST @ LONDON LN A 024.331.005 RICHARD AVE A 024.331.009 BURTON DR A 024.331.011 BRADFORD RD A	024.321.025	GLEASON ST	А
024.321.033 GREEN ST A 024.321.034 GREEN ST A 024.321.037 GLEASON ST A 024.321.039 GLEASON ST @ LONDON LN A 024.331.005 RICHARD AVE A 024.331.009 BURTON DR A 024.331.011 BRADFORD RD A	024.321.026	FINNEY RD	A
024.321.034 GREEN ST A 024.321.037 GLEASON ST A 024.321.039 GLEASON ST @ LONDON LN A 024.331.005 RICHARD AVE A 024.331.009 BURTON DR A 024.331.011 BRADFORD RD A	024.321.032	GREEN ST	А
024.321.037 GLEASON ST A 024.321.039 GLEASON ST @ LONDON LN A 024.331.005 RICHARD AVE A 024.331.009 BURTON DR A 024.331.011 BRADFORD RD A	024.321.033	GREEN ST	А
024.321.039 GLEASON ST @ LONDON LN A 024.331.005 RICHARD AVE A 024.331.009 BURTON DR A 024.331.011 BRADFORD RD A	024.321.034	GREEN ST	Α
024.331.005 RICHARD AVE A 024.331.009 BURTON DR A 024.331.011 BRADFORD RD A	024.321.037	GLEASON ST	А
024.331.009 BURTON DR A 024.331.011 BRADFORD RD A	024.321.039	GLEASON ST @ LONDON LN	Α
024.331.011 BRADFORD RD A	024.331.005	RICHARD AVE	A
024.331.011 BRADFORD RD A			A
			A
1024.331.01/ I BRADFORD RD I A	024.331.017	BRADFORD RD	Α
024.331.019 BRADFORD RD A			
024.331.023 BURTON DR A			

024.331.024 024.331.025 024.331.026 024.332.011 024.332.013 024.332.015	BURTON DR BURTON DR BURTON DR BURTON DR BURTON DR	A A A
024.331.026 024.332.011 024.332.013	BURTON DR BURTON DR	A
024.332.011 024.332.013	BURTON DR	
024.332.013		^
		A
024.332.015	DORION DR	А
	BURTON DR	А
024.332.019	BURTON DR	Α
024.332.024	BURTON DR	Α
024.332.026	BURTON DR	Α
024.341.025	BURTON DR	A
024.341.029	BURTON DR	A
024.341.033	ELLIS AVE	A
024.341.034	ELLIS AVE	A
024.342.010	BURTON DR	A
024.342.017	BURTON DR	A
024.342.022	BURTON DR	A
024.342.023	BURTON DR	A
024.352.005	RICHARD AVE	A
024.352.005	RICHARD AVE	A
024.352.008	RICHARD AVE	A
024.352.013		A
024.353.009	RICHARD AVE	A
024.353.010	NORTON LN	A
024.353.014	NORTON LN	A
024.353.022	NORTON LN	A
024.353.023	RICHARD AVE	A
024.353.029	NORTON LN	A
024.353.030	RICHARD AVE	A
024.353.031	NORTON LN	A
024.353.041	RICHARD AVE	A
024.354.002	BRADFORD RD	A
024.354.006	BRADFORD RD	A
024.354.012	BRADFORD RD	A
024.354.013	BRADFORD	A
024.354.014	ELLIS AVE	A
024.354.015	ELLIS AVE	A
024.354.016	ELLIS AVE	A
024.354.019	BRADFORD RD	A
024.354.020	ELLIS AVE	A
024.354.021	BRADFORD RD	A
024.354.022	ELLIS AVE	A
024.354.023	ELLIS AVE	A
024.361.016	PINERIDGE DR	А
024.361.021	NORTON LN	А
024.361.025	NORTON LN	А
024.361.027	NORTON LN	А
024.361.028	NORTON LN	А

024.361.029	NORTON LN	A
024.361.030	PINERIDGE DR	A
024.361.031	ELLIS AVE @ PINERIDGE	A
024.361.033	1245 PINERIDGE DR	Α
024.362.020	PINERIDGE DR	A
024.371.004	PINERIDGE DR	Α
024.371.006	SPENCER ST	Α
024.371.009	PINERIDGE DR	A
024.371.020	SPENCER ST	A
024.371.022	SPENCER ST	A
024.371.024	PINERIDGE DR	В
024.371.035	BRADFORD RD	Α
024.372.005	PINERIDGE DR	A
024.372.008	PINERIDGE DR	А
024.372.010	NORTON LN	A
024.372.013	PINERIDGE DR	A
024.372.015	PINERIDGE DR @ NORTON	A
024.372.016	NORTON LN	A
024.372.017	NORTON LN	A
024.381.008	BRADFORD RD	A
024.382.002	BRADFORD CIR	A
024.382.003	BRADFORD CIR	A
024.382.014	BRADFORD	A
024.382.019	BRADFORD CIR	A
024.383.009	BRADFORD RD	A
024.383.011	PRESTON ST @ BRADFORD	A
024.383.014	BRADFORD CIR	A
024.383.015	BRADFORD CIR	A

Total Parcels 1813

CAMBRIA COMMUNITY SERVICES DISTRICT

DIRECTORS: JIM BAHRINGER, President GAIL ROBINETTE, Vice President MURIL N. CLIFT MICHAEL THOMPSON AMANDA RICE



OFFICERS: JEROME D. GRUBER, General Manager JUSTINE J. HARRIS, Interim District Clerk TIMOTHY J. CARMEL, District Counsel

1316 Tamsen Street, Suite 201 • P.O. Box 65 • Cambria CA 93428 Telephone (805) 927-6223 • Facsimile (805) 927-5584 **2014** FIRE HAZARD FUEL REDUCTION PROGRAM

SCHEDULE

- 5/22/2014 Declaration of Public Nuisance
- 5/22/2014 Notices sent to lot owners Lot cutting starts
- 5/28/2014 Advertise FHFRP Contract
- 6/13/2014 RFP Deadline To Be Submitted by 4PM to CCSD Admin Office Lot Inspections Start
- 6/27/2014 Award Contract
- 7/15/2014 Abatement Deadline Final Inspections
- 7/24/2014 CCSD Contract List for Abatement Completed Submit Contract List to Clerk for Board Packet
- 7/24/2014 CCSD Public Hearing/Contract List for Abatement Considered by Board for Approval
- 7/25/2014 CCSD Contractor Starts Lot Clearing
- 9/19/2014 CCSD Contractor Deadline Final Inspections

CAMBRIA COMMUNITY SERVICES DISTRICT

DIRECTORS: JIM BAHRINGER, President GAIL ROBINETTE, Vice President MURIL N. CLIFT MICHAEL THOMPSON AMANDA RICE



OFFICERS: JEROME D. GRUBER, General Manager JUSTINE J. HARRIS, Interim District Clerk TIMOTHY J. CARMEL, District Counsel

1316 Tamsen Street, Suite 201 • P.O. Box 65 • Cambria CA 93428 Telephone (805) 927-6223 • Facsimile (805) 927-5584

May 22, 2014

APN: <<INSERT APN>>

Owner Name Mailing Address City, State, Zip Code

Dear Property Owner:

NOTICE TO DESTROY WEEDS AND/OR DEBRIS

Per California Health & Safety Code Section 14875 et seq. CCSD Resolution 13-2014

Notice is hereby given that on the 22 day of May, 2014 the Cambria Community Services District ("CCSD") Board of Directors passed Resolution 13-2014 declaring that noxious, dangerous, seasonal and/or recurring weeds were growing upon or in front of your property, and more particularly described in said Resolution and that the same constitute a public nuisance which must be abated by the removal of said noxious, dangerous, seasonal and/or recurring weeds, otherwise they will be removed and the nuisance abated by the CCSD Fire Department authorities, in which case the cost of such removal shall be assessed upon the lots and lands from which or in front of which such weeds are removed and such cost will constitute a lien upon such lots or lands until paid. Reference is hereby made to said Resolution further particulars.

All property owners having any objections to the proposed removal of such weeds are hereby notified to attend a meeting of the Board of Directors of Cambria Community Services District, to be held **July 24,2014, 12:30 PM**, Veterans Memorial Building, Cambria, when their objections will be heard and given due consideration.

Dated this 22th day of May, 2014

See Guidelines on reverse side of notice to help you comply.

This annual requirement is an effort to reduce the fire hazard caused by the accumulation of combustible materials on vacant parcels. Keep in mind that the forest helps define Cambria and it is important that we reduce the fire hazard without destroying its ability to regenerate. <u>Make every effort to protect seedlings, young native trees</u> and bushes by marking them prior to cutting. Property owners are required to clear all combustible vegetation and/or debris from their property by the July 15, 2014 deadline.

The following are guidelines to help you comply:

- **§** Remove combustible construction materials, and trash from the property.
- **§** Trim weeds and annual grasses to 4 inches in height. Avoid exposing bare soil or creating a situation that would encourage erosion.

- § All down and dead trees, tree rounds, or limbs within 30 feet of any structure must be removed. Tree stumps fallen over shall be cut and retain no more than six feet of the log within this 30 foot zone.
- § All down trees beyond 30 feet from any structure 12 inches in diameter or greater may remain on the parcel. However the entire trunk must be completely on the ground. Materials less than 12 inches in diameter shall be cut and removed from the property.
- **§** Remove ladder vegetation from under trees and shrubs, maintaining 6 feet of vertical clearance for trees greater than 20 feet in height,
- § All Scotch/Irish or other broom type plants, Pampas grass, Jubata grass and (Crocosmia) also know as Fire Weed shall be removed. Isolated specimens may be left with greater than ten feet (10) separation and all dead material is removed.
- § Please refer to the informational flyer available on-line for additional clearance information at <u>www.cambriacsd.org</u>.

The owner of record at the time of notification is responsible for clearance of the parcel. Lot owners having clearance done by local contractors will need to work closely with their contractor to insure your parcel gets inspected by the CCSD Fire Department. Those parcels not in compliance by the August 1, 2014 deadline will be placed on a list to be abated by the CCSD's contractor. Cost for abatement for each parcel includes the contractor's charge for services, plus a \$200.00 administrative charge. The CCSD is not responsible for the contractor's charges.

If you have property that no longer requires abatement, (e.g., a parcel that has been developed or merged with an improved property,) please call (805) 927-6240 and we will remove the parcel number from our list.

Your cooperation is greatly appreciated. Thank you for doing your part to keep Cambria a fire-safe community with a healthy urban forest.

CAMBRIA COMMUNITY SERVICES DISTRICT

TO: Board of Directors

AGENDA NO. 9.C.

FROM: Jerry Gruber, General Manager David Hirsch, Assistant District Counsel

Meeting Date: May 22, 2014	Subject:	Continued Discussion and Consideration of Time Extension for Higuera Commons, LLC Intent to Serve Letter (formerly owned by Pacific Western Bank) (APNs: 024-191-013, 024-191-062, and 024-191-063)

RECOMMENDATIONS:

Staff recommends that the Board of Directors ("Board") continue its consideration of an application for a time extension for the Intent to Serve Letter for 12 Multifamily EDUs for Higuera Commons, LLC (formerly owned by Pacific Western Bank).

FISCAL IMPACT:

Time extensions for Intent to Serve Letters are subject to payment of fees in accordance with the Cambria Community Services District's (CCSD) Fee Schedule and applicants are required to pay a \$400 deposit to cover the actual cost. A deposit is currently on file for this property. At the time of the connection, the applicant will be subject to payment of the connection fees.

DISCUSSION:

At its April 24, 2014 meeting an agenda item was presented to the Board relating to its continued discussion and consideration of the Intent to Serve Letter for Higuera Commons, LLC. To briefly recap the Board's recent consideration of this item, at its March 27, 2014 meeting the Board of Directors considered the request to grant a one year time extension for Intent to Serve Letter for 12 Multifamily EDUs for an application that originally had been filed by Pacific Western Bank. The property now has a new owner, Higuera Commons, LLC. Representatives of the new owners also addressed the Board at the March meeting.

In March the Board, by a 3 to 2 vote, granted a 60 day extension, but also requested that the item be brought back to the April Board meeting for further consideration and indicated that the Intent to Serve Letter could possibly be extended, but that it should not be allowed to connect at this time due to the Stage 3 Water Shortage Emergency. As noted in the April staff report, Section 8.04.080(E)(1) provides that an "...intent to serve letter does not constitute a binding commitment to serve water or provide sewer service and such letters may be revoked or suspended by the district at any time." Accordingly, in April staff recommended the following conditions be imposed on the extension of the Intent to Serve Letter:

- 1. Immediate suspension of the Intent to Serve Letter until such time that the Board authorizes the project to proceed, and subject to further time extensions at the discretion of the Board.
- 2. Elimination of the single family detached units from the project and provide that the project must consist solely of multifamily units.
- 3. Merger of the new parcel ((APN 024-191-013; Lot 30 in Block 137 of Cambria Pines Manor Unit #6, Map recorded July 2, 1930 in Book 5, Page 15 of Maps) into the adjacent parcel.
- 4. Require two (2) of the twelve (12) units be designated as Affordable Housing units.

At the April Board meeting the Board discussed the possibility of suspending the Intent to Serve Letter, but allowing the applicant to have a period of time to process their project (i.e. one year or 18 months) after being allowed to proceed, and also providing that the project would be conditioned so that it would not be eligible for any further extensions of time. In addition, Board members had a number of questions regarding the intention of the applicant to proceed with the County at this time, whether they were in the process of working with an architect on a design, and related matters. No representative of the applicant, however, was in attendance at the April Board meeting to answer the questions that were raised. Since the May 22, 2014 Board of Directors meeting was still within the 60 day extension granted by the Board in March, the item was tabled and direction was given to bring it back at the May meeting, so the applicant or their representatives could be at the meeting to respond to the Board's questions. Also attached for the Board's reference is a letter from Randy Alonzo, as Agent for the Owner, with an update regarding the project.

Attachments: Letter from Randy Alonzo, with related attachments

BOARD ACTION:	Date	Approved:	Denied: _			
UNANIMOUS:	BAHRINGER	ROBINETTE	THOMPSON	_CLIFT	_RICE	



ENTITLEMENT | FINANCE | DEVELOPMENT

3480 S. Higuera Street, Suite 130 San Luis Obispo, CA 93401 (O) 805-540-3330 info@pbcompanies.co

Cambria Community Services District 1316 Tamsen Street, Suite 201 Cambria, CA 93428 Attention: Jerry Gruber

We are writing this correspondence on behalf of Higuera Commons, a California LLC who is the new owner of parcels 024-191-013 and 024-191-062 and 024-191-063 on Arliss Drive, Londonderry Drive and Green Street. These parcels received approval for water and sewer capacity for 16 EDUs on December 9, 2008. The previous owner/developer of the property proceeded to acquire the necessary extensions through the CCSD while developing their plans. Higuera Commons, LLC purchased the property in March 2014 and provided a copy of the Grant Deed as evidence of actual change in ownership as requested by the Conditional Approval of Assignment from the CCSD dated March 21, 2014. Additionally, Higuera Commons, LLC has revised the development plan to include only Multi-Family residential units to be consistent with the original Intent to Provide Water and Sewer Service.

Higuera Commons, LLC does not expect to receive water and sewer service until available water is obtained by the CCSD.

These 12 Multi-Family residential units are being designed to incorporate a myriad of water conserving features including rainwater catchment systems, grey water treatment systems and native plants and trees with no irrigation system in addition to low-flow fixtures throughout the home.

They are also being carefully conceived to be affordable by design for work force housing as well as satisfy the San Luis Obispo County Affordable Housing requirements.

Please review the attached documents and let us know if you have any additional questions for us at this time.

Sincerely, Blonzo

Randy Alonzo Agent for the Owner

Encl:

Intent to Provide Water and Service 12-9-08, Conditional Approval of Assignment 4-21-14, Grant Deed 3-25-14, 12 MFR Site Plan and Design Inspiration 4-15-14

\\PBS1\PBfiles\Arliss-Green\City Correspondence\CCSD-4-22-14.docx

December 9, 2008 (Supercedes letter dated September 1, 2005)

San Luis Trust Bank

Subject:

DIRECTORS:

Joan Coblu President

Gregory Sanders Vice President

Potes Chaldecon Director

Ilan Funko-Biln Director

Musil Clift Director

OFFICERS:

Tammy Rudock General Manager

Arther R. Montandon District Counsel

Kathy Choate District Clerk INTENT TO PROVIDE WATER AND SEWER SERVICE for 16-unit MULTI-FAMILY RESIDENTIAL Project under the Water Conservation and Retrofit Program Lots 17-22,25-29,31 (9) & 40-42 of ASSESSOR'S PARCEL # 024.191.060 *Note - New parcel number to be assigned by SLO County*

Pursuant to provisions of District Code Chapter 4.20 the above referenced parcel has been approved for a water and sewer capacity allocation in the amount of Sixteen Equivalent Dwelling Units (16 EDUs), for your Multi-Family Residential Project. On that basis, this letter serves as notification of this District's present intention to provide water and sewer service to the above referenced lots which are currently part of Assessor's Parcel Number 024.191.060.

This is also to inform you that the District's issuance to you of this "Intent to Serve" letter and subsequent issuance to you of water and sewer connection permits shall be subject to current and future rules, regulations, resolutions and ordinances of the Cambria Community Services District. This "Intent to Serve" letter may be revoked as a result of conditions imposed upon the District by a court or governmental agency of higher authority, or by a change in availability of resources, or by a change in ordinances, resolutions, rules or regulations adopted by the Board of Directors for the protection of the health, safety and welfare of the District. The Board of Directors of the District reserves the right to revoke this "Intent to Serve" letter at any time.

Consistent with the above limitations, the District requires that the applicant comply with CCSD Code Title 4 Chapter 4.20. Specific attention should be paid to Section 4.20.030 which requires certain actions to be completed within strict time limits. Under a December 2002 ruling by the California Coastal Commission, new projects in Cambria must provide written evidence that "no net increase" in (community) water use shall occur as a result of your project. Your projected water use must be completely offset through the retrofit of existing water fixtures within the Cambria Community Services District.

Please be advised that the CCSD also requires water-conserving plumbing in all newly constructed residential and commercial buildings. A copy of these requirements is attached for your information and should be forwarded to your architect or contractor.

Subject to earlier revocation for the reasons stated above, this "Intent to Serve" letter is valid for 5 years from date of issue. Application for extension shall be subject to a non-

refundable fee and must be submitted to the District office 30 days prior to expiration. The General Manager has full discretion to approve or disapprove the requested extension, and if granted it shall be subject to any conditions which may be imposed.

During the period that this "Intent to Serve" letter is valid (see date below), you must obtain water and sewer permits for the project by submitting signed application forms, and an approved County Building Permit, together with payment of water and sewer connection fees. A water & sewer connection permit will then be issued to you. Failure to complete any of the requirements of this "Intent to Serve" letter within the proscribed time restraints may result in revocation of this "Intent to Serve" letter, forfeiture of fees and your project will be returned to the waiting list.

If you have any questions concerning this matter, please call this office for assistance.

Sincerely, CAMBRIA COMMUNITY SERVICES DISTRICT

Tammy A. Rudock General Manager

P	LEASE NOTE THESE IMPORTANT DEADLINES: (Must be done NO LA)	(ER THAN:)
٠	Submit Retrofit "In Lieu" Fee (\$51,700)	MET
٠	 Apply to San Luis Obispo County Planning Dept. for Allocation County will need a copy of this "Intent" letter to process your building permit. Please be sure to provide a copy to your builder if he/she will be handling your permit process 	TBD
٠	Apply to District for "Intent Letter" extension (if needed)	10/25/013
٠	Submit County Building Permit to District before "Intent Letter" expires	11/25/013

MAR. 24. 2014 1:46PM

CAMBRIA COMMUNITY SERVICES DIST.

NO. 0674 P. 1

CAMBRIA COMMUNITY SERVICES DISTRICT

DIRECTORS: JIM BAHRINGER, President GAIL ROBINETTE, Vice President MURIL N. CLIFT MICHAEL THOMPSON AMANDA RICE



OFFICERS: JEROME D. GRUBER, General Manager JUSTINE J. HARRIS, Interim District Clerk TIMOTHY J. CARMEL, District Courset

1316 Tamsen Street, Suite 201 • P.O. Box 66 • Cambria CA 93428 Telephone (805) 927-6223 • Facsimile (805) 927-5584

March 21, 2014

Pacific Western Bank 1322 Madonna Rd. San Luis Obispo, CA 93405

RE: CONDITIONAL APPROVAL OF ASSIGNMENT Escrow #: 4005-4581067

APN: 024,191.062 MFR Intent Letter 12 EDUs 024,191.063 SFR WL # 654

The Cambria Community Services District has received your application to assign your

(X) Water & Sewer Waiting List Position # 654

(X) Intent to Serve Letter

) Water & Sewer Connection Permit

) Grandfather Water Service

For the above-referenced parcel.

YOU ARE HEREBY NOTIFIED that your application is <u>CONDITIONALLY APPROVED</u> subject to actual change of ownership of the property within one hundred and eighty (180) days of the above date.

In order to complete this assignment and to insure that your position is officially assigned to the new owner on our records, evidence of actual change of ownership (i.e. copy of the recorded grant deed) must be submitted to this office. In the event that the property does not change ownership within 180 days, or the person(s) indicated on the application changes, this conditional approval is null and void and a new application will be required.

Sincerely,

Monique Madrid Administrative Services Officer

:

MM/cu Copy to Buyer: Higurea Commons, LLC Via FAX to: First American Title Co.

p:\alimin\conservation & permits\assignments\forms\master cond 2014.doc

252

RECORDING REQUESTED BY First American Title Company		JULIE RODEWALD San Luis Obispo County Clerk/R Recorded at the request of First American Title Company	ecorder	AG 3/25/2014 8:00 AM
AND WHEN RECORDED MAIL DOCUMENT TO: Higuera Commons, LLC 3480 S. Higurea St., STe 130 San Luis Obispo, CA 93401	3 3 1	Doc#: 2014011243	Titles: 1 Fees Taxes Others PAID	Pages: 5 28.00 495.00 0.00 \$521.00

Space Above This Line for Recorder's Use Only

FILED

A.P.N.: 024-191-013 and 024-191-062 and 024-191-063

File No.: 4005-4581067 (KM)

FEE PAIL EXEMPTIOUT OF

GRANT DEED

The Undersigned Grantor(s) Declare(s): DOCUMENTARY TRANSFER TAX \$495.00; CITY TRANSFER TAX \$; SURVEY MONUMENT FEE \$

X] computed on the consideration or full value of property conveyed, OR

computed on the consideration or full value less value of liens and/or encumbrances remaining at time of sale,

X } unincorporated area; [] City of , and

FOR A VALUABLE CONSIDERATION, receipt of which is hereby acknowledged, Pacific Western Bank, a California State Chartered Bank, successor by merger to First California Bank, Successor to FDIC as Receiver of San Luis Trust Bank

hereby GRANTS to Higuera Commons, LLC, a California Limited Liability Company

the following described property in the Unincorporated Area of Cambria, County of San Luis Obispo, State of California:

PARCEL 1;

LOT 30 IN BLOCK 137 OF CAMBRIA PINES MANOR UNIT NO. 6, IN THE COUNTY OF SAN LUIS OBISPO, STATE OF CALIFORNIA, ACCORDING TO MAP RECORDED IN BOOK 5 PAGE 15 OF MAPS, IN THE OFFICE OF THE COUNTY RECORDER OF SAID COUNTY.

PARCEL 2:

LOTS 17 THROUGH 22 INCLUSIVE, LOTS 40, 41 AND 42 IN BLOCK 137 OF CAMBRIA PINES MANOR UNIT NO. 6, IN THE COUNTY OF SAN LUIS OBISPO, STATE OF CALIFORNIA, ACCORDING TO MAP RECORDED IN BOOK 5, PAGE 15 OF MAPS, IN THE OFFICE OF THE COUNTY RECORDER OF SAID COUNTY.

PARCEL 3:

LOTS 25 THROUGH 29 INCLUSIVE AND LOTS 31 THROUGH 36, INCLUSIVE, IN BLOCK 137 OF CAMBRIA PINES MANOR UNIT NO. 6, IN THE COUNTY OF SAN LUIS OBISPO, STATE OF CALIFORNIA, ACCORDING TO MAP RECORDED IN BOOK 5, PAGE 15 OF MAPS, IN THE OFFICE OF THE COUNTY RECORDER OF SAID COUNTY.

Mail Tax Statements To: SAME AS ABOVE

Grant Deed - continued

Date: 03/06/2014

File No.: 4005-4581067 (KM)

A.P.N.: 024-191-013 and 024-191-062 and 024-191-063

Dated: 03/06/2014

Pacific Western Bank, a California State Chartered Bank, successor by merger to First California Bank, Successor to FDIC as Receiver of San Luis Trust Bank

By: Jeffrey A. Goddard, Executive Vice

President

By: Paul White, Vice President

STATE OF _____)SS COUNTY OF _____)

On _____ Public, personally appeared _ , before me,

____, Notary

who proved to me on the basis of satisfactory evidence to be the person(s) whose name(s) is/are subscribed to the within instrument and acknowledged to me that he/she/they executed the same in his/her/their authorized capacity(ies), and that by his/her/their signature(s) on the instrument the person(s), or the entity upon behalf of which the person(s) acted, executed the instrument.

I certify under PENALTY OF PERJURY under the laws of the State of California that the foregoing paragraph is true and correct.

WITNESS my hand and official seal.

Signature

My Commission Expires:

Notary Name:

Notary Registration Number:_____

This area for official notarial seal

Notary Phone:

County of Principal Place of Business:

Page 2 of 2

254

STATE OF CALIFORNIA COUNTY OF ORANGE

On <u>MARCH</u> 10, 2014, before me, <u>CONSTANCE</u> <u>SCOFIELA</u>, Notary Public, personally appeared <u>JEFFREY</u> <u>A. GODDAPD</u>, who proved to me on the basis of satisfactory evidence to be the person(s) whose name(s) is/are subscribed to the within instrument and acknowledged to me that he/she/they executed the same in his/her/their authorized capacity(ies), and that by his/her/their signature(s) on the instrument the person(s), or the entity upon behalf on which the person(s) acted, executed the instrument.

I certify under PENALTY OF PERJURY under the laws of the State of California that the foregoing paragraph is true and correct.

WITNESS my hand and official seal.



Signature: Constance Scofield

[SEAL]

: ۱











DESIGN INSPIRATION

Isaman design, Inc.

ARCHITECT1027Marsh Street Suite 200San Luis Obispo, CA93401Phone:805/544.5672Fax:805/544.5642Email: bill@isamandesign.com



BUNGALOW PINES

CAMBRIA, CALIFORNIA



PROJECT ELEMENTS TO CONSIDER

12 MULTI FAMILY RESIDENTIAL UNITS WORK FORCE HOUSING

WATER CONSERVATION EFFORTS: **RAIN WATER CATCHMENT SYSTEMS** GREY WATER TREATMENT SYSTEMS USE OF NATIVE PLANTS AND TREES

PUBLIC BENCH AMENITY

PINES

MO

BUNGAI

CAMBRIA, CALIFORNIA

Isaman design, Inc. A R C H I T E C T 1027 Marsh Street Suite 200 San Luis Obispo, CA 93401 Phone: 805/544.5672 Fax: 805/544.5642

Email: bill@isamandesign.com

CAMBRIA COMMUNITY SERVICES DISTRICT

TO:	Board of Directors		AGENDA NO. 9.D.
FROM:	Jerry Gruber, General Mar	nager	
Meeting Date	e: May 22, 2014	Subject:	Discussion and Direction Regarding Possible Suspension of All Outstanding Intent to Serve Letters

RECOMMENDATIONS:

Staff recommends that the Board of Directors discuss the issue of whether to suspend currently outstanding Intent to Serve Letters pursuant to the authority contained in CCSD Municipal Code Section 8.04.080(E)(1), based upon the existing declared Stage 3 Water Shortage Emergency.

FISCAL IMPACT:

To the extent Intent to Serve Letters are suspended for projects that are ready to proceed, there will be a delay in the CCSD receiving payment of applicable connection fees.

DISCUSSION:

During its recent discussion of the Higuera Commons (previously Pacific Western Bank) Intent to Serve Letter and its possible suspension based upon the current Stage 3 Water Shortage Emergency, the Board of Directors requested that information be brought back regarding other pending Intent to Serve Letters. With regard to the suspension of Intent to Serve Letters, Section 8.04.080(E)(1) of the CCSD Municipal Code provides as follows and all Intent to Serve Letters contain language in accordance with the requirements of that Section:

"The intent to serve letter shall contain conditions reserving the right of the district to revoke the letter as a result of conditions imposed on the district by other governmental agencies, or by a change in availability of resources, or by a change in ordinance, resolutions, rules or regulations adopted by the board of directors for the protection of the health, safety and welfare of the district. The intent to serve letter shall also contain a condition that issuance of the actual connection permit shall be subject to all permit fees in force at the time of issuance of the connection permit. The intent to serve letter does not constitute a binding commitment to serve water or provide sewer service and such letters may be revoked or suspended by the district at any time." (emphasis added)

Based upon the foregoing, and given the "change in availability of resources" being experienced by the CCSD, it is within the Board's authority to suspend previously issued Intent to Serve Letters.

The following lists the pending Intent to Serve Letters (where applicable, the current project status is noted):

Single Family Residential:

- --Parcel No. 013.084.051 (Evelyn Ct.). Property Owner: Elijah Wogu. Issued 12/1/2001. Due to expire 7/1/2014. Current status: MUP pending
- --Parcel No. 024.331.026 (Burton Dr.). Property Owner: Julie Fox. Issued 12/1/2000 Due to expire 6/1/2014. Current status: MUP pending

Multi Family Residential:

- --Parcel No. 013.151.040 (Schoolhouse Ln). Property Owner: Peoples Self Help Housing. Issued 2/21/2013. Due to expire 8/21/2014
- --Parcel No. 024.191.061 (Green St @ Londonderry). Property Owner: Joseph Lindsey. Issued 12/10/1998. This Intent to Serve Letter is related to pending litigation.
- --Parcel No. 024.191.062 (Green St @ Londonderry). Property Owner: Higuera Commons LLC. Issued 12/10/1998. Due to expire 5/27/2014.

Commercial:

- --Parcel No. 022.123.003 (1.29 EDU) (Cornwall St.). Property Owner: SLO County. Issued 9/8/2000. Due to expire 6/1/2017
- -- Parcel No. 022.381.002 (6.6 EDU)(6276 Moonstone Beach Dr.). Property Owner: Eady Properties. Issued 3/1/1999. Due to expire 7/25/2015
- --Parcel No. 024.191.052 (11.78 EDU)(Londonderry Ln @Ardath). Property Owner: Kingston Bay. Issued 11/1/1998. Due to expire 6/1/2015.

Staff has informed all of the owners of the above properties of the placement of this item on this agenda and that the Board will be considering whether or not to suspend their Intent to Serve Letter based upon the current Stage 3 Water Shortage Emergency. The Board could also consider whether or not to suspend these Intent to Serve Letters on a case-by-case basis, or at the time that the property owners apply for time extensions.

BOARD ACTION:	Date	Approved: _	Denied:		_	
UNANIMOUS:	BAHRINGER	_ROBINETTE	_THOMPSON	_CLIFT	RICE	_