

CAMBRIA COMMUNITY SERVICES DISTRICT

Karen Dean, Chair of the Resources & Infrastructure Committee, hereby calls a Special Meeting pursuant to California Government Code Section 54956. The Special Meeting will be held: **Monday, June 26, 2023, 10:00 AM, 1000 Main Street, Cambria, CA 93428**. The purpose of Special Meeting is to discuss or transact the following business:

NOTICE OF SPECIAL MEETING

CAMBRIA COMMUNITY SERVICES DISTRICT RESOURCES & INFRASTRUCTURE COMMITTEE

Monday, June 26, 2023 10:00 AM 1000 Main Street, Cambria, CA 93428

In person at: **Cambria Veterans' Memorial Hall** 1000 Main Street, Cambria, CA 93428 AND via Zoom at: Please click the link below to join the webinar: https://us06web.zoom.us/j/89564967893?pwd=emltZFRJSFI1OWU5TEtkUVZIWkJoZz09 Passcode: 153474 Or One tap mobile : +16699006833,,89564967893# US (San Jose) +16694449171,,89564967893# US **Or Telephone:** Dial(for higher quality, dial a number based on your current location): +1 669 900 6833 US (San Jose) +1 669 444 9171 US +1 719 359 4580 US +1 253 205 0468 US +1 253 215 8782 US (Tacoma) +1 346 248 7799 US (Houston) +1 507 473 4847 US +1 564 217 2000 US +1 646 931 3860 US +1 689 278 1000 US +1 929 205 6099 US (New York) +1 301 715 8592 US (Washington DC)

+1 305 224 1968 US +1 309 205 3325 US +1 312 626 6799 US (Chicago) +1 360 209 5623 US +1 386 347 5053 US Webinar ID: 895 6496 7893 International numbers available: https://us06web.zoom.us/u/kdlcOS16uI

Copies of the staff reports or other documentation relating to each item of business referred to on the agenda are on file in the CCSD Administration Office, available for public inspection during District business hours. The agenda and agenda packets are also available on the CCSD website at https://www.cambriacsd.org/. In compliance with the Americans with Disabilities Act, if you need special assistance to participate in this meeting or if you need the agenda or other documents in the agenda packet provided in an alternative format, contact the Administrative Analyst at 805-927-6223 at least 48 hours before the meeting to ensure that reasonable arrangements can be made. The Administrative Analyst will answer any questions regarding the agenda.

1. OPENING

- A. CALL TO ORDER
- B. ESTABLISH QUORUM
- C. CHAIRPERSON'S REPORT
- D. AD HOC SUB-COMMITTEE REPORTS
- E. COMMITTEE MEMBER COMMUNICATIONS

Any Committee Member may make an announcement, report briefly on his or her activities, or ask a question for clarification.

F. PUBLIC COMMENTS ON AGENDA ITEMS

Members of the public may now address the Board on any item on its agenda today.

2. REGULAR BUSINESS

A. Discussion and Consideration of an Agreement for Consultant Services and Cost Estimate with Cannon Engineering for the San Simeon Water Main and Effluent Line Replacement Project and Approve Recommendation to Refer Project and Necessary Budget Adjustment to the Finance Committee

3. FUTURE AGENDA ITEMS

4. ADJOURN

CAMBRIA COMMUNITY SERVICES DISTRICT

TO: Resources & Infrastructure Committee

AGENDA NO. **2.A.**

FROM: Ray Dienzo, Utilities Department Manager/District Engineer

Meeting Date: June 26, 2023	Subject:	Agreement for Consultant Services and Cost Estimate with Cannon Engineering for the San Simeon Water Main and Effluent Line Replacement Project and Approve Recommendation
		Project and Approve Recommendation to Refer Project and Necessary Budget Adjustment to the Finance Committee

RECOMMENDATION:

Staff recommends that the Resources & Infrastructure (R&I) Committee discuss and consider the proposal and cost estimate for Cannon Engineering for the San Simeon Water Main and Effluent Line Replacement Project and approve staff's recommendation to refer the project and necessary budget adjustment to the Finance Committee.

DISCUSSION:

The District opened a Request for Proposal ("RFP") for design and engineering services for the San Simeon water and wastewater pipeline replacement project on March 16, 2023. The deadline for proposals was extended to April 25, 2023. The District's contract award deadline is 90 days from the opening of the RFP; however, considering the proposal extension, our award deadline to ensure bid pricing is July 25, 2023.

Three proposals were received and met the primary qualification criteria outlined in the District's proposal. These qualified firms have a history of designing and engineering comparable municipal projects in San Luis Obispo County and other coastal communities throughout California with environmental characteristics like those of this community. All firms and their subcontractors offered a team of extensively qualified and licensed civil engineers and technical staff with necessary geotechnical, permitting, surveying, and design expertise in water, wastewater, and recycled water pipeline project design. The Utilities Department staff suggested interviewing all the consulting firms to complete the evaluation appropriately.

At the May 24 R&I Meeting, staff suggested that one representative from the R&I Committee participate in the interview panel. Derrik Williams was appointed by the Committee but realized later that there was a conflict of interest. Chair Karen Dean agreed that Mark Meeks would be a suitable replacement, and he could participate with staff in these panel interviews and in the selection process. Staff coordinated Zoom panel interviews during the week of May 29th with key team members from each qualified firm.

After the interview process, the panel reached a unanimous consensus to award the project to Cannon Engineering. Staff recommends that the R&I Committee review and approve Cannon Engineering's proposal and cost estimate and refer the project and the necessary budget adjustment to the Finance Committee.

4

Attachments: Cannon Proposal Project No 1112-2023-02 by Cannon Engineering Cannon Proposal Cost Estimate by Cannon Engineering

Cambria Community Services District


Proposal for Design and Engineering Services for the Water and Wastewater Pipeline Replacement Project



Table of Contents

Section 1:	Cover Letter	3
Section 2:	Executive Summary	4
Section 3:	Understanding and Approach	5
Section 4:	Scope of Services	9
Section 5:	Qualifications and Experience	.17
Section 6:	Project Fee Proposal	25
Appendi	X	

Exhibit A:	References	.26
Exhibit B:	List of Subconsultants	.27
Exhibit C:	Business Information	36
Exhibit D:	Additions, Deletions, and Exceptions	.37
Addenda	•••••••••••••••••••••••••••••••••••••••	38



Cannon

April 21, 2023

Ray Dienzo, PE Cambria Community Services District 5500 Heath Lane, Cambria, CA 93428

Subject: Design and Engineering Services for the Water and Wastewater Pipeline Replacement Project

Dear Mr. Dienzo:

7

Cambria Community Services District (CCSD) provides essential water and wastewater service to the unincorporated community of Cambria within San Luis Obispo County. CCSD owns and operates extensive infrastructure throughout their service area, including water supply, storage, and distribution systems as well as wastewater collection, advanced treatment, and disposal facilities.

Two critical components, a 14-inch ACP potable waterline and a 12-inch DIP wastewater effluent disposal pipeline, have essentially reached the end of their service lives and require design and replacement. Approximately 3,000 feet of 12-inch, temporary HDPE pipeline must also be removed.

Two possible alignments, identified by CCSD, and a third possible alignment, identified by Cannon, are as follows:

- Alignment 1 routes the new pipes along their existing alignments within existing easements through the California State Parks wetlands.
- Alignment 2 routes the new pipes to avoid the wetlands as much as possible, runs parallel to Highway 1, and crosses the State Parks and Caltrans bridges.
- *Alignment 3* hybrid option reducing potential wetland impacts by keeping the new pipes in Washburn Campgrounds Road for as long as possible and incorporating a more direct alignment to the southerly connection points.

We understand CCSD is seeking assistance from a highly qualified consultant team experienced in designing pipelines, using trenchless construction methods, working in or around wetlands, assisting in permit procurement, coordinating with utility companies and property owners, interpreting and preparing easement and right-of-way documents, and overall project management to see the project through to completion.

We have outlined several key project components on page 7, to help evaluate the alternative alignments and provide a preferred recommendation to CCSD. One of these is a thorough preliminary design report to keep the project on schedule and allow the CEQA process to progress without delays. We have provided a preliminary critical path schedule on page 8 to show the complex nature of the project. Additionally, design and permitting will be an iterative process to satisfy CCSD's water and wastewater facility needs and the many stakeholders needs, including State Parks, permitting agencies, etc.

We have evaluated CCSD's RFP thoroughly, visited the project site, reviewed previous work, researched property lines affecting title (parcel maps, official records, etc.) and discussed goals with CCSD staff. We are ready to move forward upon your notice to proceed. We look forward to meeting with you to discuss your project in more detail.

Sincerely,

Michael Kielborn, PE, LEED AP Senior Principal Civil Engineer
1050 Southwood Drive, San Luis Obispo, CA 93401
☎ 805.503.4590 □ 310.633.4539
☑ MichaelK@CannonCorp.us

Larry P. Kraemer, PE Director, Public Infrastructure 1050 Southwood Drive, San Luis Obispo, CA 93401 2805.503.4542 805.503.3863 LarryK@CannonCorp.us

Cannon

CCSD Water and Wastewater Pipeline Replacement Project

Cannon Corporation- Providing Reliable Responsive Solutions since 1976

As a full-service engineering, surveying, and construction management firm, we take pride in our ability to offer clients a broad range of services.

8

Our commitment to providing clients with *Reliable Responsive Solutions*, whether the project scope is expansive or more specialized, spans 47 years. During that time, we have worked with many cities, counties, and agencies throughout California to maintain secure and dependable water and wastewater systems.

Our experience includes design and construction of hundreds of miles of water mains, pipelines, water wells, pump stations, recycled water systems, sewer/wastewater systems, and treatment facilities.

Additionally, we have worked within the County of San Luis Obispo for more than 40 years, including projects for CCSD, to complete public infrastructure projects involving work similar to the scope of services provided in the RFP.

Our team of more than 135 professionals includes registered civil, electrical, mechanical, and structural engineers; licensed land surveyors; automation and SCADA system specialists; and Caltrans certified construction managers and inspectors. Firm Contact / Project Manager Michael Kielborn, PE, LEED AP 1050 Southwood Drive San Luis Obispo, CA 93401 ☎ 805.544.7407 日 310.633.4539 ☑ MichaelK@CannonCorp.us



Proximity / Office Locations

Services for the CCSD will be provided primarily from our office in San Luis Obispo, 36.5 miles from CCSD. Cannon corporate office locations include the following:

San Luis Obispo

1050 Southwood Dr. San Luis Obispo, CA 93401 28 805.544.7407

Los Angeles

11900 West Olympic Blvd. Ste. 530 Los Angeles, CA 90064 ☎ 310.664.1166 305 South Kalorama St., Ste. A Ventura, CA 93001 **8**05.503.4590

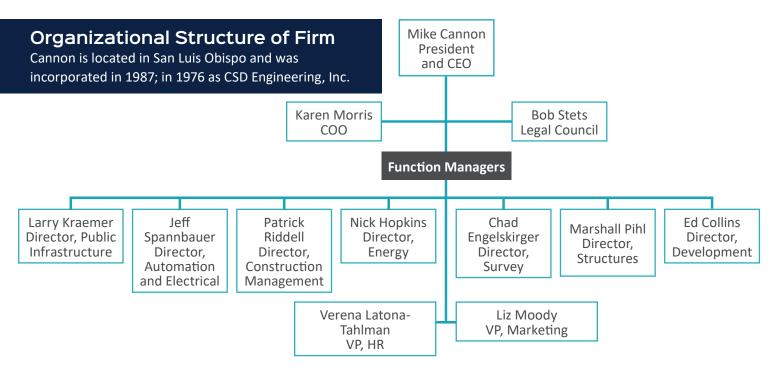
Irvine

Ventura

16842 Von Karman Ave. Ste. 150 Irvine, CA 92606 2 949.753.8111

Department of Industrial Relations

Cannon's Public Works Contractor Registration DIR number is 1000001861 (expiration June 30, 2024).



4

Understanding and Approach

Understanding and Approach

9

Cambria Community Services District (CCSD) provides essential water and wastewater service to the unincorporated community of Cambria within San Luis Obispo County. CCSD owns and operates extensive infrastructure throughout their service area including water supply, storage and distribution systems, wastewater collection, advanced treatment, and disposal facilities. Two critical components, one from each of these systems, have essentially reached the end of their service lives and need replacement.

The project consists of the design and replacement of the following two critical components: 1) an existing 14-inch ACP potable waterline, and 2) a 12-inch DIP wastewater effluent disposal pipeline. A major component of the project is the removal of approximately 3,000-feet of temporary HDPE pipeline. CCSD has identified two possible alignments for the new replacement pipe segments. Cannon has identified a third alignment for CCSD's consideration (see **Exhibit 1** on page 6).

- Alignment 1 routes the new pipes along their existing alignments within existing easements through the California State Parks wetlands. Benefits of this option are that the pipeline stays within the existing easements and is much shorter than Alignment 2, but is challenged by the limited space within the easements and the difficulties of wetlands construction.
- Alignment 2 routes the new pipes to avoid the wetlands as much as possible, and runs parallel to Highway 1 and crosses the State Parks and Caltrans bridges. Benefits of this option are that the pipelines stay out of the wetlands area (maybe). But this alignment is challenged by the length, separation distance between water and wastewater lines, and supporting pipes from bridges is costly and difficult to permit.
- Alignment 3 is somewhat of a hybrid option to reduce potential impacts to the wetlands by keeping the new pipes in Washburn Campground Road for as long as possible. But this is a more direct alignment to the southerly points of connection. The benefit of this option is that it keeps the pipes in the previously disturbed roadway for as long as possible, but it would require new easements and more coordination with California State Parks.



CCSD Water and Wastewater Pipeline Replacement Project

Cannon



CCSD is seeking assistance from a highly qualified consultant team experienced in pipeline design, trenchless construction methods, working in or around wetlands along with assisting in the procurement of permits; coordination with utility companies and property owners; interpretation and preparation of easement and rightof-way documents if necessary; and overall project management to see the project through to completion. We have identified several key project components as described in **Exhibit 2** on page 7 that we will use to help evaluate the alternative alignments and provide a preferred recommendation to CCSD.

We developed a preliminary critical path method (CPM) schedule (see **Exhibit 3** on page 8). This initial schedule shows a critical path being the Preliminary Design Report (PDR) followed by California Environmental Quality Act (CEQA) permitting. It is imperative that the PDR be thorough and describe the specifics of the project such that the CEQA process can continue without "hiccups" and undesirable delays. In summary, this schedule includes approximately twelve months for design, eighteen months for CEQA and permitting, five months for bidding, and six months for construction. There is room for some flexibility with certain tasks within the schedule; however, given the time restrictions for the required botanical survey (April-May, 2024), the soonest construction can occur is most likely June 1, 2025, barring another emergency condition.

From a technical perspective, we have evaluated the District's RFP thoroughly, visited the project site, reviewed previous work, researched property lines affecting title (parcel maps, official records, etc.) and discussed goals with CCSD staff. Based on this preliminary research, we have carefully considered each of CCSD's key goals and components, and identified strategies for evaluation and ultimate decisions for moving forward with construction details and documents as outlined below in our scope of work.

6

<u>~</u>
2.
σ
Ħ
Ņ
N
9
2
Р
6
<u><u> </u></u>
e e
Η.
0
ò
ž.
2
S.
9
Ĕ
-
Its
S

Exhibit 2: Key Project Components Major Component Project Management	Preliminary Design Design and Construction Methods	Preliminary D Design and Cc Permitting
		Navigating CEQA and Permitting
Key Consideration Controlling Budget, Schedule, and Quality of Work Alignment Selection Alignment Selection Dopen Cut vs. Trenchless Technology (HDD, Micro- tunneling, Pipe Bursting, etc.)	and through fittings and/or concrete thrust block if they exist. HDD could be a good option since it allows a very direct alignm designed; however, there is a risk of frac-out and it would need to be considered in permitting.	and through fittings and/or concrete thrust block if they exist. HDD could be a good option since it allows a very direct alignm designed; however, there is a risk of frac-out and it would need to be considered in permitting. Based on SWCA's review of the proposed project, the following summarizes the key issues for avoiding and/or reducing impart the required regulatory agency permitting and environmental review process. The proposed project area is located within th which contains extensive riparian woodland and coastal wetland review process. The proposed project area is located within th which contains extensive riparian woodland and coastal wetland review process. The proposed project area is located within th which contains extensive riparian woodland and coastal wetland review process that provide suitable habitat for several listed spe for environmentally sensitive habitat areas (ESHA) as part of the preliminary alternatives analysis. Regardless of the potential or environmental review to reduce and for early agency measures are taken of the process to a solution in process to confirm necessory measures are taken to important archaeological resources. A compensatory mitigation plan will likely also be required in coordination with State we land resources will be to confirm the document adequately addresses the concerns of responsible agencies related to these issues (rith and Wildlife Service, etc.).
		ntal Compliance and Navigating CEQA and Permitting

CCSD Water and Wastewater Pipeline Replacement Project

Step 6 - remove temporary 12-inch HDPE from above ground route)

luent line or use existing 14-inch waterline

(HDD); lisinfected and ready for use;

n and extent of service disruptions as ng on the construction methods chosen, ones to eliminate. A potential strategy for

e.g., Coastal Commission, State Parks, U.S. cal component of the CEQA review for impact, we anticipate the need rk with CCSD to avoid sensitive resources chaeological resources. The project's າe flood plain of lower San Simeon Creek en to avoid/reduce potential impacts ecies, including the California red-legged cts to sensitive resources and streamlining Parks to offset temporary impacts to A and listed species. Additionally, we ters/wetlands delineation and mapping

nent between connection points to be lgh ductile iron pipe (which is not easγ) ons of air/vacs and blowoff/drains, and conduct a careful review of open cut,

in the same locations as the existing e and grade of existing pipe, pipe echniques are viable given the constraints pipelines. Selecting the appropriate

in bursting the ACP). We will explore these

st the existing ACP water main for the le, it may make sense to install a new hd permits, alignment pros and cons,

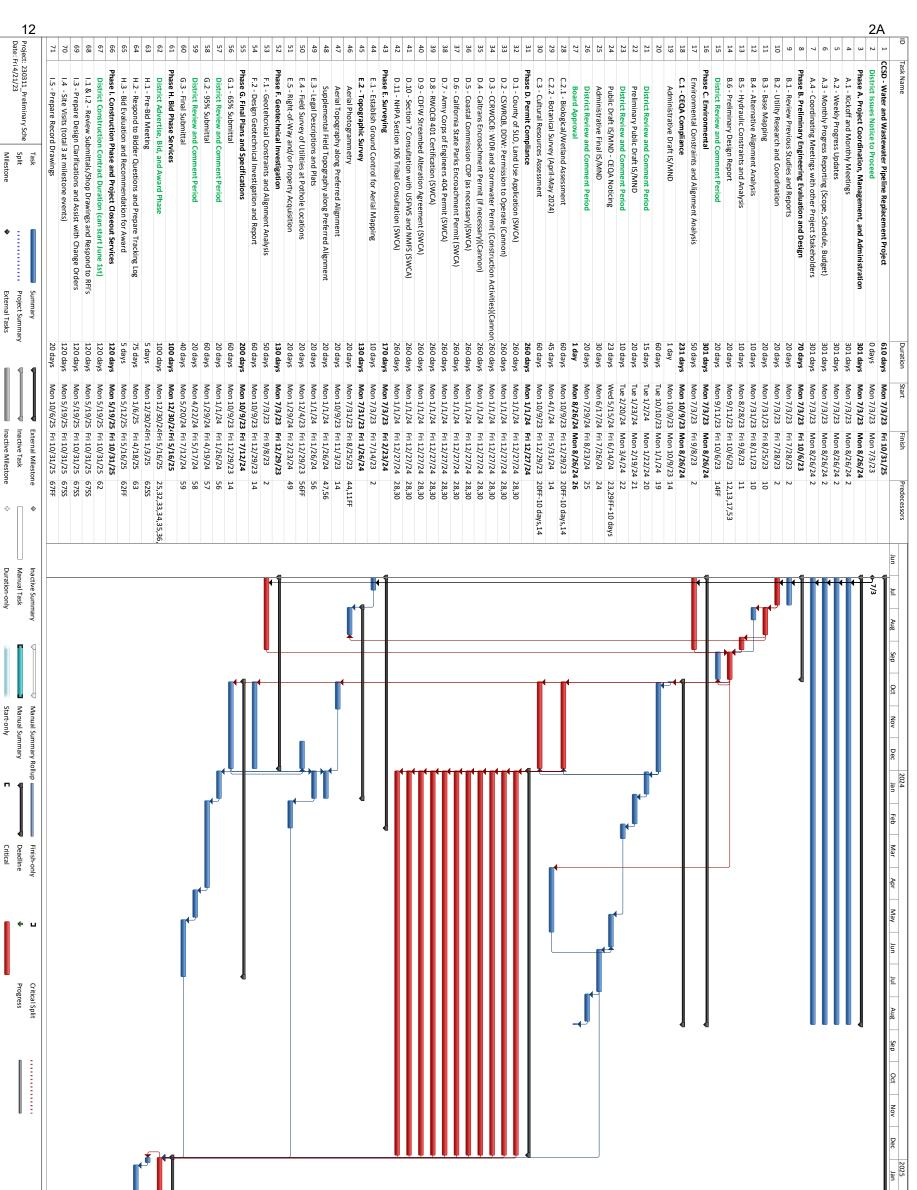
two alternatives for detailed

ble so that slack/float can be reserved, ritical path schedule at the beginning of te for each milestone submittal during h mid-point of construction. This tool

lue assessments to evaluate whether the ate level of detail and accuracy for each

7

Exhibit 3: Project Schedule



CCSD Water and Wastewater Pipeline Replacement Project

¢

	Feb Mar Apr
	May Jun
	Jul Aug Sep
	Oct Nov

Scope of Services

The following scope of work is based on our understanding of the project as outlined above, our experience on similar successful projects, a site visit, and a discussion with CCSD staff. Our approach to successful completion of this project is based on providing professional services as described below. The detailed tasks and sub-tasks are carefully sequenced to provide an efficient schedule while remaining realistic and achievable. We will build upon previous work, especially the emergency work performed in 2021, and confirm critical assumptions and criteria as part of our work.

Phase A: Project Coordination, Management, and Administration

13

Cannon will provide contract management and quality control services throughout the duration of the project. Cannon's Principal-In-Charge and Project Manager, along with SWCA Environmental Consultant's Project Manager, will play an active role in the management and coordination of the project; including coordinating regular meetings with CCSD staff to discuss project status, problems, budgeting, and other areas that have an adverse effect on the work. Correspondence, submittals, and deliverables (preliminary and final) will be submitted to CCSD via hard copy and electronically at project closeout per the RFP. Project coordination, management, and administration will include the following sub-tasks. **Task A.1** Kickoff meeting and monthly progress meetings including preparing agendas and minutes.

Task A.2 Weekly progress updates via email and/or telephone to discuss budget, schedule, and project issues.

Task A.3 Monthly progress reporting submitted with invoices. Monthly progress report to include:

- A monthly progress payment request;
- An overview of work accomplished during the previous month;
- A description of current key activities and an updated schedule for each task and subtask;
- A list of problem areas, if any, and proposed corrective actions;
- A list of tasks for the following month; and
- A bar graph showing total contract budget, monthly invoiced amounts, cumulative amount invoiced, and project billings to the end of project.

Task A.4 Coordination – Coordinating meetings with stakeholders, property owners, and agencies. A total of five meetings are included for proposal purposes with one of those meetings in person and the other four as virtual meetings.

9



¹⁴ Phase B: Preliminary Engineering Evaluation and Design

Cannon will provide preliminary engineering design services prior to commencing detailed design. Preliminary engineering design services will include an evaluation of the two pipeline replacement projects, alternative alignments as described above in our project understanding and approach, and in the following subtasks. We will include our subconsultants, SWCA and Yeh Associates, in the preliminary design process to provide constraints analysis with respect to their technical expertise and impacts to select a preferred alignment and approach.

Task B.1 Review Previous Studies and Reports – We will review and evaluate previously completed projects and analysis and recommend criteria and/or assumptions depending on our findings and after discussing with CCSD.

Task B.2 Utility Research and Coordination – We will conduct utility research with the public and private utility providers who have existing facilities within the proposed project areas, and obtain record drawings and as-built information. We will compile and review the documents for inclusion into the electronic base map to use in preliminary design and subsequent related tasks defined below.

Task B.3 Base Mapping – Based on the findings from previous tasks, we will develop the base map for the preliminary design of the project by incorporating available topographic data, boundary information, and

2A utility information for use in evaluating alignments for the proposed improvements.

Task B.4 Alternative Alignment Analysis – After completion of the base map, we will prepare alternative alignments for the proposed facilities and prepare plan and profile layouts for each of the alignments. We will compile physical data for each of the alignments for comparison purposes in the PDR.

Task B.5 Hydraulic Constraints and Analysis – We will perform basic hydraulic calculations (pipe sizing, minimum and maximum velocities, pressure losses, etc.) for each project and the alternatives. A summary of our findings will be included in the PDR.

Task B.6 Preliminary Design Report – We will prepare a PDR that provides a preliminary plan and profile, the advantages and disadvantages for alternative alignments and construction methods, the recommended construction method, geotechnical and construction constraints, environmental constraints, recommended project, estimated project cost, other impacts (e.g., traffic, utility interferences, agency encroachment and other permit requirements, easement requirements, etc.).

Deliverables: We will submit one PDF copy of the draft PDR for CCSD review and meet with the CCSD to discuss the PDR. CCSD comments on the draft PDR will be incorporated into a final PDR. We will submit one PDF copy of the final PDR to CCSD with the final PDR being signed by a licensed civil engineer in California.



¹⁵ Phase C: Environmental

We will retain the services of SWCA Environmental Consultant (SWCA) for environmental services. SWCA developed the following scope of work for environmental services anticipated to be required as part of the environmental documentation process under CEQA. The scope is based on our understanding of the project and the project history, our experience with similar projects, preliminary investigation and research, and background information provided by the CCSD.

Task C.1 Initial Study/Mitigated Negative Declaration –

SWCA has prepared the following scope of work to prepare an Initial Study/Mitigated Negative Declaration (IS/MND), which includes the tasks necessary to complete the CEQA process for the project.

Project Description

SWCA will prepare a written project description based on plans and information received from the CCSD. We understand the project description will include the selected pipeline replacement alternative in a single CEQA document. The administrative draft project description will be provided in electronic form. Upon receipt of comments and clarifications from the CCSD, SWCA will prepare a final project description. Upon completion of the project description, SWCA will coordinate directly with the CCSD to confirm the IS/MND format, scope, and content is consistent with the CCSD requirements.

Administrative Draft IS/MND

Preparation of the IS/MND will include an assessment of resources as required by CEQA Guidelines (Appendix G). The environmental analysis will incorporate necessary technical studies and information provided by the CCSD and other responsible or stakeholder agencies. Air emissions will be quantified using the California Emissions Estimator Model (CalEEMod), and output spreadsheets will be attached to the IS/MND. Additional background information will be obtained from the County's General Plan documents, resource agency online documents, and our in-house library. Our administrative draft IS/ MND submittal will include a draft Mitigation Monitoring and Reporting Plan (MMRP), which will identify each mitigation measure, the appropriate milestone or timing to implement the measure, the responsible party, and identified reporting requirements. SWCA will submit an administrative draft IS/MND for the CCSD's review and approval.

Public Review Draft IS/MND

Upon receipt of comments on the administrative draft IS/ MND, SWCA will finalize the public review draft IS/MND, and MMRP for public review and circulation. Our scope of work assumes that SWCA will provide complete electronic versions of documents to the CCSD, including Word and Adobe versions. This task includes preparation of required CEQA notices, including the Notice of Intent (NOI) to Adopt an IS/MND, Notice of Completion (NOC), and Summary Form. SWCA can assist with filing the NOI and required Clearinghouse notices at the San Luis Obispo County Clerk Recorder's Office and State Clearing House; however, we assume the CCSD will be responsible to pay associated filing fees and to arrange publication of the NOI in the local newspaper. We also assume CCSD will post the NOI and public review draft IS/MND on the CCSD website.

Final IS/MND

Following 30-day public circulation of the public review draft IS/MND, SWCA will provide written responses to the comments received during circulation of the IS/MND to clearly document responses to substantive environmental issues for decision-maker review. Identified necessary minor clarifications to the IS/MND will be made and a final IS/MND will be provided to the CCSD for review and approval.

Meetings

SWCA's project manager and additional staff, as appropriate, will be available to meet with CCSD staff and engineers at regular meetings throughout the CEQA process. Our scope also includes attendance at one public hearing for adoption of the IS/MND. SWCA's project manager will be available to assist with the project presentation and to respond to questions on the environmental review process or findings.

Because of SWCA's local presence in San Luis Obispo County, they are within a short distance of the CCSD'S and Cannon's offices. SWCA would be available to meet with the project team in person and on short notice throughout the planning process.

Upon approval of the IS/MND (or upon earlier request of CCSD), SWCA will prepare a draft Notice of Determination (NOD) form for CCSD review and approval. SWCA can assist with filing the NOD at the San Luis Obispo County Clerk Recorder's Office and State Clearing House; however, we assume the CCSD will be responsible for paying associated filing fees and CDFW environmental filing fees.

16

Task C.2 Biological Resources Assessment / Waters &


Wetland Delineation – SWCA understands the proposed pipeline project is located within a coastal floodplain which contains sensitive biological resources. In compliance with CEQA and the County of San Luis Obispo's and CCSD's guidelines for protecting biological resources, SWCA has identified the following specific tasks to be completed.

Desktop Literature Review / Reconnaissance Level Biological Survey

SWCA will conduct a review of literature, pertinent maps, and biological databases to identify sensitive biological resources that have been observed or have potential to occur in the vicinity of the project site. The sources consulted will include the California Department of Fish and Wildlife's California Natural Diversity Database and the U.S. Fish and Wildlife Service's (USFWS) Critical Habitat Mapper and existing biological resources studies completed within the project area. In addition to sensitive biological resources, the background research will include an assessment of potential aquatic resources. For this, SWCA will consult appropriate databases, such as the USFWS National Wetlands Inventory as well as identified past wetland delineations. The results of the background research and literature review will assist in directing the field survey and may inform the results of the on-theground observations. The initial desktop review, coupled with a reconnaissance level biological survey, will be used to facilitate the biological constraints assessment in support of the pipeline alternatives analysis. This initial task will be completed in fall of 2023 in an effort to initiate the regulatory agency permitting and CEQA schedule.

Botanical and Biological Resources Surveys

SWCA will conduct a field survey within the proposed pipeline replacement area(s) and a surrounding buffer. The survey will focus on documenting existing site conditions, identification and documentation of the overall biological community, and presence of suitable habitat for potentially occurring special-status species. The task will be completed by a qualified botanist and a wildlife biologist and will include an inventory of the plants and wildlife identified on-site. Sensitive resources that are identified during surveys will be mapped with a global positioning system (GPS) unit. The survey will be appropriately timed during the typical peak blooming period for regionally occurring, specialstatus botanical species in spring 2024 (i.e., typically April – June). The specific survey timing will be based on seasonal environmental conditions, which will be tracked throughout the early spring, to facilitate appropriate survey timing.



2A

Waters and Wetland Delineation

Under this task, SWCA will conduct field surveys to evaluate the limits of waters/wetlands in the project area. The delineation will be used in obtaining agency permits and will follow the Regional Supplement to the Corps of Engineers Wetland Delineation Manual: Arid West Region (Version 2.0) (2008). The delineation of waters will follow A Field Guide to the Identification of the Ordinary High Water Mark (OHWM) in the Arid West Region of the Western United States (OHWM Manual) (Lichvar and McColley, 2008). To the extent feasible, the wetland delineation efforts will be completed to coincide with the botanical and biological resources assessment survey efforts outlined above. The findings of the waters and wetland assessment will be compiled into a stand-alone wetland delineation report and included as an addendum to the biological resources assessment report.

Biological Resources Assessment and Wetland Delineation Reports

Following the field surveys, draft reports documenting the survey findings from the biological resources surveys and waters/wetland delineation will be prepared. The Biological Resources Assessment (BRA) report will include a description of the biological resources documented on the site, as well as sensitive biological resources with potential to occur based on presence of suitable habitat. Further, the results of the waters and wetland delineation will be documented in a formal Wetland Delineation Report. The BRA report will be prepared in accordance with San Luis Obispo County biological resources assessment report requirements to support the environmental review process. This will include a discussion of Environmentally Sensitive Habitat Areas (ESHA) mapped as part of the collective biological survey and wetland assessment efforts. This task assumes one meeting to discuss the report(s) findings and recommended avoidance and minimization measures.

Task C.3 Cultural Resources Assessment – SWCA

understands the proposed pipeline project is located in close proximity to known archaeological resources. In compliance with CEQA and the County of San Luis Obispo's and CCSD's guidelines for protecting archaeological resources, SWCA has identified the following specific tasks to be completed.

Records Search and Literature Review

Compliance with CEQA requires that an affirmative search be undertaken to identify properties listed in, determined eligible, or eligible for listing in the National Register of Historic Places (NRHP) and California Register of Historical Resources (CRHR) that may be impacted by the proposed project. SWCA will conduct background research, in part, by performing a records search for the property at the Central Coast Information Center (CCIC) located at the Santa Barbara Museum of Natural History. The CCIC is the regional office of the California Historical Resources Information System (CHRIS), and the primary purpose of the records search is to acquire site records for relevant previously recorded cultural resources within, or within 0.25 mile of, the project area, as well as pertinent copies of previous studies.

Initial Native American Coordination

SWCA will contact the California Native American Heritage Commission (NAHC) for a review of their Sacred Lands File. The NAHC will evaluate if NAHC-listed Native American sacred lands are located within or adjacent to the project area. In addition, the NAHC will provide a list of Native American contacts for the project that they believe should be contacted for additional information. This effort will be conducted in coordination with the CCSD's obligation under Assembly Bill 52, which requires lead agencies to take into consideration Native American concerns regarding development projects.

Field Survey

Upon completion of the CHRIS records search, SWCA will conduct an intensive pedestrian survey of the entire project site. An SWCA archaeologist will conduct the survey utilizing pedestrian transects spaced at intervals of approximately five meters, covering each portion of the project area. For the purposes of this proposal and cost estimate, based on our understanding of the area, up to three previously documented archaeological resources are located near the proposed alternatives. Updated documentation for these resources will be prepared, if necessary, upon review of existing records. No testing or evaluation will be conducted, nor will artifacts, samples, or specimens be collected during the survey.

18 Technical Report

Upon completion of the literature review, initial Native American coordination, and field survey, SWCA will prepare a technical report that will summarize the results of the study, as well as provide management recommendations for resources within or near the project area. The report will include maps depicting the area surveyed for cultural resources. SWCA assumes that an electronic draft of this report and figures will be submitted for review. Upon receipt of comments on the draft document, SWCA will incorporate the input and produce the final report. SWCA assumes that only one round of review will be necessary. If the locations of sensitive archaeological sites or Native American cultural resources are shown or described in the report, the report will be considered confidential. The report may not be distributed to the public. In order to protect these sensitive resources, the confidential technical report will be made available only to qualified cultural resources personnel, the landowner, and project management personnel on a "need to know" basis.

Deliverable: SWCA will prepare a Mitigated Negative Declaration for the project. The Initial Study and Mitigated Negative Declaration will cover both of the pipeline replacement projects in a single document. One electronic copy of the draft MND will be submitted for review. The final submittal shall include the NOI, MMRP, NOD, and public review comments.

Task D: Permit Compliance

SWCA will prepare permit applications for submittal to the appropriate resource agencies. Specifically, this would include preparation and submittal of the following permit applications:

- County of San Luis Obispo Land Use Permit Application;
- California State Parks Encroachment Permit Application;
- California Coastal Commission Coastal Development Permit (as necessary);
- CDFW Streambed Alteration Agreement (SAA) pursuant to Section 1600 of the Fish and Game Code;
- Corps Nationwide Permit (NWP) pursuant to Section 404 of the Clean Water Act; and
- RWQCB Water Quality Certification (WQC) pursuant Section 401 of the Clean Water Act.

SWCA will work with the project team to obtain the necessary information available for submittal including site plans and/or engineering schematics, impact calculations, and amount of type and fill materials to support permit applications and Section 7 consultation. This assumes formal consultation with the USFWS for potential take of California red-legged frog and other potentially occurring listed species.

Cannon will prepare and/or assist the District in permit applications for submittal to the other potential agencies as follows:

- CSWRCB, Division of Drinking Water Permission to Operate
- Central Coast RWQCB WDR and Stormwater Construction Permit
- Caltrans Encroachment Permits

Cannon will work with the project team to obtain the necessary information available for submittal including site plans and/or engineering schematics, impact calculations, and amount of type and fill materials to support permit applications.

Permit Tracking and Follow-up Support

After submittal of permit applications, SWCA will continue to work with the CCSD and the regulatory agencies to confirm that permits and/or authorizations are processed and issued. This may include conference calls, meetings, and/or site visits with agency representatives including those from the USFWS to support Section 7 consultation. Due to the dynamic nature of regulatory agency permitting, it is not possible to identify all of the potential tasks and associated costs required to acquire the final permits. As such, SWCA's project manager will maintain close communications with the project team throughout the project. Identified out-of-scope permitting tasks will be communicated to the team and agreed upon prior to implementation.

Compensatory Mitigation Plan

In anticipation of the request by regulatory agencies, SWCA is proposing to prepare a Compensatory Mitigation Plan (CMP) to address the temporary and permanent impacts associated with the proposed project. This would include an assessment of undisturbed areas adjacent to the proposed pipeline installation areas to evaluate appropriate restoration objectives and performance criteria. It is assumed that required bore/access pits (as necessary) and/or temporary access and staging areas

14

2A

19

would result in impacts to wetland habitat areas requiring compensatory mitigation. The CMP would include existing site conditions, expected impacts to wetlands on-site, measures to protect sensitive biological resources, site preparation, revegetation methods, native seed mixes, container stock palettes, erosion and sedimentation controls, maintenance, restoration monitoring schedule, performance criteria, and reporting. Further, the CMP would outline the procedures necessary to stabilize the temporary access routes and staging areas established as part of the pipeline repair efforts. A draft CMP will be provided for review and approval prior to submittal to the respective regulatory agencies. This estimate assumes one round of revisions, as necessary, prior to submittal to the regulatory agencies.

Phase E: Surveying

Cannon will provide surveying services for the project as outlined below.

- a. We will perform a field topographic survey of the final selected pipeline alignments, abandoned pipeline alignments, and adjacent rights-of-way with one-foot contours for pipelines. The survey will identify existing easements, identify street monuments, surface features of the affected project areas, assessor parcel numbers, and verify locations of existing underground utilities on or adjacent to the proposed site or sites.
- b. We will prepare legal descriptions and plats to facilitate the District's acquisition of easements for the proposed pipeline alignment that are outside existing easement limits. We have included a budget of \$10,000 for potential right-of-way acquisition consultation with our sub-consultant Hamner, Jewell and Associates in the event their services are needed.
- c. We will coordinate potholing with District staff to document potholing activities are surveyed. District will provide pothole contractor.
- d. We will establish survey ground control for aerial mapping using NAD83 coordinates and NAVD88 county benchmark elevations.

Deliverable: Cannon will provide the aerial photography, and the topographical mapping to the District electronically on a thumb drive, and provide original files, searchable PDF, and AutoCAD formats.

2A Phase F: Geotechnical Investigation

We will retain the services of Yeh & Associates, Inc. to prepare a general geotechnical engineering investigation for the proposed water and wastewater pipe replacements throughout the extents of the project to provide prospective bidders and the contractor with information about the type of material they can expect during construction.

Phase G: Final Plans and Specifications

Cannon will provide final engineering design services and prepare construction estimates, construction plans, and technical specifications (PS&E) suitable to be inserted into District standard contract documents for distribution to contractors. PS&E services will include:

- Incorporating supplemental field, topographic and control surveys as necessary to prepare final construction documents.
- Incorporating geotechnical investigations and reports based on the locations evaluated in the approved PDR.
- Completing engineering, surveying, analysis and investigation.
- Coordinating with known utilities required to confirm horizontal and vertical conflicts are identified and resolved through design or relocations.
- Identifying pothole locations. Field locate and plot pothole information will be provided by District's pothole contractor.
- Preparing design calculations and completing plan preparation, technical specification preparation, engineer's cost estimates, and other appropriate engineering services necessary to provide complete contract documents ready for public bid.

We will prepare a separate set of plans for each pipeline replacement project. We will provide a single set of project specifications that covers both pipeline replacement projects and a single set of contract documents. The contract documents will have a separate bid form for each pipeline project. We acknowledge the District reserves the right to bid and award separate contracts or any combination which best meets the needs of the District. Our plans will be prepared in AutoCAD. We acknowledge that the plans, contract document and specification formats, templates, and standards will be approved by CCSD. Plan template will conform to CCSD Plans and will be 22" x 34".

	Durau dura Na	Description
Sheet No.	Drawing No.	
1	G-1	Title Sheet, Sheet Index, Vicinity Map, Location Map, Signatures
2	G-2	General Notes, Legend, Abbreviations, Symbols
3	G-3	Geotechnical Borings and Pothole Tables
4	C-1	Survey Boundary Map and Project Layout
5	C-2	14-inch Water Pipeline – Plan and Profile - 1
6	C-3	14-inch Water Pipeline – Plan and Profile - 2
7	C-4	14-inch Water Pipeline – Plan and Profile - 3
8	C-5	Typical Details – 1
9	C-6	Typical Details – 2
10	C-7	Construction Methods and Connection Details – 1
11		
11	C-8	Construction Methods and Connection Details – 2
WASTEWA	TER PIPELINE	
WASTEWA Sheet No.	TER PIPELINE Drawing No.	Description
WASTEWA Sheet No.	TER PIPELINE Drawing No. G-1	Description Title Sheet, Sheet Index, Vicinity Map, Location Map, Signatures
WASTEWA Sheet No.	TER PIPELINE Drawing No.	Description Title Sheet, Sheet Index, Vicinity Map, Location Map, Signatures General Notes, Legend, Abbreviations, Symbols
WASTEWA Sheet No. 1 2	TER PIPELINE Drawing No. G-1 G-2	Description Title Sheet, Sheet Index, Vicinity Map, Location Map, Signatures
WASTEWA Sheet No. 1 2 3	TER PIPELINE Drawing No. G-1 G-2 G-3	Description Title Sheet, Sheet Index, Vicinity Map, Location Map, Signatures General Notes, Legend, Abbreviations, Symbols Geotechnical Borings and Pothole Tables
WASTEWA Sheet No. 1 2 3 4	TER PIPELINE Drawing No. G-1 G-2 G-3 C-1	Description Title Sheet, Sheet Index, Vicinity Map, Location Map, Signatures General Notes, Legend, Abbreviations, Symbols Geotechnical Borings and Pothole Tables Survey Boundary Map and Project Layout
WASTEWA Sheet No. 1 2 3 4 5	TER PIPELINE Drawing No. G-1 G-2 G-3 C-1 C-2	Description Title Sheet, Sheet Index, Vicinity Map, Location Map, Signatures General Notes, Legend, Abbreviations, Symbols Geotechnical Borings and Pothole Tables Survey Boundary Map and Project Layout 12-inch Wastewater Pipeline – Plan and Profile - 1
WASTEWA Sheet No. 1 2 3 4 5 6	TER PIPELINE Drawing No. G-1 G-2 G-3 C-1 C-2 C-3	Description Title Sheet, Sheet Index, Vicinity Map, Location Map, Signatures General Notes, Legend, Abbreviations, Symbols Geotechnical Borings and Pothole Tables Survey Boundary Map and Project Layout 12-inch Wastewater Pipeline – Plan and Profile - 1 12-inch Wastewater Pipeline – Plan and Profile - 2
WASTEWA Sheet No. 1 2 3 4 5 6 7	TER PIPELINE Drawing No. G-1 G-2 G-3 C-1 C-2 C-3 C-4	Description Title Sheet, Sheet Index, Vicinity Map, Location Map, Signatures General Notes, Legend, Abbreviations, Symbols Geotechnical Borings and Pothole Tables Survey Boundary Map and Project Layout 12-inch Wastewater Pipeline – Plan and Profile - 1 12-inch Wastewater Pipeline – Plan and Profile - 2 12-inch Wastewater Pipeline – Plan and Profile - 3
WASTEWA Sheet No. 1 2 3 4 5 6 7 8	TER PIPELINE Drawing No. G-1 G-2 G-3 C-1 C-2 C-3 C-4 C-5	Description Title Sheet, Sheet Index, Vicinity Map, Location Map, Signatures General Notes, Legend, Abbreviations, Symbols Geotechnical Borings and Pothole Tables Survey Boundary Map and Project Layout 12-inch Wastewater Pipeline – Plan and Profile - 1 12-inch Wastewater Pipeline – Plan and Profile - 2 12-inch Wastewater Pipeline – Plan and Profile - 3 Typical Details – 1

Our plans will include profiles with tie-in details. We will perform complete utility research of known and abandoned utilities that are identified and will show pertinent information on the plans. We will coordinate potholing with the utility company and CCSD. CCSD will provide the potholing contractor as stated in "Topographic Survey" above. We will submit final plans to utility companies and secure a final letter or other method of approval from the utility company.

Plan cover sheets will include a detailed materials list. We will provide a plan and narrative construction sequencing that will minimize customer outages. We will incorporate the District's customers requirement of not being without water overnight, on weekends and holidays, or for more than three (3) hours (total) on any day into the specifications. Plans, Specifications, and Cost Estimates will be submitted to CCSD for review and comment in three separate submittal packages: 65%, 95%, and 100% complete. The 65% submittal will include as a minimum: cover sheet, plan and profile sheets with known utilities, and a detailed cost estimate. The 95% submittal will be a complete submittal including plans, a single volume of specifications, contract documents, and an updated detailed cost estimate. The District will review the submittals and provide comments. We will incorporate comments and provide a final 100% complete set, signed by the licensed civil engineer in charge of the project.

2A Phase H: Assistance During Bidding

Cannon will provide assistance to CCSD during the bidding phase of the project as described below.

Task H.1 Pre-Bid Meeting – We will attend the pre-bid meeting with prospective bidders and provide technical support to District staff relative to immediate contractor questions.

Task H.2 Respond to Bidder Questions – We will respond to any pertinent technical questions from the contractors during the bidding period. We will maintain a log and notes on contact and responses.

Task H.3 Bid Evaluation – We will assist CCSD in review of the bids and in bid evaluation to recommend the lowest, responsive, responsible bidder as the construction contractor.

Phase I: Assistance During Construction and Project Close-Out

Cannon will provide assistance to CCSD during the construction phase of the project to help the contractor understand the technical aspects of the design and design changes. We acknowledge that CCSD will perform the on-site inspection, submittal and payment request review, perform final inspection, and file notice of completion. Our assistance will include:

Task I.1 Respond to RFI(s) – We will respond to Requests for Information (RFIs) from contractor(s) or permit agencies (20 anticipated).

Task I.2 Shop Drawings/Submittals – We will review and approve specialized submittals as requested by CCSD (five special submittals anticipated).

Task I.3 Change Order Review and Processing – We will assist the District in the preparation of change orders or clarification drawings, prepare an estimate of the cost of the change order, and assist CCSD in negotiation of the change order. We will maintain drawing revisions in AutoCAD of plan clarifications and/or modifications that occur during construction (five anticipated).

Task I.4 Site Visits – We anticipate conducting three site visits to observe key milestone activities as requested by CCSD.

Task I.5 Record Drawings – We will incorporate hard copies of the project record drawings and field notes provided by CCSD into the final AutoCAD drawings, note the "Project Record Drawing," and date in the revision block with the revision number. Changes will be noted with the revision number.

Qualifications and Experience

We have worked within the County of San Luis Obispo for over 40 years on projects such as the Nipomo Community Services Blacklake Sewer Consolidation, Design and Engineering Services for City of Morro Bay Lift Station 1 Force Main, and City of Paso Robles S. River Road Sewer Abandonment and Lift Station No. 8 Force Main. We have provided an overview of our experience in **Tables 2 and 3** on pages 18-19, and references in Exhibit A on page 26.

We are Water Experts

We have selected key staff who are not just experts with potable water, recycled water, and sanitary sewer systems, but also have a long history of teaming on water projects that have enabled them to fine-tune their collaboration and coordination to deliver successful projects on time and within budget.

TEAM STATISTICS

LF of pipeline design years of design experience

design engineers

Areas of Expertise

We offer expertise in these areas relevant to your project:



Water and Wastewater Line Main Replacements



Aerial and Ground Topographic Survey



Reports, Studies, and Hydraulic Analyses



Bidding and Construction Support Services

Throughout this project, Cannon exceeded the City's expectations. They were responsive and reliable, and provided a creative design to overcome potential obstacles while keeping the project on time and within budget.

> Ditas Esperanza, Capital Projects Engineer City of Paso Robles



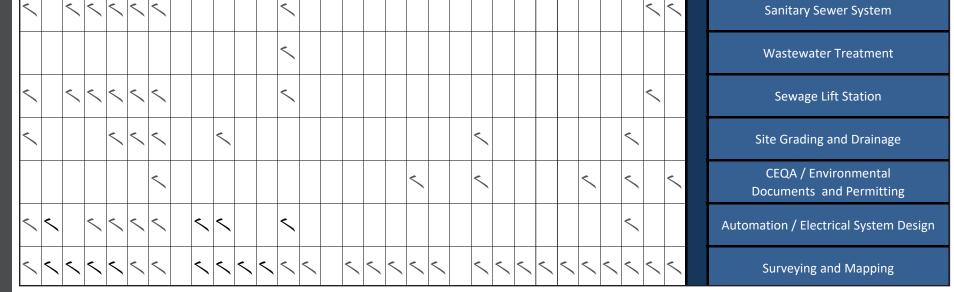
Financial Stability

We continue to be a growing, financially stable organization, and are proud of the good credit rating we have earned from Dunn & Bradstreet. Cannon has never been debarred, suspended or otherwise declared ineligible to contract by any Federal, State or local public agency. Our average annual revenue for the past five years is \$21 million. We have provided engineering design services on project construction costs from a few thousand to \$300 million.

Image: State of the state	Public Works Yard Recycled Waterline Extension, Glendale, CA Nipomo Community Services District Blacklake Sewer Consolidation, Nipomo, CA 13th Street Gravity Sewer Main Replacement and Lift Station No. 5 and Force Main Project, Paso Roble Tank Farm Sewer and Force Main, San Luis Obispo, CA Highway 246 Lift Station Upgrade, Santa Ynez, CA Seaside Wastewater Force Main Project, Ventura, CA Vineyard Conversion and Irrigation Pipeline, McFarland, CA		Public Works Yard Recycled Waterline Extension, Glendale, CA Nipomo Community Services District Blacklake Sewer Consolidation, 13th Street Gravity Sewer Main Replacement and Lift Station No. 5 a Tank Farm Sewer and Force Main, San Luis Obispo, CA Highway 246 Lift Station Upgrade, Santa Ynez, CA Seaside Wastewater Force Main Project, Ventura, CA	Public Works Yard Recycled Waterline Extension, Glendale, CA Nipomo Community Services District Blacklake Sewer Consolidation, 13th Street Gravity Sewer Main Replacement and Lift Station No. 5 a Tank Farm Sewer and Force Main, San Luis Obispo, CA Highway 246 Lift Station Upgrade, Santa Ynez, CA	Public Works Yard Recycled Waterline Extension, Glendale, CA Nipomo Community Services District Blacklake Sewer Consolidation, 13th Street Gravity Sewer Main Replacement and Lift Station No. 5 a Tank Farm Sewer and Force Main, San Luis Obispo, CA	Public Works Yard Recycled Waterline Extension, Glendale, CA Nipomo Community Services District Blacklake Sewer Consolidation, 13th Street Gravity Sewer Main Replacement and Lift Station No. 5 a Tank Farm Sewer and Force Main, San Luis Obispo, CA	Public Works Yard Recycled Waterline Extension, Glendale, CA Nipomo Community Services District Blacklake Sewer Consolidation, 13th Street Gravity Sewer Main Replacement and Lift Station No. 5 a	Public Works Yard Recycled Waterline Extension, Glendale, CA Nipomo Community Services District Blacklake Sewer Consolidation,	Public Works Yard Recycled Waterline Extension, Glendale, CA Nipomo Community Services District Blacklake Sewer Consolidation,	Public Works Yard Recycled Waterline Extension, Glendale, CA			3 Water Pump Station. Simi Vallev. CA	Recycled Water Pump Station Upgrade, Simi Valley, CA	West Simi Valley Water Reycling Project, Simi Valley, CA		San Luis Obispo Water Reuse Proiect. San Luis Obispo. CA	Fire Camp No. 19 Sewage Connection Lines and Other Water System Improvements, LACDPW, Azusa, (Jed Smith Pipeline Replacement, Las Virgenenes Municipal Water District, Hidden Hills, CA	7433 Distribution Main Replacement, Norwalk, CA	Design, Engineering, and Construction Support for Water Main Replacements, Beverly Hills, CA	Design and Construction Management Services for Water Main Replacements, Santa Monica,	Design for Ulympic water i ransmission Main, Santa Monica, CA		Design and Environmental Convince for Sweetwater Waterline Civic I	Los Angeles Avenue Water Line Replacement, Simi Valley, CA	Elizabeth Lake Road 30-inch Transmission Main, Palmdale, CA	Design and Engineering Services for Camarillo Spring Golf Course Waterline Replacement, Camarillo, C.	Design and Engineering Services for Lion Street Water Main, Casitas Municipal Water District, Ojai, CA	Montecito Water District Highline Transmission Main Repairs, Montecito, CA	Waterline Replacement for North Vandenberg Air Force Base, Lompoc, CA	Professional Engineering Services for Obispo Street Waterline, Guadalupe, CA	Leanna Drive Water Main Creek Crossing, Arroyo Grande, CA	Monterey street water Main Replacement, san Luis Obispo, CA		Thunderhird Wells 16 Water Line Paso Robles CA	S. River Road Sewer Abandonment and Lift Station No. 8 Force Main Extension, Paso Robles, CA	Lift Station 1 Force Main Design, Morro Bay, CA	Potable, Recycled, and Wastewater Resources	Sewer/Wastewater Pipeline Project		Recycled Water Project	Potable Water Pipeline Project	Project Key					24		Table 2: Pipeline Projects
S S								d Force Main Project, Paso Robies, CA		ipomo, CA								nprovements, LACDPW, Azusa, CA	ict, Hidden Hills, CA		ements, Beverly Hills, CA	ements, Santa Monica, CA			provements Maliku CA			Prline Replacement, Camarillo, CA	unicipal Water District, Ojai, CA	ito, CA	, CA	upe, CA					xtension, Paso Robles, CA														
Image: Solution of Probable Construction Cost (OPCC) Image: Solutio of Probable Construction Cost (OPCC) <		<	./	<	<	`	<	<		<	<	<	<	<	<	<	~	<	<	<	<	<	<	<		<	<	<	<	<		<	<	<	<		<	\leq			Сс	onc	ept	:ua	1/	Pre	lim	inary	/ Des	sign	
1 1		<	. /	<	<	`	<	<		<	<	<	<	<	<	<	< 	<	<	<	<	<	<	<		<	<	<	<	<		<	<	<	<		<	<						F	-in:	al D)esi	gn			
Image: Solution of the second sec		<	. /	<	<	`	<	<		<	<	<	<	<	<	<	<	<	<	<	<	<	<	<		<	<	<	<	<		<	<	<	<		<	<										·			
Support		<	. /	<	<	`	<	<		<	<	<	<	<	<	<	<	<	<	<	<	<	<	<		<	<	<	<	<	<u> </u>	<	<	<	<		<	<							(OP	CC)				
Image: Solution of the second seco	•	<	. \	<	<	`	<	<		<						<	<				<	<	<	<			<	<	<	<		<u> </u>	<		<		<	<		cons	tri	ICTI	on	IVI					Eng	inee	riñ
Image: Solution of the state of the sta					<	`	<	<		<				<							<	<	<	<				<	<	<		<	<		<			<			Fac	ilit	y U	lpg	rac	des	/ In	npro	vem	ents	
Image: Second		<	. /	<			<	<		<	<			<	<	<	<	<	<	<	<	<	<	<		<	<	<	<	<		<	<	<	<		<	<													
							<	<		<	<				<	<	<				<	<	<	<				<	<			<	<		<		<	<		T	rer	ich	less	s T					nstru	ictio	n
Image: Second				<			<	<		<	<				<	<	· \				<	<	<	<		<	<	<	<	<	<u> </u>		<	<	<		<						A	lig	nm	ient	t An	alysi	s		
		<		\leq	<		<		4	\leq				<				<		Ì									1						<		<					H	vdr	211	lic	10.					

CCSD Water and Wastewater Pipeline Replacement Project

ing



Cannon

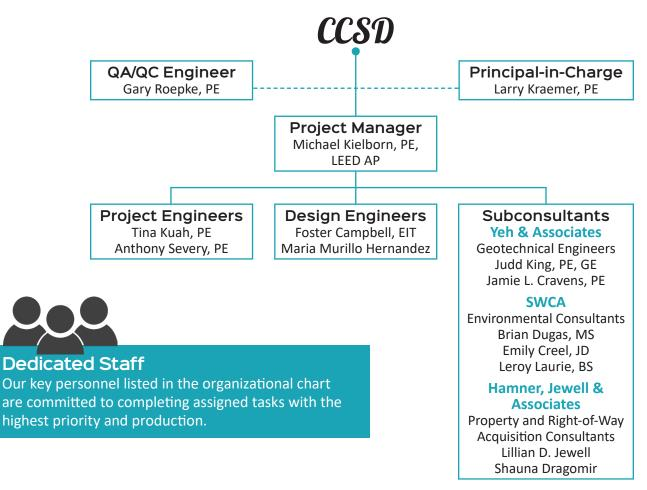
Leanna Street Water Replacement - Creek Crossing, Arroyo Grande Sulphur Springs Waterline - 101 Freeway Crossing, Paso Robles, CA Price Canyon Pipeline, Arroyo Grande, CA Pedernales Pipeline, Santa Barbara, CA Tower Road Wellhead and Pipeline, Paso Robles, CA	Leanna Street Water Replacement Sulphur Springs Waterline - 101 Fre Price Canyon Pipeline, Arroyo Gran Pedernales Pipeline, Santa Barbara	Leanna Street Water Replacement Sulphur Springs Waterline - 101 Fre Price Canyon Pipeline, Arroyo Gran	Leanna Street Water Replacement Sulphur Springs Waterline - 101 Fre	Leanna Street Water Replacement		30" Effluent Pipeline, Delano, CA	Union Pacific Railroad Sewer Cross	Elizabeth Lake Road Trunk Sewer, Sections 2, 3, 4 and 5, Palmdale, CA	Sanitary Sewer - Avenue I, 50 th Stre	21-inch Trunk Sewer 60th Street W	Sewer Rehabilitation, Camarillo, CA	Los Angeles Avenue, Madera Road	Sewer Main Rehabilitation, Paso Robles, CA	Sewer Main Upgrades, Paso Robles, CA	Templeton Interceptor Line Lift Sta	Highway 1/13th Street Drainage Improvement Project, Oceano, CA	Highway 184 Weedpatch Sewer, Bakersfield, CA	Tank Farm Road/Broad Street Grav	Highway 246 Sewer Replacement Project, Santa Ynez, CA	San Juan Grade Road Sewer Project, Salinas, CA	Zanja de Cota Creek Sewer Protecti	Thunderbird Waterline, Paso Robles, CA	Atascadero Creek Sewer Siphon Replacement, Atascadero, CA	Table 3: Pipeline Permitting Experience
. CA , Paso Robles, CA	ß		de, CA	eway Crossing, Paso Robles, CA	Leanna Street Water Replacement - Creek Crossing, Arroyo Grande, CA		Union Pacific Railroad Sewer Crossing Replacement Project, Paso Robles, CA	ections 2, 3, 4 and 5, Palmdale, CA	Sanitary Sewer - Avenue I, 50 th Street West to 90 th Street West, Lancaster, CA	21-inch Trunk Sewer 60th Street West, Avenue J-12 to Avenue K, Lancaster, CA		Los Angeles Avenue, Madera Road and Lysander Avenue Sewer Trunk Rehabilitation, Simi Valley, CA	bles, CA	CA .	Templeton Interceptor Line Lift Station and Sewer Reach, Paso Robles, CA	provement Project, Oceano, CA	kersfield, CA	Tank Farm Road/Broad Street Gravity Sewer and Forcemain, San Luis Obispo, CA	roject, Santa Ynez, CA	; Salinas, CA	Zanja de Cota Creek Sewer Protection Measures/Creek Restoration, Santa Ynez, CA	5, CA	olacement, Atascadero, CA	Experience
Encroachment Permit Construction	Encroachment Permit	Encroachment Permit Encroachment Permit Encroachment Permit Streambed Alteration Permit	Minor Use Permit Utility Agreement Encroachment Permit Streambed Alteration Permit Nationwide Permit 401 Certification	Encroachment Permit Encroachment Permit	Nationwide Permit Nationwide Permit Streambed Alteration Permit 401 Certification	Encroachment Permit Underground Classification Permit	Encroachment Permit	Encroachment Permit	Encroachment Permit	Encroachment Permit	N/A	Encroachment Permit	N/A	N/A	N/A	Encroachment Permit	Encroachment Permit	Encroachment Permit Encroachment Permit	Encroachment Permit Encroachment Permit	Encroachment Permit Encroachment Permit	Nationwide Permit Nationwide Permit Streambed Alteration Permit 401 Certification	Nationwide Permit Nationwide Permit Streambed Alteration Permit 401 Certification	Nationwide Permit Nationwide Permit Streambed Alteration Permit 401 Certification	Type of Permit
DOT Federal Aviation Agency City of Paso	DOT	County of Santa Barbara Caltrans Southern Pacific RR	County of San Luis Obispo Union Pacific RR Union Pacific RR Department of F&G ACOE RWQCB	City of Paso Robles CalTrans	USACE US Fish and Wildlife Department of F&W RWQCB	County of Kern OSHA Mining and Tunneling Unit	UPRR	LA County Sanitation District No. 20	City of Lancaster	City of Lancaster	City of Camarillo	City of Simi Valley	N/A	N/A	N/A	CalTrans	CalTrans	City of San Luis Obispo CalTrans	County of Santa Barbara CalTrans	County of Monterey City of Salinas	ACOE US Fish and Wildlife Department of F&G RWQCB	ACOE US Fish and Wildlife Department of F&G RWQCB	ACOE US Fish and Wildlife Department of F&G RWQCB	Agency
Runwav Creek	,	N/A N/A Rail Road Creek Roadwav	Creek Creek, RR Creek Creek Creek Creek	Highway Highway	Creek Creek Creek Creek	Highway Highway	Railroad	DWR Aqueduct Siphons	N/A	N/A	N/A	N/A	N/A	N/A	N/A	Highway	Highway	Creek Highway	Highway Highway	Creek Creek	River River River River	River River River River	River River River River	Type of Crossing (Creek, RR, NA)
Jack and Bore		Multiple Methods	Directional Drilling	Directional Drilling	Directional Drilling	Jack and Bore	Jack and Bore	Open Cut and Trench	Open Cut and Trench	Open Cut and Trench	CIPP sewer repairs and Open Cut and Trench	Hobas FRPMP 24" slip lining	Trench / Liner	Open Cut and Trench	Pipe Burst	Open Cut and Trench	Open Cut and Trench	Bridge Span and Jack and Bore	Cured-in-Place Pipe	Bridge Span	Open Cut	Directional Drilling	Directional Drilling	Type of Construction

CCSD Water and Wastewater Pipeline Replacement Project

۲	٩	۲	٢	۲	۲	۲	۲	۲	٢	۲		۲				۲	۲		٩	۲	۲	۲	<	Permitting
٢	۲	٢	٢	٢	٢	٢	٩	٢	٢	٢	٢		٩	٩	۲		٢	٢	٢	٦	٢	٢	×	CM and/or Engineering Support

Cannon

24 Key Personnel Organizational Chart



Availability

Cannon's current and anticipated workload allows us to completely and comprehensively fulfill the engineering design services for the water and wastewater pipeline replacements for CCSD. With offices in San Luis Obispo, Ventura, Los Angeles, and Irvine, we provide services for many clients throughout Central and Southern California and we understand the importance of meeting project schedules and deliverable deadlines.

Our long-standing relationships with multiple public agencies in the County of San Luis Obispo means that we thoroughly understand local regulations. As a multidisciplinary firm, our team is able to provide integrated services that offer creativity, efficiency, and a high-level of technical expertise that will provide valuable resources for facilitating our design services for CCSD. Our key team members work out of our San Luis Obispo office and are capable of meeting within short notice to assist with each need or request.



Resumes

Professional Registration

- Registered Civil Engineer, California, No. 70112
- LEED Accredited
 Professional

Certifications

- National Association of Sewer Service Companies PACP, MACP, and LACP Certified
- Horizontal Directional Drilling Inspector

Education

 Bachelor of Science, Civil Engineering, Loyola Marymount University, Los Angeles, California

Professional Affiliations

- American Society of Civil Engineers
- Association of Water Agencies of Ventura County
- California Water Environment Association

Michael Kielborn, PE, LEED AP Project Manager

Mr. Kielborn has specialized in management and design for water and wastewater planning; water supply, storage, and distribution; and sewer system engineering since 2001, primarily working in underground utility construction and municipal infrastructure improvements. He is a certified horizontal directional drilling inspector and provides assistance with project/ field inspection, cost estimation, coordination, and scheduling. Mr. Kielborn has developed excellent project management, cost estimation, in-field engineering management, inspection, coordination, and scheduling abilities for multi-million-dollar projects.

Blacklake Sewer Consolidation, Nipomo Community Services District, Nipomo, California: The Blacklake Sewer System Consolidation Project consisted of designing a new 160 gpm sewer lift station; 22,000 LF of new 6-inch sewer force main; and the decommission, demolition, and site restoration of the existing Blacklake water reclamation facility. Design also included SCADA, pavement surfacing and an access road, odor control, electrical design, and survey. The schedule allotted 1.5 years for design and 1.5-years for construction support and the permitting schedule. Mr. Kielborn served as Civil Engineer on this project.

Select Project Experience

Mr. Kielborn has served as Civil Engineer or Project Manager on the following projects:

- Oceano Community Services District, Lagoon Waterline Break, Oceano, California
- Design and Engineering Services for Lion Street Water Main, Casitas Municipal Water District, Ventura, California
- Valves and Appurtenances Replacement (Ventura Street Waterline), Casitas Municipal Water District, Ventura, California
- Rice Bridge Replacement, Casitas Municipal Water District, Ventura, California
- Montecito Water District Highline Transmission Main Repairs, Montecito, California
- Camarillo Springs Golf Course Waterline Replacement, Camarillo, California
- Design and Engineering Services for City of Morro Bay Lift Station 1 Force Main, Morro Bay, California
- City of Paso Robles S. River Road Sewer Abandonment and Lift Station No. 8 Force Main Extension, Paso Robles, California
- City of Paso Robles Lift Station No. 5 and 13th Street Sewer Main Upgrades, Paso Robles, California

26 Professional Registration

• Registered Civil Engineer, California, No. 44813

Education

- Master of Science, Civil Engineering, Water Resources, California State University, Long Beach, California
- Bachelor of Science, Agricultural Engineering, California Polytechnic State University, San Luis Obispo, California
- Certified Master Modeler in Haestad Methods, WaterCad, StormCad, Pondpack software

Professional Registration

• Registered Civil Engineer, California, No. 48693

Education

 Bachelor of Science, Civil Engineering, Iowa State University, Ames, Iowa

Professional Affiliations

- Association of Water Agencies of Ventura County American Water Works Association
- Southern California Water Utilities Association
- City and County Engineers Association

Larry Kraemer, PE Principal-in-Charge

Since 1986, Mr. Kraemer has developed extensive civil and environmental engineering experience within the public sector. He has served as a senior engineer for complex engineering projects dealing with wastewater and water resources. As Director of Cannon's Public Infrastructure division, his duties and responsibilities include technical oversight of design, construction, and master planning projects as well as construction contract administration and management for bridges, pipelines, dams, wells, and pump stations. Mr. Kraemer is adept at managing challenging or complex projects due to his astute troubleshooting skills, keen attention to detail, and innovative approach for efficient design.

Select Project Experience

Mr. Kraemer has served as Principal-in-Charge or Project Manager on the following projects:

- Blacklake Sewer Consolidation, Nipomo Community Services District, Nipomo, California
- Design and Engineering Services for City of Morro Bay Lift Station 1 Force Main, Morro Bay, California
- Seaside Force Main Project, Ventura, California
- Design and Engineering Services for Lion Street Water Main, Casitas Municipal Water District, Ventura, California
- City of Ventura Sewerline Replacement Project, Ventura, California

Gary Roepke, PE QA/QC Engineer

Gary Roepke, PE brings more than 40 years of experience in engineering and design for water resources. He has been the project manager for municipal, industrial, commercial, and military facility projects involving water treatment, water supply, transmission, and distribution systems; drainage and flood control systems; wastewater collection and pumping systems; and recycled water systems.

Select Project Experience

Mr. Roepke has served as QA/QC Engineer on the following projects:

- Seaside Force Main Project, Ventura, California
- Design for Golf Course Well No. 7, Ventura, California
- Design, Equipping, and Related Site Work for Moun Nos. 2 and 3, Ventura, California
- Calleguas-Las Virgenes Municipal Water District Interconnection Project, Calabasas, California
- Jim Bridger Road Water Main Replacement, Las Virgenes Municipal Water District, California
- Design for Tucker Street Water Distribution Pipeline and Well Discharge Main, Compton, California



Cannon

2A

27 Professional Registration

 Registered Civil Engineer, California, No 82551

Education

- Bachelor of Science, Civil Engineering, California Polytechnic State University, San Luis Obispo, California
- H2ONet Certified
 Water Distribution
 Modeler

Professional Affiliations

 American Society of Civil Engineers -President Elect: Central Coast Chapter

Professional Registration

• Professional Civil Engineer, California, No. 70876

Education

 Bachelor of Science, Civil Engineering, University of California, Los Angeles, California

Professional Affiliations

- American Society of Civil Engineers
- American Water Works
 Association

Anthony Severy, PE Project Engineer

Since 2006, Mr. Severy has provided engineering services for public improvement, energy, survey, and automation and controls projects. Mr. Severy will lead the design team with responsibility for the majority of initial design, plan preparation, development of technical specifications and estimates, and data compilation. In addition, he provides field observation and generates reports; conducts project research; delivers communications to clients, agencies, and vendors; and provides calculations and modeling services. He will provide engineering design work that involves conventional practices, as well as complex features such as conflicting design needs, innovative solutions where conventional methods are unsuitable, and difficult coordination requirements.

Select Project Experience Summary

Mr. Severy has served as Project Engineer on the following projects:

- Seaside Force Main Project, Ventura, California
- Design and Construction Management for Monterey Street Water Main Replacement, San Luis Obispo, California
- Lift Station No. 5 and 13th Street Sewer Main Upgrades, Paso Robles, California
- Design for Santa Ynez Community Services District Sewer Main Repairs, Santa Ynez, California
- Water and Sewer Master Plan Update, Nipomo Community Service District, California
- Design for El Camino Real Gravity Sewer Extension and Replacement, Atascadero, California

Tina Kuah, PE Project Engineer

Ms. Kuah has more than 19 years of experience providing project engineering services. Her experience ranges from transportation, including streets and bridges; water and wastewater; education and development; emergency generators; and master planning projects. She has worked with numerous agencies and municipalities throughout California.

Select Project Experience Summary

Ms. Kuah has served as Project Engineer on the following projects:

- Engineering Design and Construction Management Services for the Murphy Reservoir Replacement Project, Whittier, California
- Design, Engineering, and Construction Support for Water Main Replacements, Beverly Hills, California
- Design and Construction Management Services for Calleguas-Las Virgenes Municipal Water District Interconnection, Calabasas, California
- Design for Avenue K 36-inch Transmission Main, Los Angeles County Water Works District No. 40, Lancaster, California

Cannon

28 Professional Registration

• Engineering-in-Training (EIT)

Education

- Master of Science, Civil and Environmental Engineering, California Polytechnic State University, San Luis Obispo, California
- Bachelor of Science, Civil Engineering, California Polytechnic State University, San Luis Obispo, California
- H2ONet Certified Water
 Distribution Modeler

Professional Affiliations

• American Society of Civil Engineers – Past President Elect: Central Coast Chapter

Education

• Bachelor of Science, Civil Engineering, Chico State University, Chico, California

Professional Affiliations

• American Society of Civil Engineers

Foster Campbell, EIT Design Engineer

Mr. Campbell is a Civil Design Engineer within the Public Infrastructure Department at Cannon. He has provided design support on projects including street improvements, utility coordination, sediment removal, and demolition. In addition to his design work, Mr. Campbell has provided analysis on data collected in the field and has been able to determine trends that have been essential for himself and others to make critical decisions in a multitude of projects.

Select Project Experience Summary

Mr. Campbell has served as Design Engineer on the following projects:

- Design and Engineering Services for City of Morro Bay Lift Station 1 Force Main, Morro Bay, California
- City of Guadalupe Professional Engineering Services for the Obispo Street Waterline, Guadalupe, California
- Capital Improvement Projects for Wastewater Reclamation Facility Improvement Projects, Soledad, California
- Design and Engineering Services for Lion Street Water Main, Casitas Municipal Water District, Ventura, California
- Design and Engineering Services for Camarillo Spring Golf Course Waterline Replacement, Camarillo, California



Ms. Murrillo Hernandez is a Civil Design Engineer whose experience includes recycled water distribution, flood control, sewer collection system rehabilitation, pipeline replacements, and storm drain mapping. She has worked with several divisions within the County of Santa Barbara, including the Public Works Transportation Division, Flood Control Division, and Project Cleanwater.

Select Project Experience Summary

Ms. Murillo Hernandez has served as Design Engineer on the following projects:

- City of Paso Robles, Design Services for Waterlines at Sherwood Acres Neighborhood, Paso Robles, California
- City of Santa Maria Water Supply Well No. 15 Design Project, Santa Maria, California
- County of Kern Animal Shelter Sewer Upgrade, Bakersfield, California
- Engineering Design Services for Orange Grove Avenue / Vicinity Water Main Replacement, Whittier, California
- City of Beverly Hills Sewer System Management Plan Update, Beverly Hills, California



24

Cai	гę
nnor	es ar
n's R	re ba
ein	asec
۱burs	re based on
nbursable Expenses incurre	Fees are based on Cannon's current Fee Schedule. Staff bil
Ξ×	non
pens	JO S.
penses incurred	Irren
ncur	t Fe
red	rent Hee Schedule.
in co	ined
onne	ule.
ctio	Stat
ר wit	edule. Staff billing rates are subject to annu
vith this Proj	ing r
is Pr	ates
ojec	are
t ma	dus
nay include in	Ject
clud	to a
e inc	snuu
cider	aling
ntal	orea
tal and ou	nual increases with
out-	with
of-po	In th
ocke	e ra
texp	nges
bens	out
incidental and out-of-pocket expenses inclu	ranges outlined in i
ncluc	Int
ding	ne r
luding but not limite	silling rates are subject to annual increases within the ranges outlined in the Fee Schedule.
not li	iche
imite	dule
å to	
: cos	
sts fo	
or pc	
ostaç	
Je, s	
shipp	
ving,	
2	
Ð	
ernigh	
ernight co	
ght o	
pht courier, re	
pht courier, reprodu	
pht courier, repro	
pht courier, reproduction s	
t courier, reproduct	
pht courier, reproduction s	
t courier, reproduction services, plo	
tht courier, reproduction services, p	
t courier, reproduction services, plottin	
tht courier, reproduction services, plotting, photocc	
tht courier, reproduction services, plotting, photo	
tht courier, reproduction services, plotting, photocopie	
th courier, reproduction services, plotting, photocopies, parkin	
th courier, reproduction services, plotting, photocopies, parkin	
th courier, reproduction services, plotting, photocopies, parking fe	
th courier, reproduction services, plotting, photocopies, parking fe	
th courier, reproduction services, plotting, photocopies, parking fe	

annon's Reimbursable Expenses incurred in connection with this Project may include incidental and out-of-pocket expenses including but not limited to: costs for postage, shipping, overnight courier, reproduction services, plotting, photocopies, parking fees and tolls, i	es are based on Cannon's current Fee Schedule. Staff billing rates are subject to annual increases within the ranges outlined in the Fee Schedule.

				Ċ,	Cannon					Cuboone	-14			
	Principal In Si	Senior Principal Princ	Principal Engineer Senior A	ssociate	er(s)	Engineering Director of	f Senior Land	d Two-Man Survey			e [']		Reimbursables	•
			0	neer			-		Yeh	SWCA		H&J		Iotal
TASKS Hourly Rate	\$254	\$234 Hre Coet Hre	\$222 Const Hrs	\$199 Cost Hrs	\$144 Cost Hrs	\$105 \$212	I No	Hre Cost		_			Cost Hrs	Cost
SE A - Project Coordination, Management, and Admir	-		_	Ļ	L	-		-	-	-	-	-	_	
A.1 Kickoff and Monthly Progress Meetings A 2 Weekly Progress Undates	96	24 \$5,616 12 40 \$9.360	\$2,664 12	\$2,388 12	\$1,728 12 20	\$1,260 4	\$848 \$424		\$1,320	320 \$2,640		\$500	\$500 100	\$25,560
	4				20	1							60	\$11,460
Subtotal	15 \$3,810 15 39 \$9,906 119	\$	\$3,330 \$5,994 12	\$2,388 12	\$1,728 52	\$5,460 6 \$1,	\$1,272		\$1,320	20 \$2,640		\$500	\$750 45 \$1,250 267	\$11,400 \$60,304
ering Evaluation and					-									
B.1 Review Previous Studies and Reports B.2 Utility Research and Coordination	4 \$1,016 2 \$508	12 \$2,808 12 4 \$936 8	\$2,664 12 \$1,776	\$2,388	\$1,152 8	\$840 \$840					_	_	\$500 30	\$9,716 \$5,712
	\$1,016	\$1,872			\$5,760								52	\$8,648
B.4 Preliminary Alignment Analysis B.5 Hydraulic Analysis			\$3,552 16 \$1,776 16	\$3,184 24 \$3,184	\$3,456 4	\$420							30	\$15,372 \$6,404
Preliminary Design Report (PDR)	\$2,032			\$7,960 40		\$1,680								\$23,202
Subtotal	24 \$6,096 60	0 \$14,040 52	\$11,544 84	\$16,716 112	\$16,128 36	\$3,780							\$750 368	\$69,054
PHASE C - Environmental				-	-			-				-	-	
C:1 CEQA Compliance										\$48,560.00				\$48,560
										\$21,720.00				\$21,720
Subtotal										\$103,280				\$103,280
PHASE D - Permitting														
D.1 County of SLO, Land Use Application D.2 CSWROB. DDW. Permission to Oberate	1 \$254 1	\$234 4	\$888 4			\$840				\$3,300			26	\$3,300 \$4.164
	1 \$254 1	\$234 4	\$888 4	8 96/\$	\$1,152 8	\$840							26	\$4,164
	- 		4000 T			40 T C				\$3,300			5	\$3,300
										\$3,300				\$3,300
D.8 RWQCB 401 Certification										\$3,300				\$3,300
D.10 Section 7 Consultation with USFWS and NMFS										\$3,300				\$3,300 \$3.300
NHPA Section 106 Tribal Consultation										\$3,300				\$3,300
PHASE E - Surveying	3 \$762 3	3 \$702 12	\$2,664 12	\$2,388 24	\$3,456 24	\$2,520				\$26,400		-	8	\$38,85\$
E.1 Establish Ground Control for Aerial Mapping								8	\$2,640				20	\$5,144
E.2 Legal Descriptions and Plats						4 s 12 \$2	\$848 24 \$4,968 \$2,544 32 \$6,624	38	\$12,540		\$7,900		\$900 44	\$26,256 \$10,068
								\$828 8 \$	\$2,640			¢10 000	12	\$3,468
						20 \$4,	\$4,240 68 \$14,076	54	\$17,820		\$7,900	\$10,000 \$10,000	\$900 142	\$10,000 \$54,936
PHASE F - Geotechnical Investigation				-	-			-				-	-	
F.1 Constraints and Alignment Analysis F.2 Design Geotechnical Investigation and Report									\$10,600.00 \$71,500.00	.00				\$10,600 \$71,500
Subtotal									\$82,100	00				\$82,100
ASE G – Final Plans and Specifications							-	-	_	_		-		
% Flans, Specs, and Cost Estimates		4 \$5,616 60 0 \$4,680 40	\$13,320 60 \$8,880 32	\$6,368 80	\$17,280 40 \$11,520 20	\$4,200 \$2,100							200	\$35,404 \$35,580
Subtotal	8 \$2,032 16	\$3,744		\$6,368 60 \$24 676 260	\$8,640 32 \$37 440 92	\$3,360							188 704	\$33,024
	-					-	-	-	-			-		•
H.1 Pre-Bid Meeting	4 \$1,016 4	\$936	\$888 4	\$796				_					\$500 16	\$4,136
H.2 Respond to Bidder Questions and Prepare Tracking Log H3 Rid Evaluation and Recommendation for Award	2 \$508 4		\$1,776 8 \$8888	\$1,592	v @	\$840							30	\$5,652
Subtotal	10 \$2,540 12	2 \$2,808 16	\$3,552 12	\$2,388	10	\$1,050							\$500 60	\$12,838
PHASE I - Construction Phase and Project Close-Out Serventian		-		-		-	-	-	-	-	-	-	-	
1.1 Respond to RFI's	5 \$1,270 5		\$2,220 20	\$3,980	ت 10	\$1,050							30 50	\$9,690 \$6.065
	\$1,270	\$1,170		е, 5	\$720 5	\$525							30	\$5,905
1.4 Site Visits	\$508	\$2,106 \$1 872	\$1,998 9	\$1,791		\$840							\$500 27 74	\$6,395
רובעמופ חפענוע טומאוווווטָּא Subtotal	[∠] \$300 0	\$ 7.488	\$ 9.324 47		\$ 6.480 28	\$ 2.940							\$500 211	\$12,340 \$40.403
			1	3	5									+
	121 \$30,734 286	36 \$66,924 289	\$64,158 291	\$57,909 453	\$65,232 242	\$25,410 26 \$5,	\$5,512 68 \$14,076	54	\$17,820 \$83,420	20 \$132,320	\$7,900	\$10,500	\$3,900 1830	\$585,815
Fees are based on Cannon's current Fee Schedule. Staff billing rates are subject to annual increases within the ranges outlined in the Fee Schedule	ual increases with	in the ranges outline	ed in the Fee Sch	edule.										

29

Project Fee Proposal

Cannon

neals, travel, mileage

Appendix

Exhibit A: References

We have provided comparable services to the following municipal clients within the last five years. Further detailed project services, including our experience with permitting for HDD in sensitive areas, is located in **Tables 2 and 3** on pages 18-19.

Nipomo Community Services District

Montecito Water District

583 San Ysidro Road, Montecito, CA 93108
Adam Kanold, PE, Engineering Manager
☎ 805.969.2271 Aanold@montecitowater.com
Project: Highline Transmission Main Repairs
Completion Date: 1/28/20
Approximate Cost: \$366,784

City of Morro Bay

City of Paso Robles

1000 Spring Street, Paso Robles, CA 93446
Ditas Esperanza, PE, Capital Projects Engineer
☎ 805.237.3861 ditas@prcity.com
Project: Fiber Optic Network Cable Replacement and Installation Project*
Completion Date: Est. 4/1/26
Approximate Cost: \$494,068



* Cannon has worked with Ms. Esperanza for the past 23 years on various projects.

Exhibit B: List of Subconsultants / Resumes

Yeh and Associates, Inc.	SWCA ENVIRONMENTAL CONSULTANTS	HAMNER JEWELL ASSOCIATES
Judd King, PE, GE Geotechnical Engineer	Brian Dugas, MS Principal Natural Resources Team Lead	Lillian D. Jewell Property and Right-of Way Consultant
Yeh and Associates, Inc.	SWCA Environmental Consultants	Hamner, Jewell & Associates
391 Front Street, Suite D Grover Beach, CA 93433 805.481.9590 jking@yeh-eng.com	3765 South Higuera Street, Suite 102 San Luis Obispo, CA 93401 805.701.4648 brian.dugas@swca.com	530 Paulding Circle, Suite A Arroyo Grande, CA 93420 805.773.1459 Ijewell@hamner-jewell.com
Geotechnical Engineer, California, GE2903; Civil Engineer, California, CE68257; Civil Engineer, Nevada, 23851; ICC Reinforced Concrete Inspector, 5264179-49; ICC Soils Special Inspector, 5264179-49	Certified Professional in Erosion and Sediment Control, 6727	California Licensed Real Estate Broker, DRE #00704804
Jamie Cravens, PE Geotechnical Engineer	Emily Creel, JD Principal Planning Team Lead	Shauna Dragomir, SR/WA, R/W-AMC Property and Right-of Way Consultant
Yeh and Associates, Inc.	SWCA Environmental Consultants	Hamner, Jewell & Associates
391 Front Street, Suite D Grover Beach, CA 93433 805.481.9590 jcravens@yeh-eng.com Geotechnical Engineer, California, No. C91514	3765 South Higuera Street, Suite 102 San Luis Obispo, CA 93401 805.539.2870 ecreel@swca.com	530 Paulding Circle, Suite A Arroyo Grande, CA 93420 805.773.1459 jtkatavich@hamner-jewell.com California Licensed Real Estate Broker, DRE #01406880
	Leroy Laurie, BS Principal Cultural Resources Team Lead	
	SWCA Environmental Consultants	
	3426 Empresa Drive, Suite 100 San Luis Obispo, CA, 93401 805.293.8330 Ilaurie@swca.com	

We have provided further detail on each of our subconsultants' firm history, project experience, and team on the following pages.



Yeh and Associates, Inc. is a full-service geotechnical firm first established in Denver, Colorado in 1999. The building block of Yeh is providing specialized expertise in engineering geology and geotechnical services for transportation, infrastructure and public works projects. Yeh's offices in Grover Beach and Ventura, California are led by a team of senior professionals with a strong background in public works projects for local, state, and federal agencies. These staff have been working on projects throughout California for up to 25 years. The firm employs a total of about 160 professionals with vast experience in the fields of geotechnical engineering, engineering geology, and construction management. Yeh has specialized expertise in providing geotechnical services for water reclamation projects and the staff have worked on projects at nearly every water reclamation or wastewater treatment facility in San Luis Obispo County.

Yeh's State of California Department of Industrial Relations contractor registration number is 1000030005.

Relevant Project Experience

This section provides a description of representative projects that are specifically relevant to this project. Note that many of the water-wastewater projects we are working on involve trenchless components and coordination with multiple public agencies.

Morro Bay Water Reclamation Facility Lift Stations and Pipeline

Owner:	City of Morro Bay
Client:	City of Morro Bay
Key Staff:	Judd King, Jamie Cravens, and Loree Berry

Yeh and Associates provided geotechnical services for:

- The design of two new lift stations and pipelines to convey wastewater and treated water to and from the City of Morro Bay's planned water reclamation facility.
- Design features include buried structures, pipeline trench excavation and backfill, jack and bore, microtunnelling, ground improvement using compaction grouting, and pavement.

City of Paso Robles Recycled Water Pipeline

Owner:	City of Paso Robles
Client:	Carollo Engineers,
Key Staff:	Judd King and Jamie Cravens

Yeh and Associates provided geotechnical services for:

- The design of approximately 9 miles (48,000 feet) of recycled water pipeline throughout the northeast corridor of the City.
- Design features included a 900,000-gallon water storage reservoir and major HDD crossing of the Salinas River for a 24-inch diameter pipeline.

City of Paso Robles Recycled Water Pipeline

Owner:	City of Paso Robles
Client:	Carollo Engineers
Key Staff:	Judd King and Jamie Cravens

Yeh and Associates provided geotechnical services for:

- The design of approximately 9 miles (48,000 feet) of recycled water pipeline throughout the northeast corridor of the City.
- Design features included a 900,000-gallon water storage reservoir and major HDD crossing of the Salinas River for a 24-inch diameter pipeline.

City of Atascadero Mall Sewer Improvements

Owner:	City of Atascadero
Client:	Wallace Group
Key Staff:	Judd King

Yeh and Associates provided geotechnical services for:

 The design for replacement of approximately 200 feet of sewer main below Highway 101 to be replaced using jack and bore methods.

Santa Maria Country Club Recycled Water Pipeline

Owner and Client: County of Santa Barbara – Laguna County Sanitation District Key Staff: Jamie Cravens

Yeh and Associates provided geotechnical services for:

 The design for approximately 6,000 feet of new recycled water pipeline that will be installed below the Santa Maria Country Club using horizontal directional drilling (HDD) and below the Santa Maria Railroad using jack and bore methodologies.



Judd J. King, PE, GE Senior Project Manager



Education BS Civil Engineering, Cal Poly State University, San Luis Obispo, CA, 2001

Registrations

Registered Civil Engineer: CE 68257, California; 23851, Nevada; 18170, Hawaii; 72151, Arizona

Registered Geotechnical Engineer: GE 2903, California

Professional Affiliations

• American Society of Civil Engineers

• CalGeo, Past Board of Directors American Public Works Association

Publications

"Reducing Static Settlement Potential Using Prefabricated Wick Drains – a Case History." Seventh International Conference on Case Studies, Geotechnical Engineering, Chicago, Illinois, April 29-May 4, 2013

Joined Yeh

7/2015

Contact

391 Front Street Ste D Grover Beach, CA 93433 805-481-9590 www.yeh-eng.com

Professional Experience

Judd is the lead geotechnical engineer and project manager for several water and wastewater treatment projects on the coast of California. He is experienced in the planning, design and construction of water, wastewater and water reuse projects. He is familiar with building code and American Water Works Associations (AWWA) standards for the design of public works and water treatment conveyance and storage facilities. Judd also teaches soil mechanics laboratory classes part time in the Civil Engineering Department at Cal Poly, San Luis Obispo.

He is experienced with the design of shoring, dewatering, foundation support, excavations adjacent to existing structures, and other geotechnical aspects commonly encountered at wastewater facilities. Judd has specialized expertise in geotechnical investigations for trenchless installations. He also specializes in soft ground, mitigation of liquefaction, mechanically stabilized earth walls, reinforced soil slopes, ground improvement, tunneling, rock coring, and local projects ranging from land development to public works and infrastructure. He has over 20 years of experience in the planning, design and construction of public works and has been the geotechnical engineer for projects throughout the central coast region.

Relevant Work History

Water Reclamation Facility, Morro Bay, CA, Active

Geotechnical Engineer and project manager for a design-build project that is currently under construction. Assisted with siting studies and initial feasibility study for a new treatment plant and preparation of a preliminary geotechnical and geologic hazards report that consider faulting, sidehill grading, slope stability and seismic hazards. Project manager for the preparation of the Geotechnical Baseline Report for the design-build effort to construct the new plant, and the lead geotechnical engineer for the owner's oversite of the construction of the project that is expected to start processing effluent in early 2023.

South San Luis Obispo County Sanitation District WWTP Redundancy Project, Oceano, CA, Active

Lead geotechnical engineer and project manager for the design and construction of improvements to increase process redundancy at the South San Luis Obispo Sanitation District's Wastewater Treatment Facility in Oceano, California. The upgrade includes partially buried aeration basins, secondary clarifier, and rerouted yard piping. The foundation support soil beneath the improvements consists of loose estuary deposits prone to settlement as a result of liquefaction. Yeh evaluated the subsurface conditions and prepared a design level geotechnical report recommending vibro-stone columns to mitigate for liquefaction. The project began construction in late 2020. Yeh provided observation of installation of vibro-stone columns and has provided geotechnical support during the construction phase of the project. Project completion is anticipated early 2023.

King City WWTP - Upgrade, King City, CA, Active

Project manager and senior geotechnical engineer for the design of an upgrade to the King City Wastewater Treatment Plant. The aging plant currently uses aeration ponds and effluent basins to treat wastewater. The plant will be upgraded with an aeration basin, primary and secondary clarifiers. Existing basins will be transitioned to percolation basins to supplement the existing effluent disposal process of aeration spray. Yeh will be conducting an extensive geotechnical exploration and evaluation for the proposed project. Loose soil and shallow groundwater conditions will likely be found and recommendations developed to address these conditions. The design of the project is expected to occur over the next two years.

29

Cannon



Jamie L. Cravens, PE Project Engineer



Education

MS Civil Engineering-Geotechnical Specialization, Cal Poly State University, San Luis Obispo, CA, 2017

BS Civil Engineering, Cal Poly State University, San Luis Obispo, CA, 2016

AS Engineering/AS Mathematics/AA Liberal Arts, Cuesta College, San Luis Obispo, CA, 2014

Registrations

CA Civil Engineer, No. C91504

Professional Affiliations

• American Society of Civil Engineers

• American Society of Engineers Younger Member Forum, San Luis Obispo Branch Officer

Joined Yeh

4/2015

Contact

391 Front Street Ste D Grover Beach, CA 93433 805-481-9590 www.yeh-eng.com

Professional Experience

Jamie Cravens has been with Yeh and Associates since early 2015 performing field logging and exploration, geotechnical analyses for slopes and foundation systems, geotechnical design for retaining walls and landslide repairs, and preparing preliminary and design-level geotechnical reports. She is experienced in performing field exploration and geotechnical evaluations for pipelines, pump stations, reservoirs, water and wastewater treatment plants, and seismic hazard assessments. Jamie's field experience includes mud rotary, rock coring, hollow stem auger and other drilling methods as well as in-situ testing using the cone penetrometer. Jamie has experience in geotechnical investigation, analyses, and report preparation for a variety of public infrastructure projects.

Relevant Work History

High Street-Glenn Coolidge Sewer Replacement, UC Santa Cruz, CA, 2019

Project engineer for preparation of a Geotechnical Report for the design of a sewer replacements between High Street and Glenn Coolidge Drive at the University of California Santa Cruz campus. Evaluated replacement of approximately 2,000 feet of existing gravity sewer pipe that was originally constructed in 1969. Existing geotechnical data from the University was used to supplement the project along with site reconnaissance and geologic mapping performed by Yeh. The pipeline alignment crossed complex geology with areas of perennial springs, residual soil, artificial fill, and hard rock geology composed of schist, granite, marble, and quartz diorite.

Morro Bay Lift Station and Pipelines, Morro Bay, CA, 2019

Staff engineer for preparation of Preliminary and design-level Geotechnical Report for the design of two pump stations and approximately 3 miles of new pipeline that will convey raw wastewater to a new reclamation facility. Return pipelines will transport treated water to an existing ocean outfall and be injected for underground storage and reuse for landscape irrigation. Logged borings, prepared graphics, and assisted in the analyses and preparation of the reports that assessed multiple pipeline routes, creek crossings using microtunnel and bore and jack trenchless technologies, and assessed constructability issues for the new lift station and pipelines.

Caltrans Storm Damage and Repairs, Santa Cruz County, CA, 2017

Staff engineer for preparation of preliminary and design-level Geotechnical Reports for the of repairs at multiple locations along Highway 9 and 35 in Santa Cruz County due to winter storm damage in early 2017. Performed foundation and slope stability evaluations for three sidehill viaducts, three anchored walls, and a micropile wall on Highway 9 and prepared design drawings for four unanchored solider piles walls on Highway 35. Tasks included field mapping, evaluating existing conditions using site reconnaissance, drilling and sampling, laboratory testing, development of preliminary alternatives, analyses for final alternatives, and preparation of Log of Test Borings sheets for the design.

Recycled Water Distribution Pipeline, Paso Robles, CA, 2019

Staff engineer for preparation of the Geotechnical Report for the design of a 9-mile long pipeline and 900,0000-gallon storage reservoir to supply recycled water to the Airport District and Barney Schwartz Park in Paso Robles. The distribution lines were force mains that ranged from 6 to 24 inches in diameter. The tank was an above-grade, prestressed reinforced concrete tank. The pipeline crosses the Salinas River, Huerhuero Creek, steep bluffs along River Road and various drainages and state highways. Trenchless installations considering microtunneling, bore and jack, and horizontal directional drilling were evaluated.



FIRM PROFILE

SWCA Environmental Consultants (SWCA) is a 100% employee-owned S-Corporation (California Department of Industrial Relations [DIR] #1000017804) established in 1981 and incorporated in 1984.

SWCA provides a full spectrum of environmental services focused on planning, natural and cultural resource management, permitting, regulatory compliance, and geographic information systems (GIS) consulting.

SWCA's experienced staff provide clients with California Environmental Quality Act (CEQA) and National Environmental Policy Act (NEPA) document preparation; natural and cultural resources surveys, management, and compliance; paleontological resources management; Clean Water Act Section 404 and stormwater permitting; environmental compliance monitoring; and other services, including Computer Aided Design (CAD) and GIS services, facilitation and public involvement, and technical editing.

SWCA currently provides similar waterline-related services to the County of San Luis Obispo, City of Paso Robles, City of Morro Bay, City of Pismo Beach, Nipomo Community Services District (NCSD), San Miguel Community Services District (SMCSD), and Golden State Water Company (GSWC), among others.



BRIAN DUGAS, MS Principal Natural Resources Team Lead

Mr. Dugas is the Principal Natural Resources Team Lead and a project manager in the SWCA San Luis Obispo office. He has over 25 years of experience conducting biological assessments, regulatory agency permitting, and environmental compliance for a variety projects with emphasis on former oil and gas facility decommissioning and public utility improvement projects. Mr. Dugas' responsibilities have included biological resources assessments, wetland delineations, regulatory agency permitting, compliance monitoring and training; habitat restoration, monitoring, and reporting; land use planning, preliminary site assessment, environmental impact analysis, and development of site-specific mitigation strategies; special-status species site assessments, surveys, and monitoring, including fisheries assessments; and environmental inspection and technical document preparation, including Mitigated Negative Declarations and Environmental Impact Reports per CEQA guidelines. Relevant project experience includes:

- City of San Luis Obispo Calle Joaquin Sewer line Replacement Project Environmental Services
- City of Paso Robles North Airport Pipeline Infrastructure Project Environmental Services
- Oceano CSD Emergency Waterline Replacement Project Environmental Services
- Chevron Estero Marine Terminal Decommissioning Project Environmental Services
- County of San Luis Obispo San Simeon Creek Bridge Replacement Project
- Nipomo CSD Waterline Intertie Project Environmental Services
- PXP Produced Water Reclamation Facility CEQA and Biological Resources Services
- Shell Oil Molino Flowline Removal Project Environmental Services





EMILY CREEL, JD Principal Planning Team Lead

Emily Creel is the Principal Planning Team Lead and a project manager in the SWCA San Luis Obispo office.

She obtained her Juris Doctor (J.D.) in 2005 and has been practicing in the field of environmental law and planning in California for more than 16 years. She has a specialized background in environmental law and policy, property law, and land use controls. Ms. Creel is currently acting as the Legislative Committee liaison and CEQA Portal Committee representative for the Channel Counties Chapter of the Association of Environmental Professionals (AEP). In those roles, she tracks environmental legislation through the California State Legislature and reviews recent environmental case law. Ms. Creel is well-versed in federal and state environmental laws and regulations, administrative and regulatory processes, local municipal codes, and California Coastal Commission regulations. Her varied experience and knowledge of CEQA's legal framework allows her to think creatively within that framework to meet project goals. Fifteen years of litigation and consulting experience have given Ms. Creel the ability to handle complex environmental and legal issues. Recent relevant project experience includes:

- LOCSD Program C Well Sites Environmental Review
- LOCSD Los Osos Pipeline Environmental Planning
- NCSD Foothill Water Tanks Site Acquisition CEQA Compliance
- NCSD Blacklake Sewer System Consolidation
 Project Environmental Services
- Rosedale-Rio Bravo Water Storage DistrictOnyx Ranch Biological Resources Services
- GSWC Kelt Reservoir CEQA and Biological Resources Services
- City of Morro Bay Nutmeg Water Tank Environmental Services
- El Campo Ranch Agricultural Reservoir Environmental Services
- City of Paso Robles Recycled Water Distribution System Environmental Review
- GSWC Alamo Water Tank Replacement
 Environmental Services
- GSWC Foxen Canyon Water Tank Environmental Services



LEROY LAURIE, BS Principal Cultural Resources Team Lead

Leroy Laurie is the Principal Cultural Resources Team Lead and a project manager in the SWCA San Luis

Obispo office. Mr. Laurie has over 20 years of cultural resource project experience throughout California and Nevada. He has conducted work in a variety of cultural and geographic regions including, but not limited to, the Sierra Nevada, Great Basin, San Joaquin Valley, Central and Coast Ranges, Mojave and Sonoran Deserts, San Francisco Bay area, and Yosemite Valley. In addition to the organization and execution of field projects, he has been the primary or contributing author to several planning level documents for large- and small-scale projects. Mr. Laurie has worked on a variety of cultural resources studies and has helped manage and implement several Phase I and Extended Phase I studies. He has authored or co-authored numerous technical reports and cultural resources sections for EIRs, EAs, and expanded initial studies. Mr. Laurie has technical experience in archaeological fieldwork, laboratory analyses, archaeological testing plans, and graphics and mapping. He has been the primary point of contact for Native American coordination for CEQA and Section 106 compliant projects.

From 2001-2005, he worked as an archaeologist for the State Parks Coastal District, which includes San Simeon State Park. He has extensive experience with the resources in this area and coordination with the State Parks archaeologists. Relevant project experience includes:

- City of Pismo Beach Ocean Boulevard Water Valve Archaeological Monitoring
- NCSD Foothill Water Tanks Site Acquisition CEQA Compliance
- SMCSD Waterline Replacement Archaeological Monitoring
- LOCSD Nipomo Avenue Pipeline Archaeological Monitoring
- City of Paso Robles Monitoring Wells and Stream Gauges Environmental Monitoring
- LOCSD Program C Well Sites Environmental Review
- City of Morro Bay Nutmeg Water Tank Environmental Services
- GSWC Kelt Reservoir Environmental Services
- Salinas Dam Spillway Architectural History Services



WHAT WE DO

- Right of Way and Real Property Appraisal and Acquisition Services
- Relocation Assistance, Plans, Consultation, and Implementation
- Project Analysis, Site/Route Selection, and Budgetary Cost Estimates
- Title Research, Examination, Review, and Lien Clearance
- Right of Way Certification, Community Outreach, Construction Noticing, and Coordination

SECTORS WE SERVE

- Public Agencies: Local, State, Federal; Cities, Counties, Districts, Housing Authorities
- Non-Profits: Housing, Community Development; Public-Private Partnerships
- Public Works, Infrastructure, Housing, Community Development
- Utilities/Transmission/Transportation Corridors: Surface/Subsurface Pipelines, Roads, Rail
- Pipelines: Water, sewer, drainage, recycled and salinity management, gas, oil
- Federal/State/Local Projects (Caltrans, FRA, FTA, FAA, HUD, CDBG and Tax Credit Projects)

OUR QUALIFICATIONS

- More than 40 years providing responsive, accessible, specialized local services for publicly funded projects throughout California.
- We specialize in appraising and acquiring real property rights and providing mandated relocation assistance to property occupants in conformance with the California Government Code, Code of Regulations, the Federal Uniform Act, Caltrans, FHWA, and HUD procedures.
- Proven success in acquiring property rights and clearing project sites amicably, minimizing the instances in which eminent domain action or evictions might otherwise be required, while preserving the acquiring agency's right to initiate such actions should they become a viable necessity.
- Repeatedly recognized as "Employer of the Year" by International Right of Way Association California Central Coast Chapter 47 for outstanding professionalism, support and active involvement in the field of governmental real estate services.
- Extensive experience in aiding public utilities, municipalities, counties, school districts, redevelopment agencies, public housing authorities, nonprofit housing organizations, private developers, engineering firms, and legal counselors with planning, appraising, & implementing public improvement projects.

Licenses

- Hamner, Jewell & Associates is registered with the California Department of Real Estate (DRE Corporation #01298223) as a fictitious business name of Beacon Integrated Professional Resources, Inc., a California S. Corp.
 Lillian D. Jewell, Designated Broker
- Certified SBE (Department of General Services) and WBE (Supplier Clearing House)
- Most field agents are California Notaries Public and licensed through the California Department of Real Estate.
- Certified General MAI Appraiser on staff.



LICENSES

Corporate Real Estate Broker Licensed Real Estate Broker: DRE #00704804

EDUCATION

B.A., University of California, Santa Barbara

TRAINING

Numerous IRWA Courses, including:

- Course 105 The Uniform Act: Executive Summary
- Course 502 Business Relocation
- Course 505 Residential Relocation
- Course 802 Legal Aspects of Easements
- Course 804 Skills of Expert Testimony
- Course 901 Engineering Plan Development & Application

The Negotiation and Dispute Resolution Course offered by the Ventura Center for Dispute Settlement

CLE International Eminent Domain Conference FRA: Acquisition, Appraisal Concepts, and Administrative Settlement

Comprehensive Rehabilitation Services Workshop: "All the Right Moves—Tenant Assistance and Relocation in HUD Programs"

Caltrans Acquisition Workshops

Post graduate courses in:

- Real Estate Law
- Real Estate Principles & Practice
- Property Management

AWARDS

 Chapter 47 IRWA Professional of the Year 1993, 2000

MEMBERSHIPS AND LEADERSHIP

- International Right of Way Association Member
- American Public Works Association
- Association of Women in Water, Energy, and Environment
- Association of Water Agencies
- Three Times Past President and International Director of Chapter 47 IRWA
- Current Director of IRWA Chapter 47
- RW Consultant's Council

LILLIAN D. JEWELL

PRESIDENT & MANAGING SENIOR ASSOCIATE

Lillian Jewell has been the Managing Senior Associate of Hamner, Jewell & Associates since 1990, and since 1979 has spent her entire career in real estate. Ms. Jewell has functioned in a primary role in residential, commercial, and agricultural land negotiations and acquisitions for cities, counties, special districts, water agencies, utilities, and redevelopment agencies spanning from San Diego County to the northern portions of the Central Coast, Central Valley, and the Silicon Valley. Prior projects managed have included federally funded freeway interchange projects, the acquisition of sites for federally funded transportation centers, Metrolink stations, and transit maintenance facility sites, as well as several park acquisition and relocation services in conjunction with approximately 200 parcel acquisitions for the California High Speed Rail Project.

Over the years she has had extensive specialized training in the governmental real estate sector through professional courses and seminars offered by the International Right of Way Association, Caltrans, FHWA, FRA, HUD, CRLA (continuing legal education) and through the Ventura Center for Dispute Resolution. Courses have also included Understanding Environmental Contamination in Real Estate Transactions. Ms. Jewell has a lengthy resume of experience in providing acquisitions, sales of excess lands, and interim property management in conjunction with transportation, public works, housing, and redevelopment projects. She is a "hands-on" manager who closely monitors project progress and maintains direct relationships with our clients and project teams.

THOROUGHLY VERSED IN:

- Federal Uniform Act
- State Government Code
- Eminent domain requirements
- Caltrans policies and procedures
- Organizational leadership and project management
- Drafting relocation guidelines, plans, and cost estimates
- Central Coast, Central Valley, and other California real estate

TYPES OF PROJECTS MANAGED:

- Fee purchases of vacant and improved properties
- Easement acquisition for pipelines and street widening
- Sidewalk and bike path projects
- Project planning, budgetary estimates and right of way data sheets
- Securing rights of entry
- Relocation Assistance
- Freeway interchange projects
- Acquisition of sites for federally funded transportation
- Transit maintenance facility sites
 - Park acquisitions
- Roadways and bridges

Cannon





LICENSES

California Licensed Real Estate Broker: DRE #01406880

EDUCATION B.S. | Political Science,



California Polytechnic State University San Luis Obispo

TRAINING

Numerous IRWA Courses, including:

- Course 100 Land Acquisition
- Course 103 Ethics and the Right of Way Profession
- Course 200 Real Estate Negotiation
- Course 203 Alternative Dispute Resolution
- Course 213 Conflict Management
- Course 400 Real Estate Appraisal
- Course 403 Easement Valuation
 Course 421 Valuation of Partial
- Acquisitions
- Course 600 Environmental Awareness
- Course 603 Environmental Contamination in Real Estate
- Course 604 Environmental Due Diligence & Contamination
- Course 700 Property/Asset Management
- Course 701 Property/Asset Management Leasing
- Course 703 Advanced Asset Management
- Course 800 Real Estate Law
- Course 802 Legal Aspects of Easements
- Course 900 Real Estate Engineering
- Course 901 Engineering Plan Development & Application
- Course 902 Property Descriptions

Additional California DRE Courses, including:

- CA Real Estate Principles
- CA Real Estate Practices
- CA Real Estate Law and Ethics
- CA Real Estate Management & Supervision
- CA Commercial Real Estate
- FHWA Acquisition & Relocation Assistance Workshop
- Government Performance Metrics & Value Management, CSAC Institute
- Certified Creative Negotiator & Advanced Conflict Resolution, Mobus Creative Negotiating

MEMBERSHIP & LEADERSHIP

- IRWA, Chapter 47 Director
- IRWA, Chapter 47 Current Secretary

SHAUNA DRAGOMIR

SR/WA, R/W-AMC SENIOR ASSOCIATE I

Shauna Dragomir joined Hamner, Jewell & Associates with over 25 years of program and project management experience in the public and private sectors, with a primary focus on government real estate services including local government real property asset management, public rights of way and infrastructure, and commercial real estate. Shauna has managed government real estate projects and property assets throughout San Luis Obispo County and Santa Barbara County for a vast array of departments and is highly experienced with full-cycle project management from inception to completion, including project planning and budget estimating, schedule development, and tracking timelines and to successfully complete deliverables. Her extensive local real estate market knowledge has made her proficient in determining, analyzing, interpreting, and successfully negotiating fair market value for acquisition of land and public property rights. She has a keen eye for detail and is well-versed in contract dynamics, government regulations, and drafting/reviewing purchase and sales contracts, deeds, easements, leases, licenses, escrow instructions, and accompanying agreements to facilitate project completion.

Ms. Dragomir is a licensed California Real Estate Broker, an IRWAcredentialed Senior Right of Way Professional (SR/WA), and Right of Way Asset Manager (R/W-AMC). Shauna's corporate operations, marketing, and business development experience in the private civil engineering sector has boosted her ability to manage projects large and small, plus assemble and manage cross-functional teams and subconsultant deliverables and ensure efficient, value-added, innovative solutions are provided to her clients.

THOROUGHLY VERSED IN:

- Organizational Leadership and Project Management
- California Government Code
- California Streets & Highways Code
- California Water Code
- Local Municipal Codes
- Code of Federal Regulations
- California Code of Civil Procedures and Civil Code
- Federal Uniform Act and Eminent Domain Requirements
- Uniform Standards of Professional Appraisal Practice
- California Central Coast Real Estate Market Knowledge

TYPES OF PROJECTS:

- Local Government Agency Projects and Asset Management
- Disaster Recovery, Emergency Management, Facilities, and Logistics
- Revenue and Acquisition Facility and Ground Leases
- Fee Purchases of Vacant and Improved Properties
- Excess ROW Disposition by Sale, Quitclaim, Exchange, and Vacation
- Full and Partial Acquisition Valuations, Broker Value Opinions
- Road and Public Utility Easement Vacations
- Rights of Entry, Encroachment, Construction, Access, and Maintenance Easements

Cannon

Exhibit C: Business Information

Length of time your firm has been in business:	47
Length of time at current location:	15 years
List types and business license number(s):	California Business License Number: C1475706, Incorporated 1/22/1990 C-10 Contractor's License Number: 970186,
California State Contractor's License number:	Exp. February 29, 2024 970186
Names and titles of all officers of the firm:	Mike Cannon, President Bob Stets, Legal Counsel Karen Morris, COO Larry Kraemer, Secretary
Is your firm a sole proprietorship doing business under a different name? If yes, please indicate sole proprietorship name and the name you are doing business under:	□Yes ⊠No
Please indicate your Federal Tax Number:	77-0246249
Is your firm incorporated?	⊠Yes □No
Name and remittance address that will appear on invoices:	Cannon Corporation CannonCorp_InvoiceCapture@concursolutions.com
Physical Address:	1050 Southwood Drive San Luis Obispo, CA 93401

Exhibit D: Additions, Deletions and/or Exceptions

Please state any and all Additions, Deletions and Exceptions that you are taking to any portion of this proposal. If not addressed below, then Cambria Community Services District assumes that the vendor will adhere to all terms and conditions listed.

Certain services, described below, that may accompany a project of this type are excluded from this scope of work at this time and may be added to our scope of work on a time and materials basis as deemed necessary by CCSD:

- CCSD will provide timely delivery of all pertinent record information relative to the project.
- Cannon is not responsible and cannot be held accountable for the accuracy of as-builts or record drawings provided by the agencies or utility providers.
- As this proposal has been prepared without the benefit of a current title reports, it is assumed that there is a sufficient amount of available record information to adequately identify the location of the boundaries and encumbrances of the subject property. Additional work resulting from patent or latent boundary ambiguities or a lack of available records may constitute an additional work effort that is not covered within this scope of services.
- Hazardous materials investigation and remediation is excluded.
- Public outreach is excluded.
- CCSD will pay directly all necessary permitting and plan check fees with all permitting and plan approval agencies.
- Items not specifically identified in the scope of service sections of this proposal are to be excluded and will be considered additional services. Additional work will be billed on a Time and Materials basis or as an addendum with prior written authorization from CCSD.

Assumptions

- CCSD will be responsible for paying any associated filing fees and for arranging for publication of the NOI in the local newspaper.
- CCSD will post the NOI and public review draft IS/MND on the CCSD website.
- SWCA can assist with filing the NOD at the San Luis Obispo County Clerk Recorder's Office and State Clearinghouse; however, we assume the CCSD will be responsible for paying any associated filing fees and CDFW environmental filing fees.

Bio Resources / Permitting

- The initial constraints analysis assumes email correspondence and virtual meetings with Cannon and CCSD to evaluate and determine appropriate alignment/method.
- No protocol-level surveys for listed species are included as part of the biological assessment.
- A CDFW SAA, Corps NWP and RWQCB WQC permits will be required for the project.
- The Corps NWP process assumes that formal Section 7 consultation will be required for potential take of the California red-legged frog.
- This scope assumes that the existing CRLF Programmatic Biological Opinion from USFWS can be used to facilitate the Section 7 consultation. As such, a standalone Biological Assessment should not be necessary.
- The CCSD will be responsible for direct payment of all permitting fees, as necessary.

Cultural Resources

- This scope of work does not include formal evaluation of eligibility for either the National Register of Historic Places (NRHP) or California Register of Historical Resources (CRHR) for identified archaeological resources.
- No built environment inventory is required at this time.
- Three rounds of review will be required for all report; additional reviews will require an amended budget.
- One cultural report will be prepared for the project; no reports will be required specific to the State Parks and or USACE.
- Up to two archaeological resources are within the project area and documentation will be updated as needed. If more archaeological resources are within the project area, a change order may be required to officially report on them.

Amendment Date: March 16, 2023

BID DOCUMENT NUMBER 11/12-2023-02

Addenda

NOTICE INVITING PROPOSALS FOR DESIGN AND ENGINEERING SERVICES FOR THE WATER AND WASTEWATER PIPELINE REPLACEMENT PROJECT

A. This Addendum shall be considered part of the bid documents for the above-mentioned project as though it had been issued at the same time and shall be incorporated integrally therewith. Where provisions of the following supplementary data differ from those of the original bid documents, this Addendum shall govern and take precedence. BIDDERS MUST SIGN THE ADDEDNDUM AND SUBMIT IT WITH THEIR BIDS.

B. Bidders are hereby notified that they shall make any necessary adjustments in their estimates as a result of this Addendum. It will be construed that each bidder's proposal is submitted with full knowledge of all modifications and supplemental data specified herein.

Except as described below, the original bid document remains unchanged. The bid documents are modified and/or clarified, as follows:

Table 1: Project Specific Dates have changed to the following:

Description	Date
Release of RFP to Firms	2/16/2023
Deadline for Written Letter of Intent and Questions Regarding RFP	4/4/2023
Response to Written Questions Regarding RFP	4/7/2023
Proposal Due Date	4/14/2023
Proposal Review (and Possible Short List)	4/28/2023
Firm Interviews (if Applicable)	Week of 5/1/2023
Firm Recommendations	5/12/2023
Contract Approval and Approximate Start Date	TBD

BIDDER MUST ACKNOWLEDGE THIS AMENDMENT BY SIGNING BELOW AND ATTACHING THE SIGNED

ADDENDUM TO THE BID FORM:

Contact Person Larry Kraemer

Signature

Company Name Cannon

Amendment Date: March 22, 2023

BID DOCUMENT NUMBER 11/12-2023-02

NOTICE INVITING PROPOSALS FOR DESIGN AND ENGINEERING SERVICES FOR THE WATER AND WASTEWATER PIPELINE REPLACEMENT PROJECT

A. This Addendum shall be considered part of the bid documents for the above-mentioned project as though it had been issued at the same time and shall be incorporated integrally therewith. Where provisions of the following supplementary data differ from those of the original bid documents, this Addendum shall govern and take precedence. BIDDERS MUST SIGN THE ADDEDNDUM AND SUBMIT IT WITH THEIR BIDS.

B. Bidders are hereby notified that they shall make any necessary adjustments in their estimates as a result of this Addendum. It will be construed that each bidder's proposal is submitted with full knowledge of all modifications and supplemental data specified herein.

Except as described below, the original bid document remains unchanged. The bid documents are modified and/or clarified, as follows:

Exhibit E: Consultant Services Agreement (attached below)

BIDDER MUST ACKNOWLEDGE THIS AMENDMENT BY SIGNING BELOW AND <u>ATTACHING THE SIGNED</u> ADDENDUM TO THE BID FORM:

Company Name Cannon

Signature

Contact Person Larry Kraemer

Amendment Date: April 7th, 2023

BID DOCUMENT NUMBER 11/12-2023-02

NOTICE INVITING PROPOSALS FOR DESIGN AND ENGINEERING SERVICES FOR THE WATER AND WASTEWATER PIPELINE REPLACEMENT PROJECT

A. This Addendum shall be considered part of the bid documents for the above-mentioned project as though it had been issued at the same time and shall be incorporated integrally therewith. Where provisions of the following supplementary data differ from those of the original bid documents, this Addendum shall govern and take precedence. BIDDERS MUST SIGN THE ADDEDNDUM AND SUBMIT IT WITH THEIR BIDS.

B. Bidders are hereby notified that they shall make any necessary adjustments in their estimates as a result of this Addendum. It will be construed that each bidder's proposal is submitted with full knowledge of all modifications and supplemental data specified herein.

Except as described below, the original bid document remains unchanged. The bid documents are modified and/or clarified, as follows:

SECTION II A. – "The proposal shall have a page limiting of 20 pages including appendices, tabs and cover" **has been removed**.

APPENDIX E has been replaced by a Professional Services Agreement.

BIDDER MUST ACKNOWLEDGE THIS AMENDMENT BY SIGNING BELOW AND <u>ATTACHING THE SIGNED</u> ADDENDUM TO THE BID FORM:

Company Name Cannon

Signature Saat

Contact Person Larry Kraemer

Amendment Date: April 13, 2023

BID DOCUMENT NUMBER 11/12-2023-02

NOTICE INVITING PROPOSALS FOR DESIGN AND ENGINEERING SERVICES FOR THE WATER AND WASTEWATER PIPELINE REPLACEMENT PROJECT

A. This Addendum shall be considered part of the bid documents for the above-mentioned project as though it had been issued at the same time and shall be incorporated integrally therewith. Where provisions of the following supplementary data differ from those of the original bid documents, this Addendum shall govern and take precedence. BIDDERS MUST SIGN THE ADDEDNDUM AND SUBMIT IT WITH THEIR BIDS.

B. Bidders are hereby notified that they shall make any necessary adjustments in their estimates as a result of this Addendum. It will be construed that each bidder's proposal is submitted with full knowledge of all modifications and supplemental data specified herein.

Except as described below, the original bid document remains unchanged. The bid documents are modified and/or clarified, as follows:

Table 1: Project Specific Dates have changed to the following:

Description	Date
Release of RFP to Firms	2/16/2023
Deadline for Written Letter of Intent and Questions Regarding RFP	4/4/2023
Response to Written Questions Regarding RFP	4/7/2023
Proposal Due Date	4/25/2023
Proposal Review (and Possible Short List)	4/28/2023
Firm Interviews (if Applicable)	Week of 5/1/2023
Firm Recommendations	5/12/2023
Contract Approval and Approximate Start Date	TBD

BIDDER MUST ACKNOWLEDGE THIS AMENDMENT BY SIGNING BELOW AND ATTACHING THE SIGNED

ADDENDUM TO THE BID FORM:

Company Name <u>Cannon</u>

Signature

Contact Person Larry Kraemer

2A

Cannon 1050 Southwood Drive San Luis Obispo, CA 93401 805.544.7407

D-040

47

~	_
Ca	ě
μ	ees are based on
on i	arc
's'	0
Rei	based on Cannon's current Fee Schedule. Statt bil
Ē	ĕ
bu	õ
rsa	c C
JQ.	Cannon's current Fee Schec
e Expenses incurred in conne	Ъ
¥	Ę
Expenses incurrec	s
ารต	Ĕ
š	ē
inc	₹
Ë	ģ
ē	cr
Ť	ğ
õ	ğ
S	Ē
ne	O
읍	S.
S	∄
≦.	ē
Ŧ	
th thi	ig rat
S	ą
- T	ŝ
rojec	arc
압	lling rates are su
зш	Ë
Ϋ́ε	Ĕ
inc	2
μ	ö
de	anı
Ž.	nu
cio	<u>a</u>
fer	n
ıtal	ře
lan	asu
0	bject to annual increases with
l out-o	≦
쿳	∃
Ŧ	nt
ğ	ne
ket	ā
et	<u>B</u> u
tet expen	es
ē	g
ISe	≣
Š.	ne
no	2
Ē	n
<u> </u>	B
3	
ing t	Ţ
ing but	ee-
ing but no	Pee So
ing but not I	Pee Sche
ing but not lim	the Fee Schedu
ing but not limite	Pee Schedule
ing but not limited t	thin the ranges outlined in the Fee Schedule.
ing but not limited to:	Pree Schedule.
ing but not limited to: cc	Pee Schedule.
t limited to: cost	Pee Schedule.
ing but not limited to: costs for	Pree Schedule.
t limited to: cost	Pree Schedule.
t limited to: costs for po	Pree Schedule.
t limited to: costs for posta	Pree Schedule.
t limited to: costs for po	Fee Schedule.
t limited to: costs for postage, s	Fee Schedule.
t limited to: costs for postage, shi	Fee Schedule.
t limited to: costs for postage, s	Pee Schedule.
t limited to: costs for postage, shi	Fee Schedule.
t limited to: costs for postage, shippin	Fee Schedule.
t limited to: costs for postage, shipping,	Fee Schedule.
t limited to: costs for postage, shipping, overni	Fee Schedule.
t limited to: costs for postage, shipping, overni	Fee Schedule.
t limited to: costs for postage, shipping, overnight c	Fee Schedule.
t limited to: costs for postage, shipping, overni	Fee Schedule.
t limited to: costs for postage, shipping, overnight couri	Fee Schedule.
t limited to: costs for postage, shipping, overnight courier, I	Fee Schedule.
t limited to: costs for postage, shipping, overnight couri	Fee Schedule.
t limited to: costs for postage, shipping, overnight courier, I	Fee Schedule.
t limited to: costs for postage, shipping, overnight courier, repro	Fee Schedule.
t limited to: costs for postage, shipping, overnight courier, reprodu	Fee Schedule.
t limited to: costs for postage, shipping, overnight courier, reproduct	Fee Schedule.
t limited to: costs for postage, shipping, overnight courier, reproduction s	Fee Schedule.
t limited to: costs for postage, shipping, overnight courier, reproduction s	Fee Schedule.
t limited to: costs for postage, shipping, overnight courier, reproduction s	Fee Schedule.
t limited to: costs for postage, shipping, overnight courier, reproduction service	Fee Schedule.
t limited to: costs for postage, shipping, overnight courier, reproduction services, plc	Fee Schedule.
t limited to: costs for postage, shipping, overnight courier, reproduction services, pl	Fee Schedule.
t limited to: costs for postage, shipping, overnight courier, reproduction services, plc	Fee Schedule.
t limited to: costs for postage, shipping, overnight courier, reproduction services, plotting, pl	Fee Schedule.
t limited to: costs for postage, shipping, overnight courier, reproduction services, plottin	Fee Schedule.
t limited to: costs for postage, shipping, overnight courier, reproduction services, plotting, photoc	Fee Schedule.
t limited to: costs for postage, shipping, overnight courier, reproduction services, plotting, photoc	Fee Schedule.
t limited to: costs for postage, shipping, overnight courier, reproduction services, plotting, photoc	Fee Schedule.
t limited to: costs for postage, shipping, overnight courier, reproduction services, plotting, photocopi	Fee Schedule.
t limited to: costs for postage, shipping, overnight courier, reproduction services, plotting, photocopies, par	Fee Schedule.
t limited to: costs for postage, shipping, overnight courier, reproduction services, plotting, photocopies, parkin	Fee Schedule.
t limited to: costs for postage, shipping, overnight courier, reproduction services, plotting, photocopies, parking f	ree Schedule.
t limited to: costs for postage, shipping, overnight courier, reproduction services, plotting, photocopies, parkin	ree Schedule.
t limited to: costs for postage, shipping, overnight courier, reproduction services, plotting, photocopies, parking f	ree Schedule.
t limited to: costs for postage, shipping, overnight courier, reproduction services, plotting, photocopies, parking fee	ree Schedule.
t limited to: costs for postage, shipping, overnight courier, reproduction services, plotting, photocopies, parking fee	ree Schedule.
t limited to: costs for postage, shipping, overnight courier, reproduction services, plotting, photocopies, parking fees and	ree Schedule.
t limited to: costs for postage, shipping, overnight courier, reproduction services, plotting, photocopies, parking fees and tolls,	ree Schedule.
t limited to: costs for postage, shipping, overnight courier, reproduction services, plotting, photocopies, parking fees and	ree Schedule.

Cannon's Reimbursable Expenses incurred in connection with this Project may include incidental and out-of-pocket expenses including but not lim	Fees are based on Cannon's current Fee Schedule. Staff billing rates are subject to annual increases within the ranges outlined in the Fee Sched	
e incide	nnual ir	121
ental and	ncreases	\$30,73
out-of-	within i	4 286
pocket expensi	the ranges outl	121 \$30,734 286 \$66,924 289 \$64,158 291
es inclu	ined in	9 \$
Iding but	the Fee	64,158
not lim	Schedu	
ited to: co	lule.	\$57,909 453
osts for		453
r postage, shipping		\$65,232
nipping,		242
, overnigh		\$65,232 242 \$25,410 26 \$5,512 68 \$14,076 54 \$
t courier, re		26
r, reprod		\$5,512
uction		68
services, p		\$14,076
ices, plotting, j		54
photocop		\$17,820
ies, parking fees a		\$83,420
es and tolls, i		\$132,320

121 \$30,734 286 \$66,924 289 \$64,158 291 \$2 Fees are based on Cannon's current Fee Schedule. Staff billing rates are subject to annual increases within the ranges outlined in the Fee Schedule.		I.5 Prepare Record Drawings		1.2 Review Submittals/Shop Drawings	1.1 Respond to RFI's	PHASE I - Construction Phase and Project Close-Out Services		H.3 Bid Evaluation and Recommendation for Award		H - Bi		G.3 Final Plans, Specs, and Cost Estimates	95	G.1 65% Plans, Specs, and Cost Estimates	PHASE G – Final Plans and Specifications		F.2 [Design Geotechnical Investigation and Report	F.1 Constraints and Alignment Analysis	PHASE F - Geotechnical Investigation		E.5 Right-of-Way and/or Property Acquisition	E.4 Field Survey of Utilities at Pothole Locations	E.3 Legal Descriptions and Plats	E.2 Topographic Survey	E.1 Establish Ground Control for Aerial Mapping	PHASE E - Surveying			D 11 NHPA Section 106 Tribal Consultation		D.8 NWWCB 401 Certilication Accompation				D.4 Caltrans Encroachment Permit (if necessary)		D.2 CSWRQB, DDW: Permission to Operate	p.1 County of SLO, Land Use Application	PHASE D - Permitting		c.3 Cultural Resources Assessment	c.2 Biological and Botanical Assessment	c.1 CEQA Compliance	PHASE C - Environmental		B.6 Preliminary Design Report (PDR)	B.5 Hydraulic Analysis	B.4 Preliminary Alignment Analysis			B.1 Review Previous Studies and Reports	PHASE B – Preliminary Engineering Evaluation and Design			A.3 Monthly Progress Beporting	A: Kickott and Monthly Progress Meetings	PHASE A - Project Coordination, Ma	TASKS				
121 121 aff billing rates are subject to annual incr	Subtotal 17 \$	N		лс	n 5	roject Close-Out Services	Subtotal	LOG		-	Subtotal 28				ations	Subtotal			5	Subtotal						-		Subtotal								onstruction Activities) 1	1			Subtotal					Subtotal 24		2	4	4	2	4	Evaluation and Design	Subtotal	included) 15		24	Management, and Administration	Hrs	Hourly Rate \$2		Charge	Drinci
\$30,734 286 eases within the	4,318 32 \$	8		\$1,2/0 5			\$2,540 12		\$1,016 4		\$7,112 60	3 16	\$2,032 20	\$3,048 24													410 <u>-</u> 0								\$254 1	\$254 1	\$254 1								\$6,096 60	16		\$1,016 16	\$1,016 8	\$508 4	\$1,016 12		119	\$3,810 15	40	\$6,096 24 40	ŝ	Cost Hrs				
\$66,924 289 ranges outlined	7,488 42 \$	0	\$2,106 9	\$1,170 5	\$1,170 10			\$936 4	\$936 4	-	\$14,040 140	\$3,744 40	680	\$5,616 60												-		\$702 12							\$234 4										\$14,040 52				\$1,872		\$2,808 12			\$3,510 15	\$9.360	\$5,616 12		Cost Hrs		-	Engineer Principa	
\$64,158 291 in the Fee Sche	9,324 47	\$1,776 8	\$1,998 9	\$1,110 10	\$2,220 20		\$3,552 12		\$888 4		\$31,080 124		\$8,880 32	\$13,320 60													Ψ <u></u> ,007 12								\$888 4	\$888 4	\$888 4								\$11,544 84			\$3,552 16		\$1,776	\$2,664 12		\$5,994 12	\$3,330		\$2,664 12	200	Cost Hrs		Civil	Principal Engineer Enginee	
\$57,909 453 dule.	\$ 9,353 45	\$1,592	\$1,791	т ОРА, L\$	\$3,980		\$2,388	عەن, ا ھ	\$796	-	\$24,676 260	\$6,368	\$6,368 80	\$11,940 120												-	ψ2,000 21	42 388 24							\$796 8										\$16,716 112	\$7,960 40	\$3,184	\$3,184 24	40	8	\$2,388		\$2,388 12			\$2,388 12		Cost Hrs		_	9r	riata
\$65,232 242	\$ 6,480 28	-	ŵi co	е 700 л	10		10	12 0	α		\$37,440 92			\$17,280 40					-								ψυ,του	43 A56 04								\$1,152 8									\$16,128 36	\$5,760		\$3,456 4	\$5,760	\$1,152 8	8		\$1,728 52		20	12 82/,1\$		Cost Hrs			Design Engineer(s)	
\$25,410 26	\$ 2,940		Ű.	Флол Л	\$1,050		\$1,050	\$210	¢820	-	000,6\$	\$3,360	\$2,100	\$4,200						20			12	4	4	-	\$£,020								\$840	\$840	\$840								\$3,780	\$1,680		\$420		\$840	\$840		\$5,460 6			\$1,260 4		Cost Hrs	\$105		Assistant II	-
\$ \$5,512 68										-										\$4,240 68		4	\$2,544	\$848 24	\$848 8																												\$1,272		477+¢	\$848	2		\$212		Survey	-
\$14,076 54										-										\$14,076 54		\$828 8		\$4,968 38	\$1,656 8																																-	Cost Hrs	\$207	Surveying		_
\$17,820										-										\$17,820		\$2,640		\$12,540	\$2,640																																	Cost			Crew (PW) E	_
\$83,420										-						\$82,100	\$71,500.00	\$10,600.00																								(0)											\$1,320			\$1,320		Cost	-	-	Engineering Pe	
\$132,320 \$										-																	ψΕυ, ΤΟΟ	\$06 400	40,000 83 300	\$3,300	\$3,300	\$3,300	\$3,300	\$3,300				\$3,300		\$103,280	\$21,720.00	\$33,000.00	\$48,560.00								_		\$2,640			\$2,640	2	Cost Cost		SWCA CC Aerial	Permitting Aerial Topo	-ISI
\$7,900 \$10,500										-										\$7,900 \$10,0	\$10,000			\$7,900																													3\$			4	•	st Cost			Topo Property	
	\$5		44				\$		6	-													6																						Ş					6			\$500 \$1,	40		4500		Cost			Reimbursables	
\$3,900 1830	\$500 211	74	\$500 27				\$500 60			-			200							\$900 142			\$900 44				10	78							Ī	26									368		30						\$1,250 267					Hrs	:			
\$585,815	\$40,403	\$12,348	\$6,395	\$6,065	\$9,690		\$12,838	\$3,050 \$3.050	\$4,136		\$124,008	\$33,024	\$35,580	\$55,404		\$82,100	\$71,500	\$10,600		\$54,936	\$10,000	\$3,468	\$10,068	\$26,256	\$5,144		\$00,00	608 85 3	\$3,300	\$3,300	\$3,300	\$3,300	\$3,300	\$3,300	\$4,164	\$4,164	\$4,164	\$3,300		\$103,280	\$21,720	\$33,000	\$48,560		\$69,054	\$23,202	\$6,404	\$15,372	\$8,648	\$5,712	\$9,716		\$60,304	\$11,400	\$11,460	\$25,560		Cost			Total	

 (\bigcirc)

Project Fee Proposal

Cannon

eals, travel, mileage